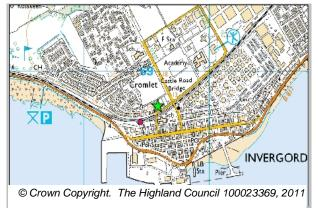
Reference 22 Invergordon Ward 7 Cromarty Firth

Planning Application Number Granted Remaining Capactity Area (HA) 06/00815/OUTRC 12 12

0.1882733





APPLICATION PROPOSAL

Demolition of Building & Erection of Flatted Development (Outline)

BUILT

Total Built 2008 2009 2010

0 0 0

DEVELOPMENT STATUS

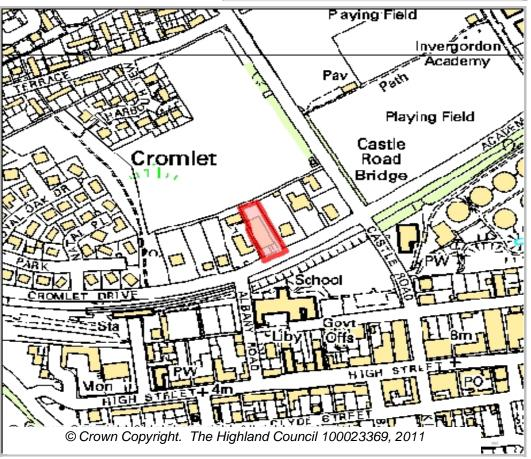
☐ Not Developed

☐ Under Construction / Partly Developed

Complete

SITE TYPE

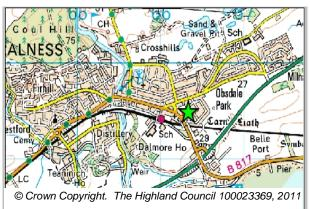
Brownfield



Reference 124 Alness Ward 7 Cromarty Firth

Planning Application Number Granted Remaining Capacity Area (HA)
06/00085/FULRC 14 0 0.2983666





APPLICATION PROPOSAL

Erection of Three Semi-Detached House Blocks (Six Units) & Two Flat Blocks (Eigh Units) (Detail)

BUILT

2008 2009 2010 Total Built

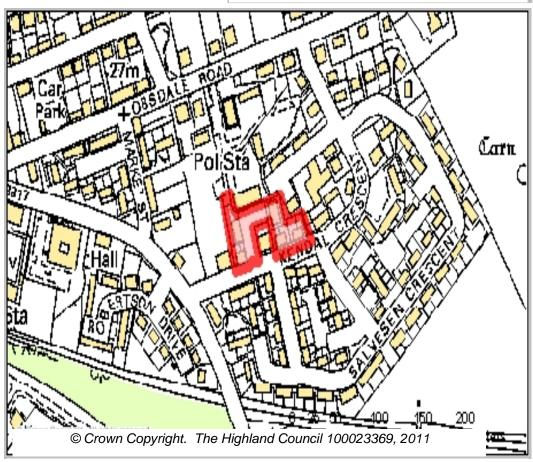
0 14 0 14

DEVELOPMENT STATUS

- ☐ Not Developed
- ✓ Under Construction / Partly Developed
- ✓ Complete

SITE TYPE

Brownfield

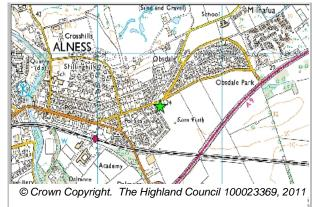


Reference 218

Ward 7 Cromarty Firth

Planning Application Number Granted Remaining Capacity Area (HA)
08/00248/FULRC 14 10 0.3386205





APPLICATION PROPOSAL

Demolition of petrol station and erection of five houses (including four affordable) ar nine flats (Detail)

BUILT

2008 2009 2010 Total Built

0 0 4 0

DEVELOPMENT STATUS

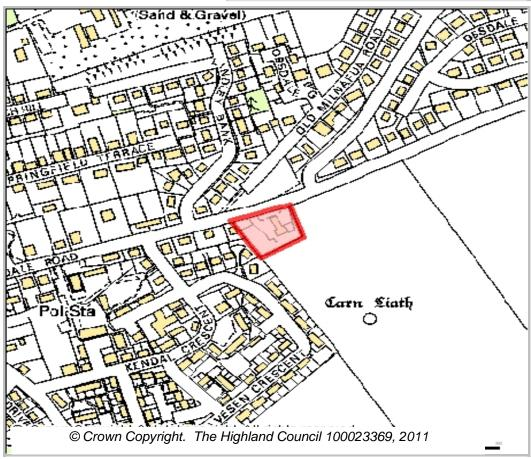
☐ Not Developed

✓ Under Construction / Partly Developed

☐ Complete

SITE TYPE

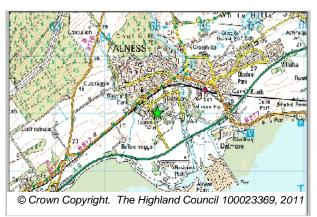
Brownfield



Reference	299	Alness	Ward 7	Cromarty Firth

Planning Application Number Granted Remaining Capacity Area (HA)
06/00490/FULRC 35 8 2.7058880





APPLICATION PROPOSAL

Erection of Twenty Nine Houses & Formation of Six Serviced House Plots (Detail)

BUILT

2008 2009 2010 Total Built

15 19 5 29

DEVELOPMENT STATUS

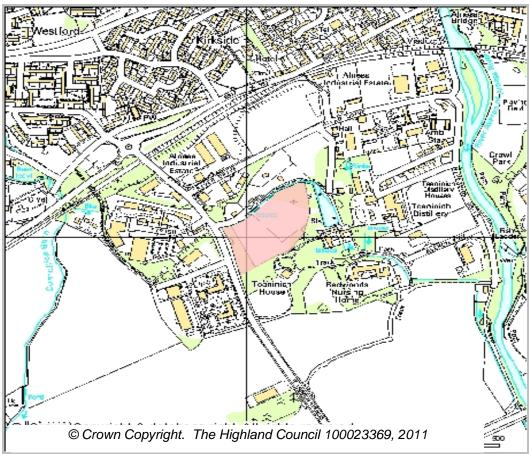
☐ Not Developed

✓ Under Construction / Partly Developed

Complete

SITE TYPE

Greenfield



Reference 5279

Ward 7 Cromarty Firth

Planning Application Number Granted Remaining Capacity Area (HA)
10/02768/FUL 24 24 0.3319643





APPLICATION PROPOSAL

Proposed development of 22 flats and 2 houses

BUILT

2008 2009 2010 Total Built

0 0 0

DEVELOPMENT STATUS

☐ Not Developed

☐ Under Construction / Partly Developed

☐ Complete

SITE TYPE

Greenfield

