PROPOSED ITEM LIST:-

1

1 – TEMPORARY CONSTRUCTION ENTRANCE TRACK (FIRE ESCAPE) ② – SUBSTATION INTERNAL ROADS CONSTRUCTED WITH TARMAC AND EDGED WITH PC KERBING. ROADS WILL HAVE CROSSFALL AND DRAINED INTO PLATFORM. (3) – SUBSTATION ENTRANCE ROAD.

2

3

- 4 NOT USED
- 5 2.4m HIGH GALVANISED METAL PALISADE FENCE AROUND PERIMETER OF SITE.
- 6 2.4m HIGH GALVANISED GATES AT EITHER ENTRANCE TO SUBSTATION.
- ⑦ GIS BUILDING. 34m x 52m x 11.5m HIGH LIGHTWEIGHT STEEL PORTAL BUILDING WITH METAL WALL AND ROOF CLADDING. ALL CLADDING AND DOORS etc. TO BE RAL.6003 - OLIVE GREEN. (8) – STEEL LATTICE SUPPORT GANTRY
- (9) HIGH LEVEL ALUMINUM POST INSULATOR
- 10 SUBSTATION CAR/VAN PARKING (6 No. SPACES)
- (1) UNDERGROUND 132KV POWER CABLES
- 1 TEMP CONSTRUCTION (CDM) COMPOUND AND CAR PARK 1 – NOT USED

1

2

3


4

5

6

7

- 4 TRANSFORMER 1 & 2 ON CONCRETE BUNDED FOUNDATION. (15) – CONCRETE TRANSFORMER SKIDWAY



4

5

6

7

8

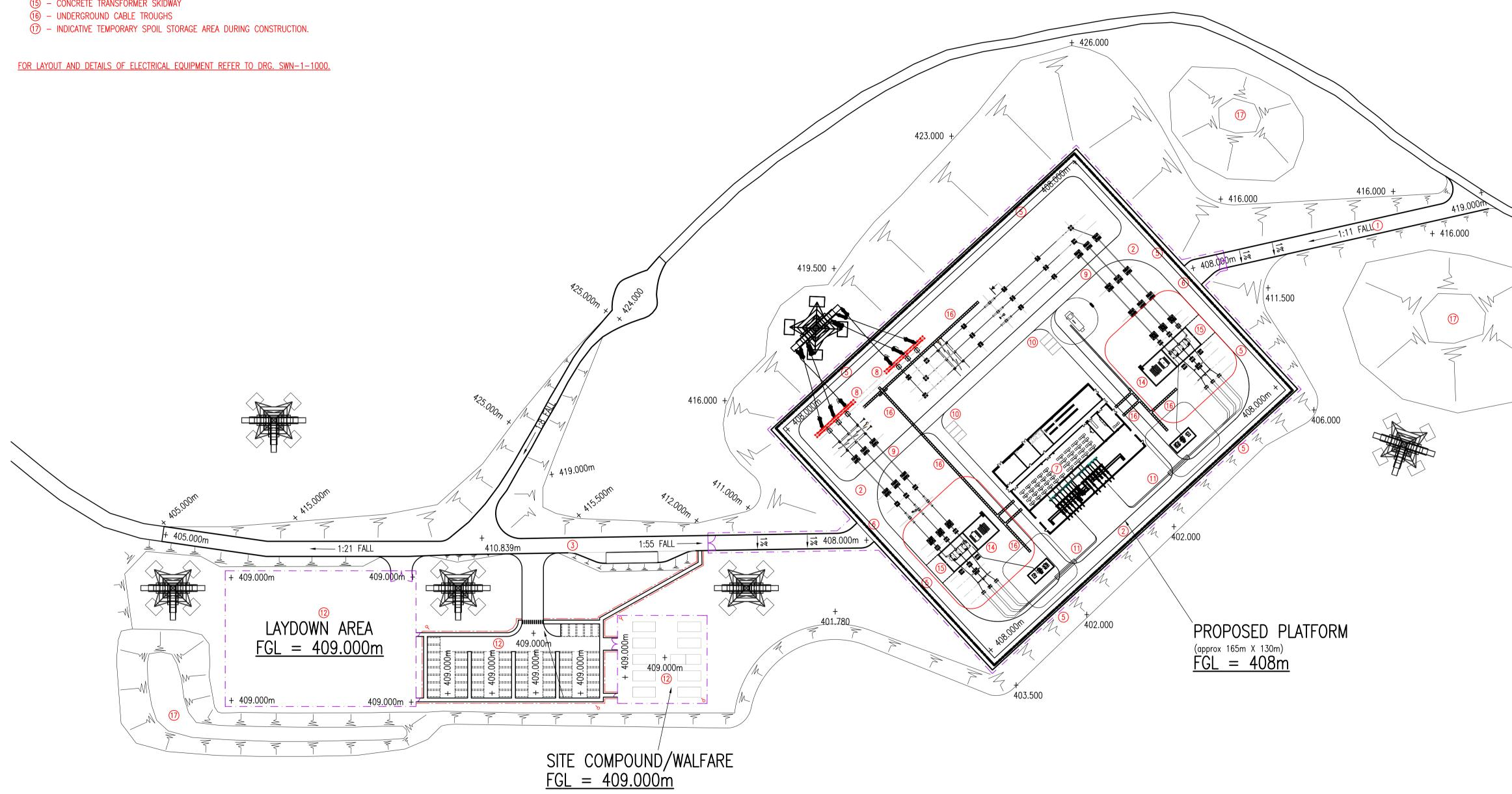
8

9

10

11

9



14		A
	 DO NOT SCALE FROM THIS DRAWING. USE ONLY SPECIFIED DIMENSIONS. ALL DIMENSIONS ARE IN MILLIMETRES UNLESS NOTED OTHERWISE. ALL LEVELS ARE IN METRES TO ORDNANCE DATUM UNLESS NOTED OTHERWISE. 	
	AMEY REFERENCE DRAWINGS SWN-1-1000 ELECTRICAL LAYOUT	
	SWN-1-1001 ELECTRICAL ELEVATIONS SWN-1-1600 RED LINE BOUNDARY LAYOUT SWN-1-1601 PEAT PROBE LAYOUT	B
	SWN-1-1602 PROPOSED SITE LOCATION PLAN SWN-1-1603 CDM LAYOUT SWN-1-1610 CIVILS LAYOUT	
	SWN-1-1611DRAINAGE LAYOUTSWN-1-1612SITE SECTIONS - SHEET 1	С
	SWN-1-1615SECTION THROUGH ACCESS - SHEET 1SWN-1-1616SECTION THROUGH ACCESS - SHEET 2SWN-1-1617PROPOSED GIS BUILDING G.A.	
	INDICATIVE FOR PLANNING PURPOSES ONLY	D
		E
	SCALE AT 1:1000	
	0m 25m 50m INTERNAL DESIGN CHECK BOX	
		F
	<u>SHE HAZARD BOX</u> IN ADDITION TO THE HAZARDS / RISKS NORMALLY ASSOCIATED WITH THE TYPES OF WORKS DETAILED ON THIS DRAWING, NOTE THE FOLLOWING SPECIFIC HAZARDS WHICH REQUIRE SPECIAL CONSIDERATIONS.	
	MAINTENANCE / CLEANING / OPERATION N/A	G
	CONSTRUCTION UNIDENTIFIED SERVICES MAY BE PRESENT ON SITE THEREFORE ANY BREAKING OF THE GROUND SHALL BE UNDERTAKEN IN ACCORDANCE WITH THE POLICY AND PROCEDURES WITH THE RECOMMENDATION FROM HSG(47) AVOIDING DANGER FROM UNDERGROUND SERVICES.	
	DECOMMISSIONING / DEMOLITION N/A	Н
	02UPDATE TO SUIT SSE DESIGN22/02/16DCJBHP01UPDATED TO SUIT SSE COMMENTS19/02/16JBJBHPREVDESCRIPTIONDATEDRAWNCHKDAPPDDRAWING STATUS:DELANINUMDELANINUMCHKDAPPD	
	PLANNING DATE: SCALE: SIZE: CAD A1	
	DRAWN BY: DWB CHECKED BY: JB JC	J
	Unit 2A-2E International House. Stanley Boulevard Hamilton International Technology Park, High Blantyre, G72 0BN.	K
	Telephone.01698 404690 Fax.01698 404691 E-mail: communications@amey.co.uk Website: www.amey.co.uk Drawing to BS 8888 unless otherwise stated	
	DRAWING TITLE:	
	PROPOSED SUBSTATION SITE PLAN CLIENT NAME: SSE	L
	PROJECT NAME:	
	LT19 TOMATIN 275/132 KV SUBSTATION SITE NAME: LT19 TOMATIN SUBSTATION	
	DRAWING NUMBER: SWN-1-1618 SWN-1-1618 REVISION: 02	М
14	15 16	

15 16 SWN-1-1618 REV 02 - PROPOSED SUBSTATION SITE PLAN.DWG

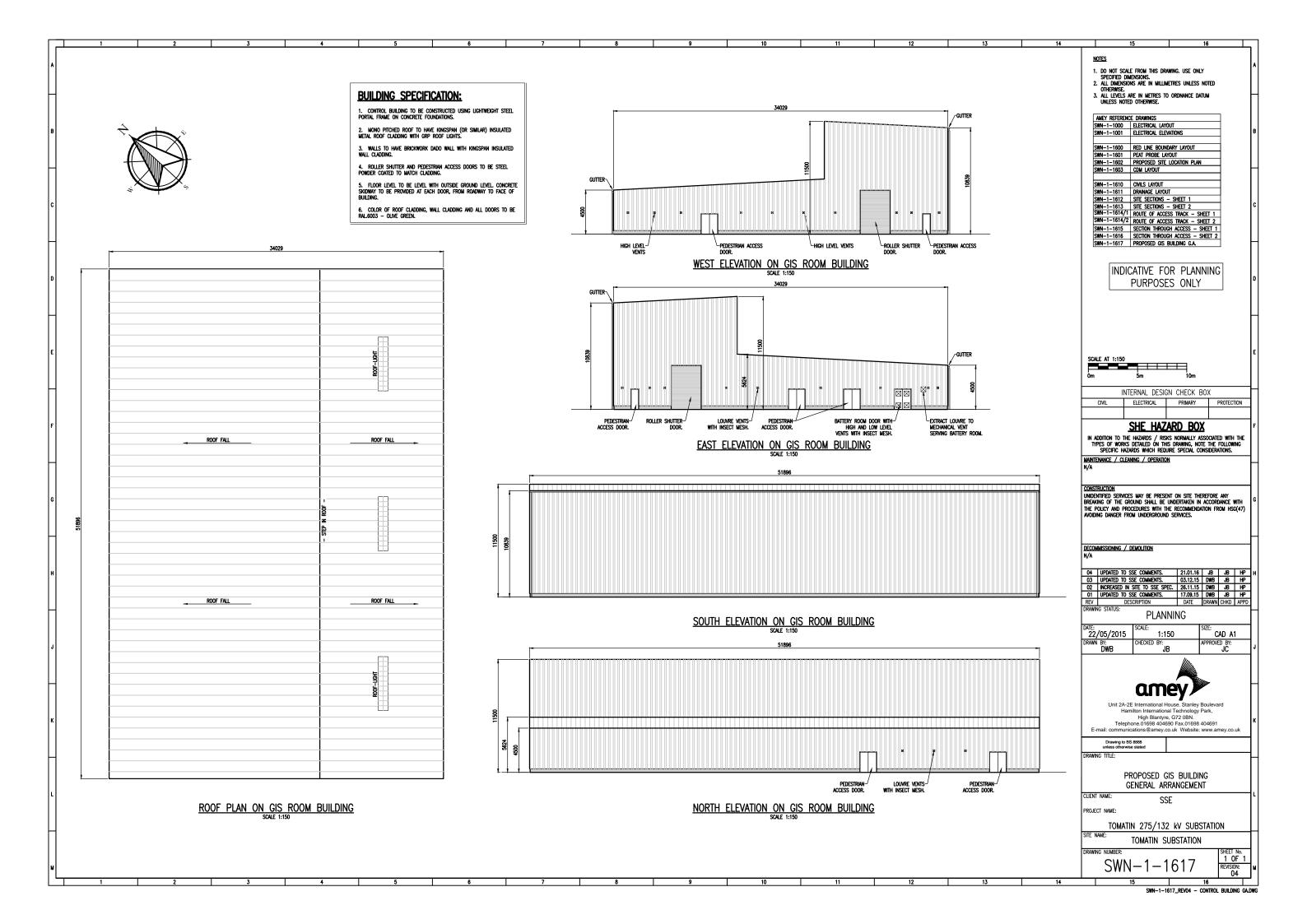
12

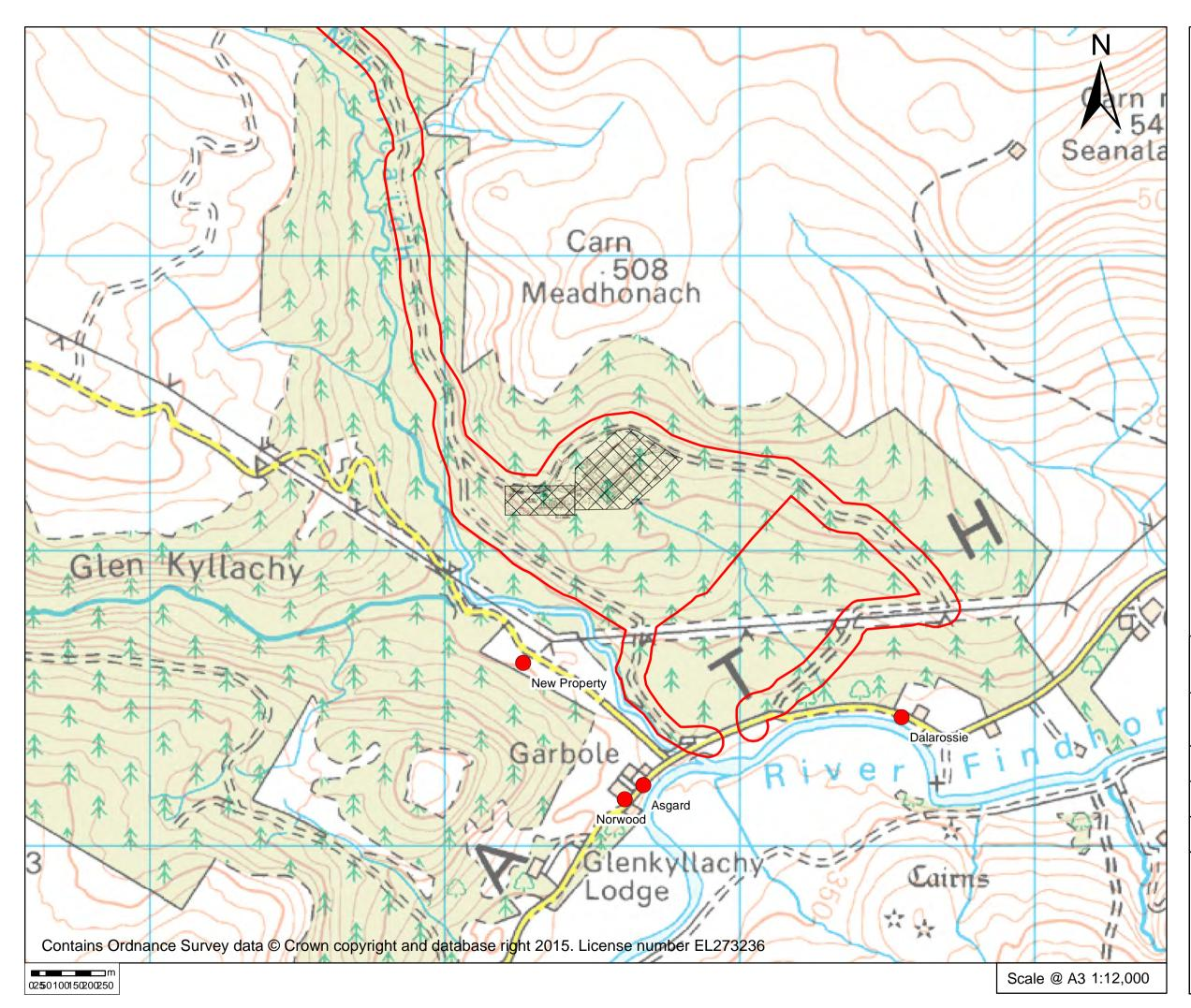
11

10

13

12





Legend



Planning Boundary

Proposed Tomatin substation development boundary (see plan SWN-1-1618 for details) $\left|\right|$



Noise Sensitive Receptors

Figure 9.1: Noise Sensitive Receptor Locations

Tomatin Substation Environmental Appraisal

Client: SHE Transmission Plc

Date	Drawn by
January 2016	DD
Project No.	lssue
UK12-18358	1





825500

825250 |



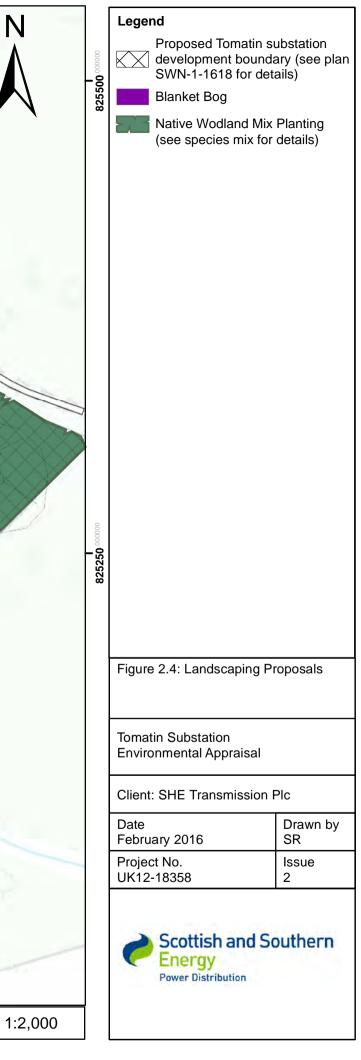
Ν

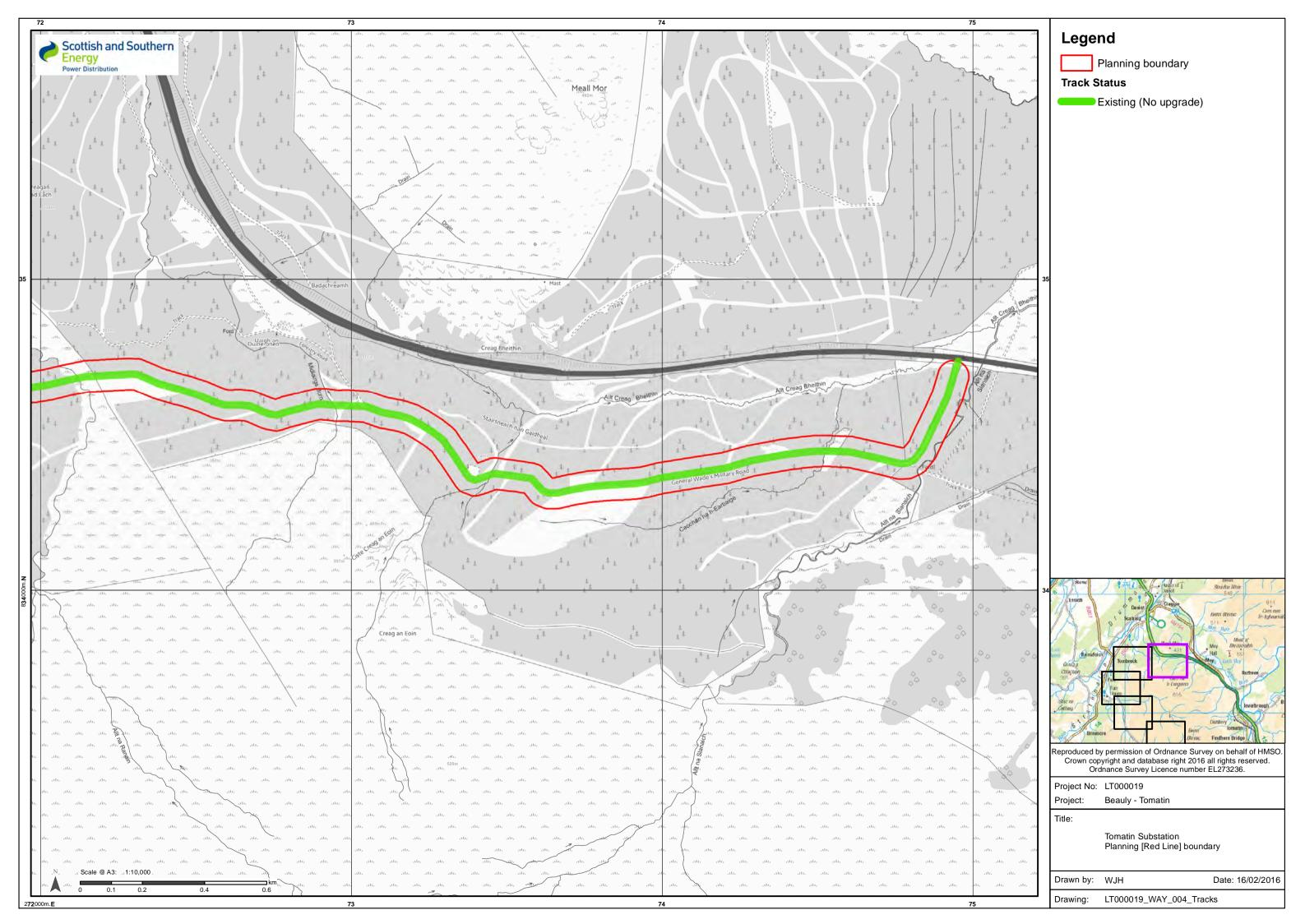
Native Woodland Mix % species Pit size form height sundries root

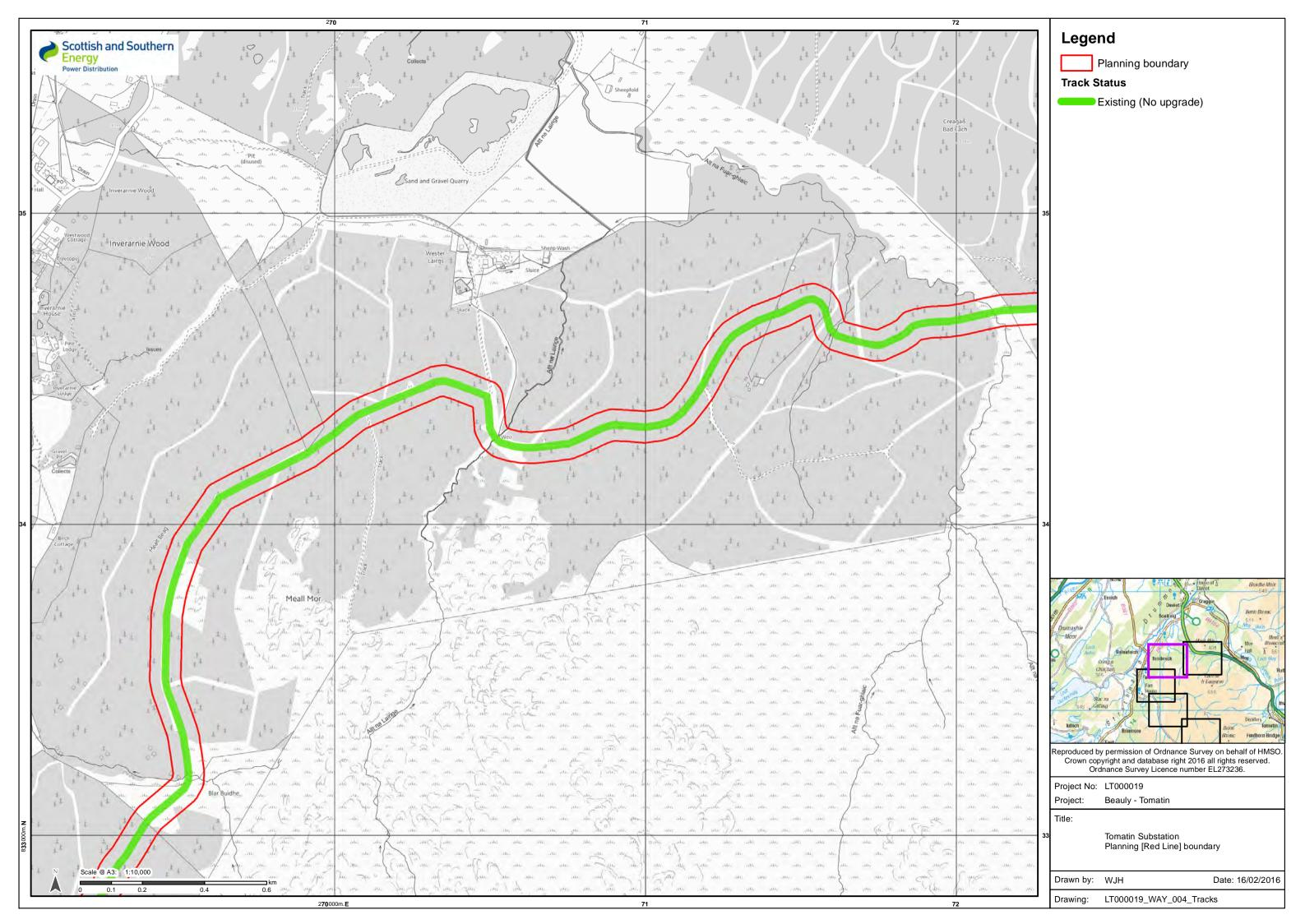
275500^{.0}

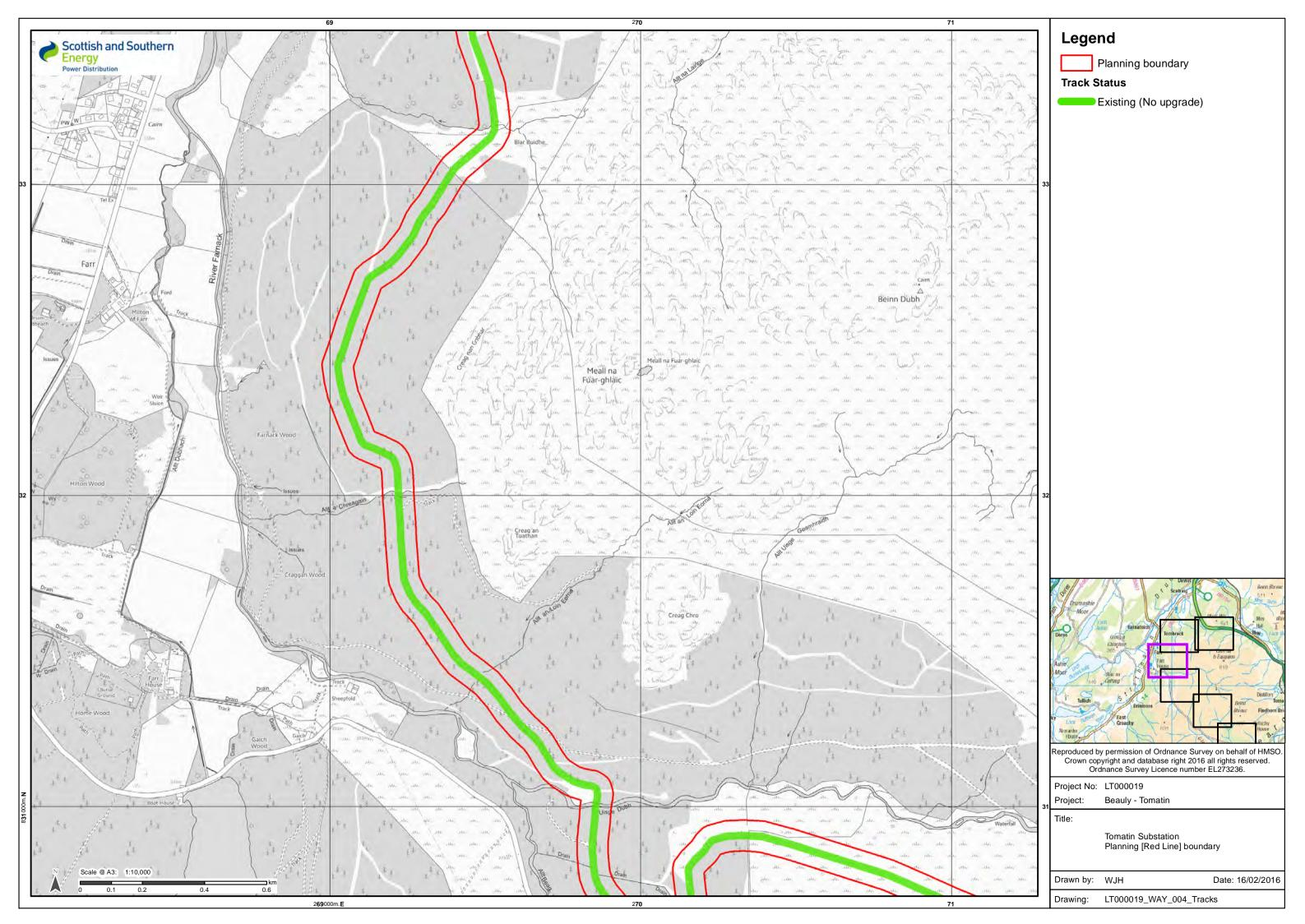
275750^{,000000}

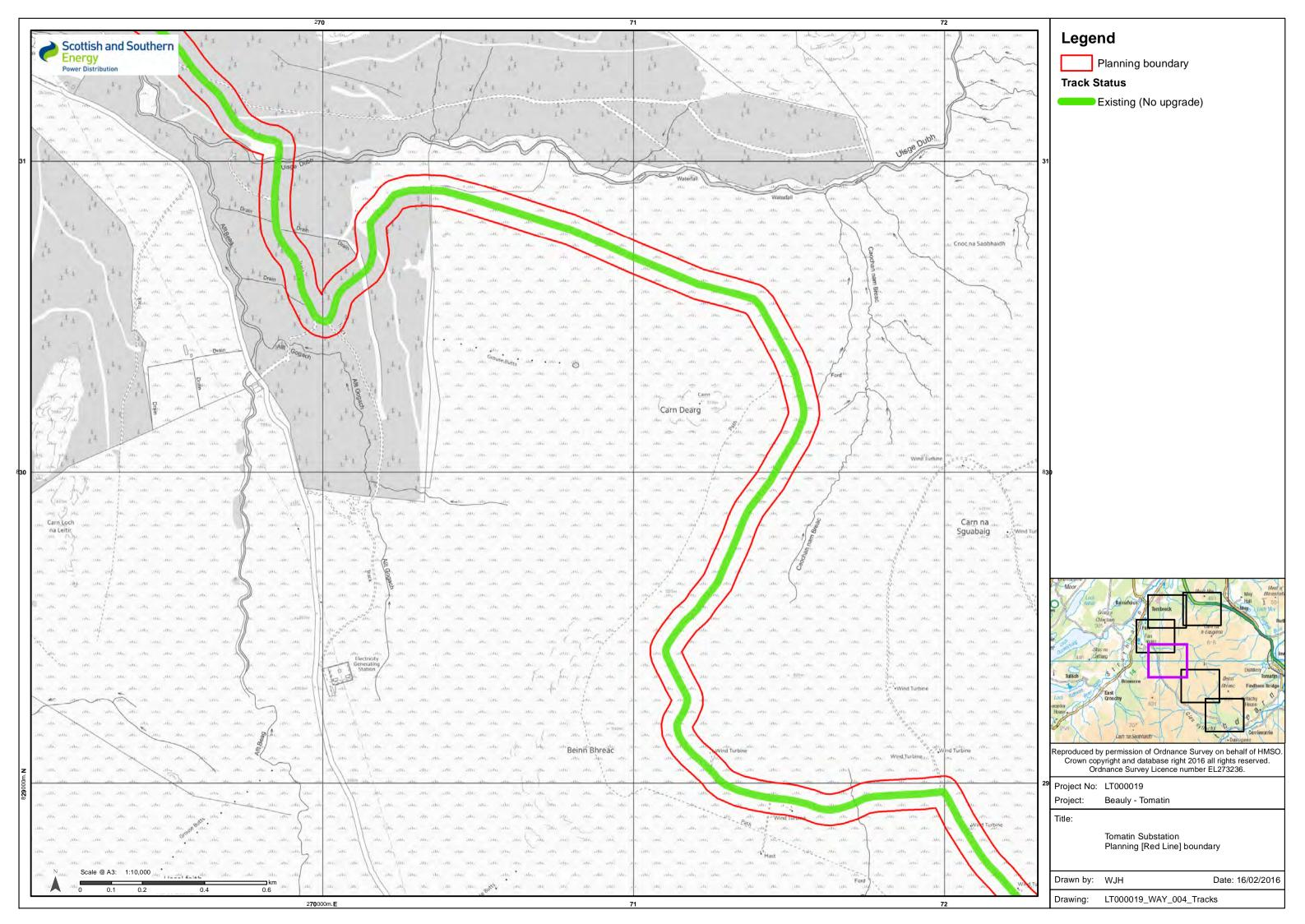
00	 TEMPORARY CONSTRUCTION ENTRANCE TRACK (FIRE ESCAPE) SUBSTATION INTERNAL ROADS CONSTRUCTED WITH TARIAAC AND EDGED WITH PC KERBING, ROADS WILL HAVE CROSSFALL AND DRAINED WITO PLATFORM. SUBSTATION ENTRANCE ROAD, 	W E E	species form Acer campestre Trans Alnus glutinosa Betula pendula Crataegus monogyna Crataegus monogyna	height root plant 450-600mm Bare root 450-600mm 300-450mm	Pit size sundries 225x225x225mm All plants to be bushy and well with 3 or more breaks in the low of the plant (except Pinus). At 1 of each species to be in the up	ver third east 50%
3078	 NOT USED 2.4m High Galvanised metal palisade fence around permater of stre. 2.4m High Galvanised gates at either entrance to pertation. 		Pinus sylvestris 2l pot Prunus padus Trans Prunus spinosa *	450-600mm Container grow	the size range specified. Woodland Area to be protected proof fencing.	by rabbit
	SUBSTATION. (7) - GIS BUILDING, 34m x 52m x 11.5m HIGH LICHTWEIGHT STEEL PORTAL BUILDING WITH METAL WALL AND ROOF CLADDING, ALL CLADDING AND DOORS etc. TO BE RAL6003 - OLIVE GREEN.	S 5 10 5	Salix caprea* Sorbus aucuparia	450-600mm 450-600mm	* Cut back to 300mm immediat to planting.	ely prior
	 Steel lattice support gaviry High level aluminum post insulator substation car/van parking (6 ng. spaces) 	5	Viburnum opulus*	450-600mm	Plant at 1m centres	
	UNDERGROUND 132KV POWER CABLES UD - TEMP CONSTRUCTION (CDM) COMPOUND AND CAR PARK UD - NOT USED TEMPETERINE A A A ON CONCEPTER DUNCTION					
	 ③ - TRANSFORMER 1 & 2 ON CONCERTE BUNDED FOUNDATION. ⑤ - CONCRETE TRANSFORMER SIGURAY ⑥ - UNDERGROUND CABLE TROUGHS ⑦ - INDICATIVE TEMPORARY SPOIL STORAGE AREA DURING CONSTRUCTION. 					
	For layout and details of electrical equipment refer to drg. Swn-1-1000.				+ 426/000	
	C			423.000	•////	
						+ 416,000 +
						111 FMLO + 118,000
			A	419.500		tom la dat
			and and a stand	Ja //		(411.500 (0)
		4				
0000		13 man	416.000 +			A set to the set of th
		the fit of				405.000
C7Ω	//	1 419	000			
	the second statement		s +1530 "IZQUM x			
	1+ 405.000m	1:21 FALL + 410.839m	1455 FALL	34 408.000m +		
				±1 _401,780_		
	LAYDOWN FGL = 409	AREA		201.00	102.000 PR	OPOSED PLATFORM x 165m x 130m) L = 408m
	M + + + + + + + + + + + + + + + + + + +	409.000m +			403.500	
		SITE FGL	COMPOUND/WALFARE			
	*					
	A					
	Sellin Alli					
	12.					
	S Stre					
	Contains Ordnance Survey data	© Crown copyright and	database right 2015		EL273236	D
	0 25 50 100	150 200	m 250	275500 000000		Scale @ A3 1:2
-						











72	7	73 74
Scottish and Southern we Power Distribution	$ \frac{\partial h_{1}}{\partial t} = \frac{\partial h_{1}$	
Wind Turbine (1), (1), (1), (1), (1), (1), (1), (1),	and and the star and	$\frac{\partial u}{\partial t} = \frac{\partial u}{\partial t} = $
29 All all and all all all all all all all all all al	$\left\{ \begin{array}{cccccccccccccccccccccccccccccccccccc$	$ \begin{array}{ c c c c c c c c c c c c c c c c c c c$
ato ato stro da stro ato ato stro da stro ato ato to to ato ato ato ato ato to ato ato ato ato ato ato ato ato ato	الله من	$\frac{1}{2} \left(\begin{array}{cccccccccccccccccccccccccccccccccccc$
alle alle alle alle alle alle Whet Turbing die alle alle alle alle alle alle alle al	The she due on allo due she she she allo allo allo allo allo allo due she allo allo allo allo allo allo allo allo	
$\frac{1}{2} = \frac{1}{2} $	Aller de en alle alle alle alle alle alle alle	$\frac{\partial \mathcal{L}}{\partial t} = \frac{\partial \mathcal{L}}{\partial t} = \partial $
$a_{10} = a_{10} = a$	$\frac{1}{2} \frac{1}{2} \frac{1}$	
$ \begin{array}{cccccccccccccccccccccccccccccccccccc$		$ \begin{array}{cccccccccccccccccccccccccccccccccccc$
$\frac{\mu_{11}}{2} \frac{\mu_{12}}{\mu_{11}} \frac{\mu_{12}}{\mu_{12}} \frac{\mu_{12}}{\mu_{12$	$ \begin{array}{cccccccccccccccccccccccccccccccccccc$	$\frac{1}{2} \left(\begin{array}{cccccccccccccccccccccccccccccccccccc$
100, 200, 00, 00, 00, 00, 00, 00, 1 10, 00, 00, 00, 00, 00, 00, 00, 10, 00, 00, 00, 00, 00, 00, 1 10, 00, 00, 00, 00, 00, 00, 10, 00, 00, 00, 00, 00, 00, 00,	الله عليك ملك الله، الله، علي علي علي الله. علي الله، علي الله، الله عليك الله أله الله الله علي الله الله علي الله ع الله علي عليه علي عليه عليه عليه عليه علي	$ \begin{array}{cccccccccccccccccccccccccccccccccccc$
الله (10 ماله الله، (10 ماله الله، (10 ماله) الله (10 ماله (10 ماله (10 ماله) (10 ماله (10 ماله (10 ماله)) (10 ماله (10 ماله (10 ماله (10 ماله (10 ماله))	$\begin{array}{cccccccccccccccccccccccccccccccccccc$	$ \begin{array}{cccccccccccccccccccccccccccccccccccc$
a allo allo allo allo allo allo allo al	$\left(\begin{array}{cccccccccccccccccccccccccccccccccccc$	$ \begin{array}{cccccccccccccccccccccccccccccccccccc$
$a = aHc = aHc} = aHc}$	Alls Alls <t< th=""><th>$\begin{array}{cccccccccccccccccccccccccccccccccccc$</th></t<>	$ \begin{array}{cccccccccccccccccccccccccccccccccccc$
$ \begin{array}{cccccccccccccccccccccccccccccccccccc$	allo alto alto alto alto alto alto alto	$\frac{1}{100}$ $\frac{1}$
52100001/ 306 306 306 306 306 306 306 306 306 306	$\begin{array}{cccccccccccccccccccccccccccccccccccc$	$\partial (x_1 - x_1 x_2 - x_1 x_3 - x_1$
$\int_{-\infty}^{\infty} \frac{\partial h}{\partial t} = \partial$	$ \begin{array}{rrrrrrrrrrrrrrrrrrrrrrrrrrrrrrrrrrrr$	$\frac{1}{10} \frac{1}{10} \frac{1}{10} $
, , , , , , , , , , , , , , , , , , , ,	$ \begin{array}{cccccccccccccccccccccccccccccccccccc$	all
N Scale @ A3: 1:10,000 0 0.1 0.2 272000m.E	0.4 0.6 and all all all all all all all all all al	$\frac{1}{10} outr alle outr outr outr outr outr outr outr outr$

