ROSS & CROMARTY EAST LOCAL PLAN

(As Continuing in Force, July 2015)

PLANA IONADAIL ROS IS CHROMBAIDH AN EAR InsetMaps




ADOPTED PLAN ▼ **FEBRUARY 2007**

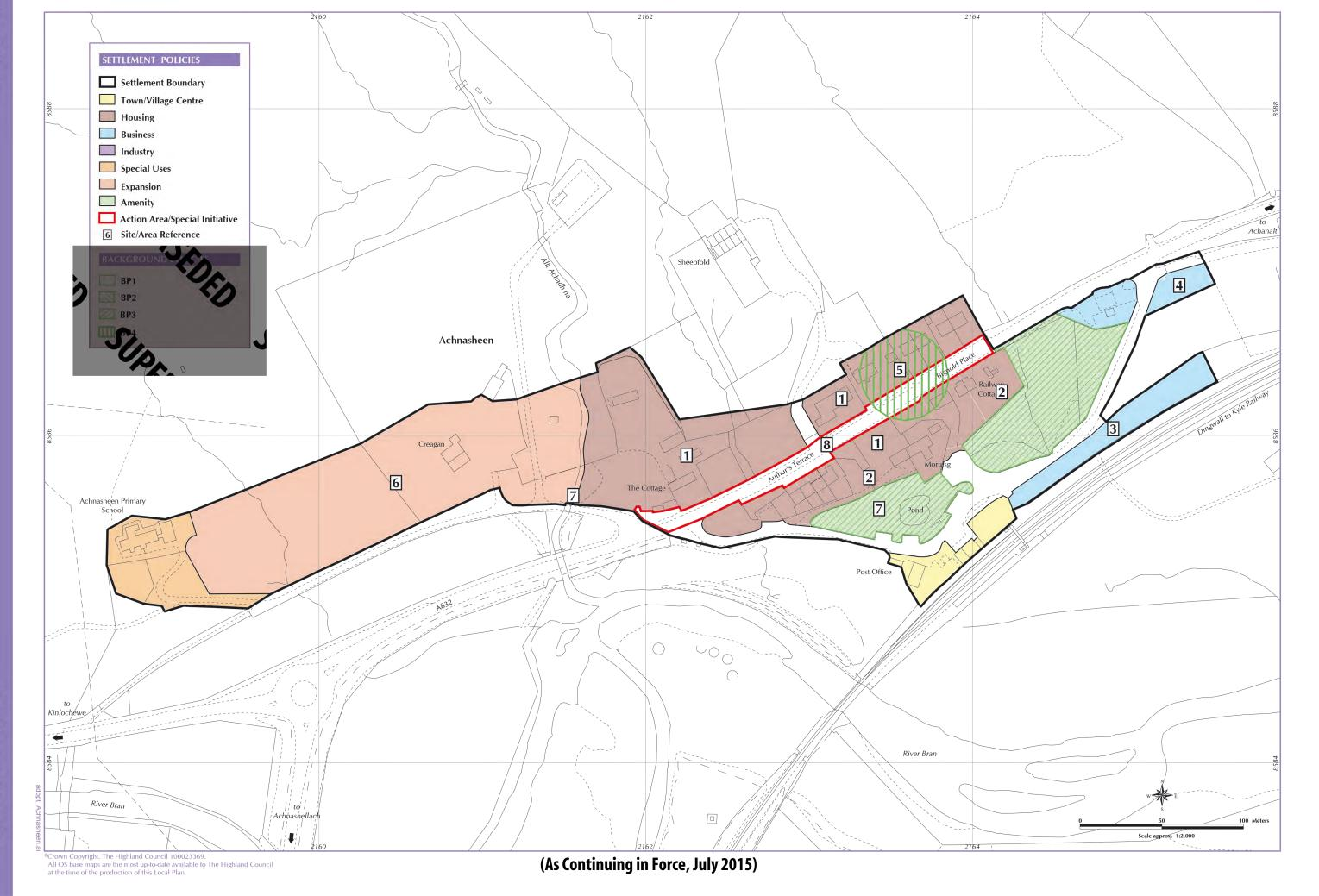
Provisions of Local Plan map(s) as continuing in force, July 2015


The provisions of the Proposals Map (including any inset contained in or accompanying it and the policies and proposals shown on such inset) and related notations, referencing and explanatory text, only to the extent to which those provisions show, illustrate or explain any provision of the local plan which is continued in force by the Parliamentary Order*, but also only to the extent detailed in the Retention Schedule - at the front of this verion of the Local Plan - as still continuing in force from July 2015 (following adoption of the Inner Moray Firth Local Development Plan).

*(The Town and Country Planning (Continuation in force of Local Plans (Highland) (Scotland) Order 2012)









ROSS & CROMARTY EAST LOCAL PLAN

