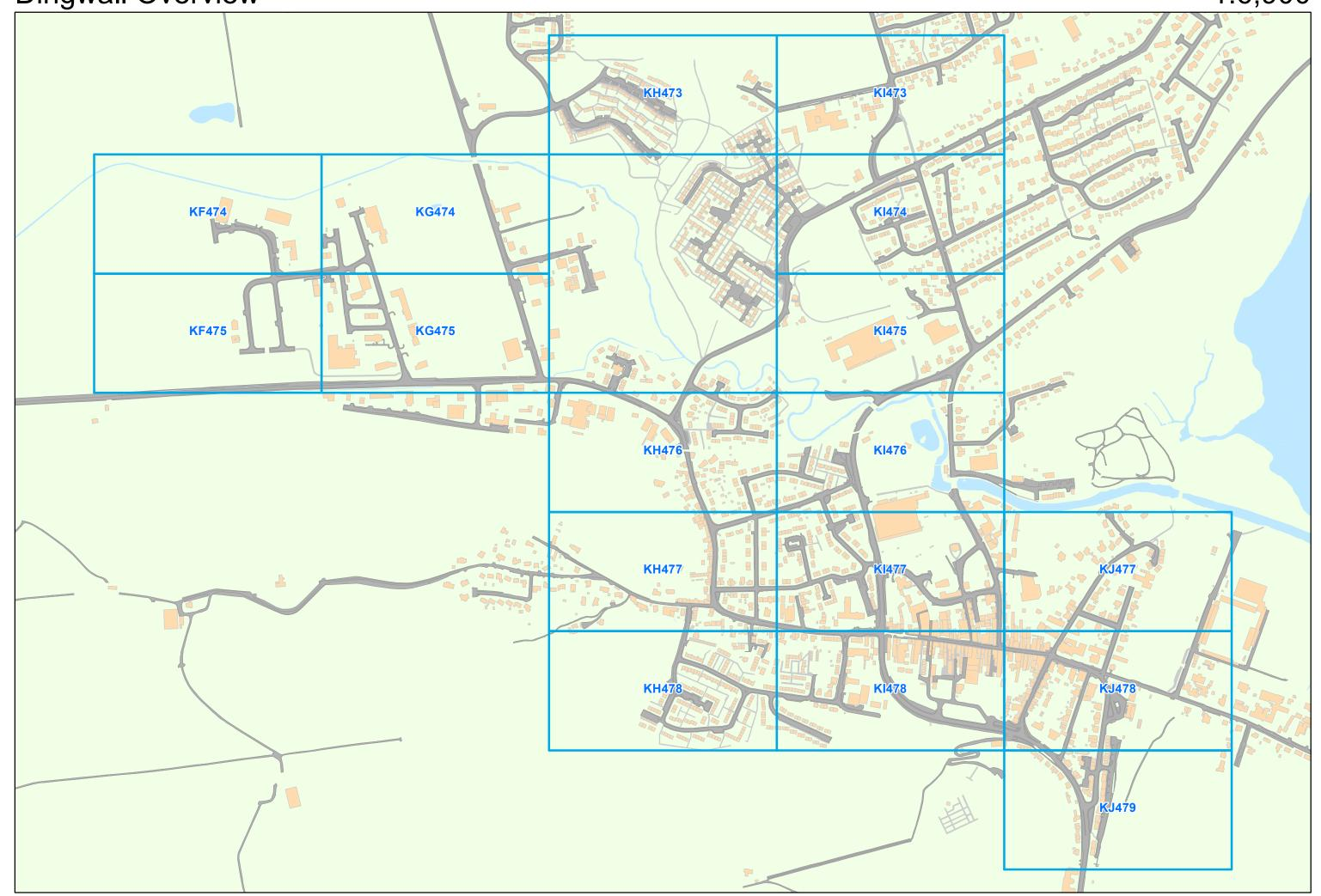
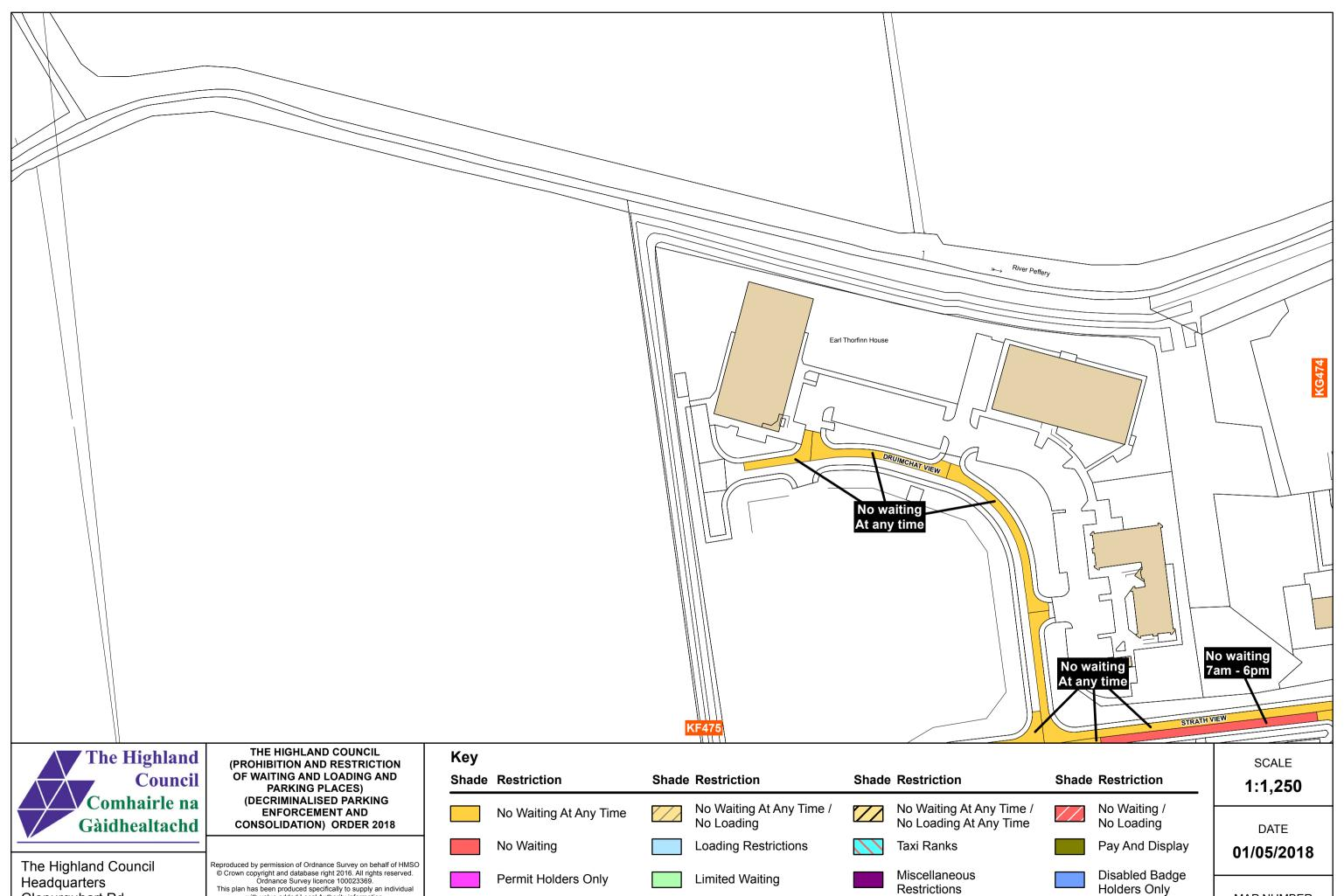
Dingwall Overview 1:6,900





No Stopping At Any time On Verge Or Footway

No Stopping On

Main Carriageway

Zonal Restrictions

Zones)

(Excluding Pedestrian

MAP NUMBER

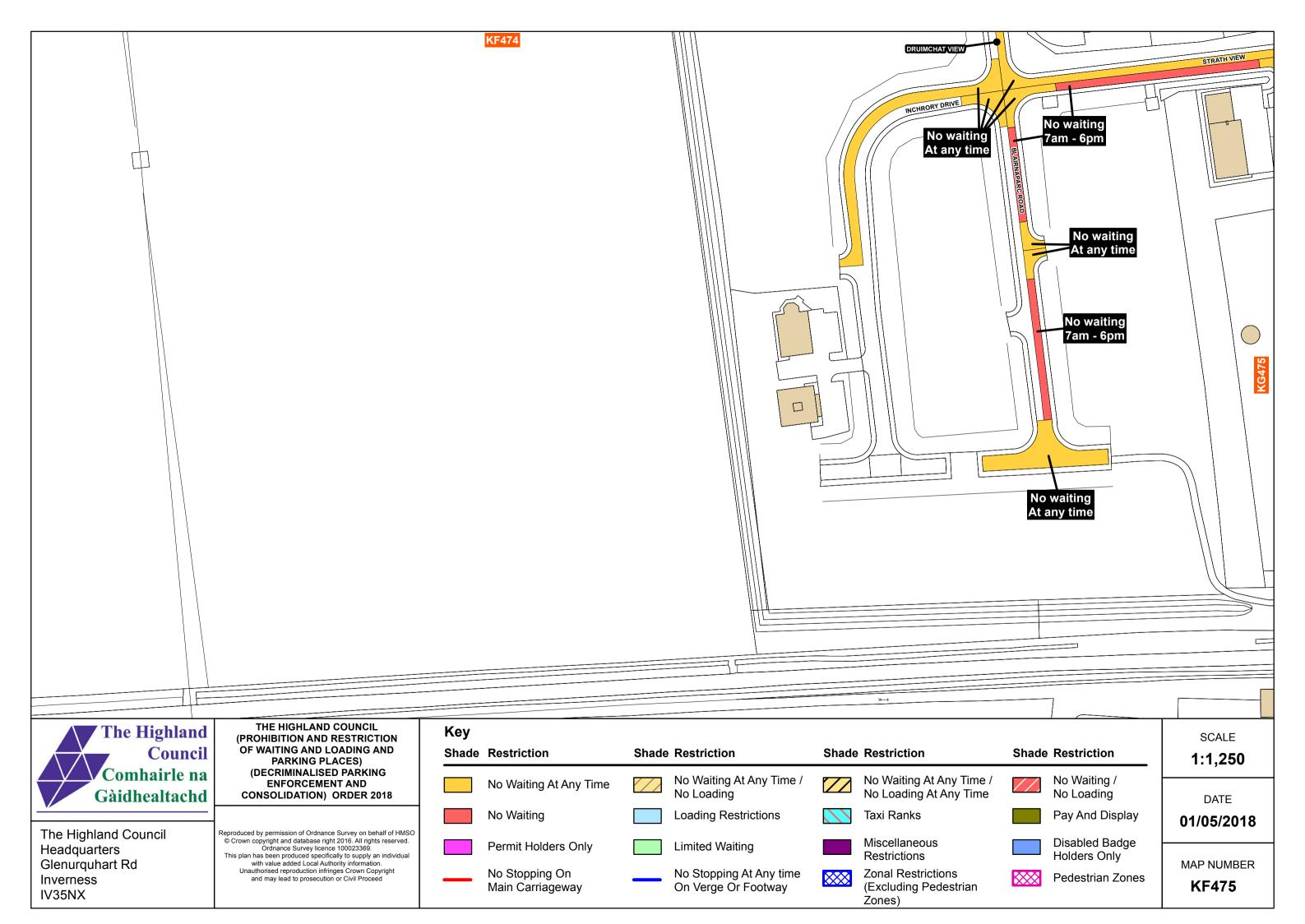
KF474

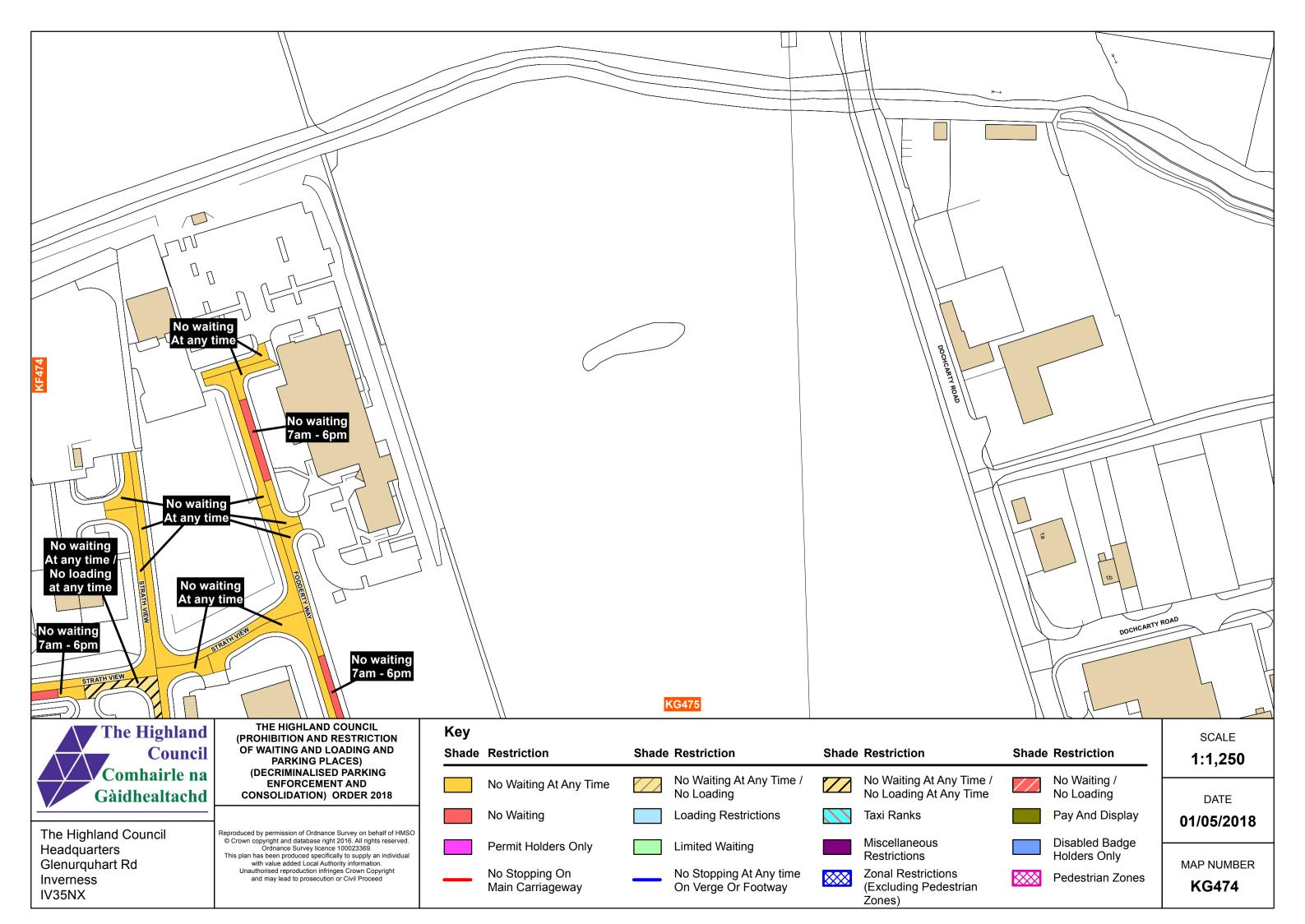
Pedestrian Zones

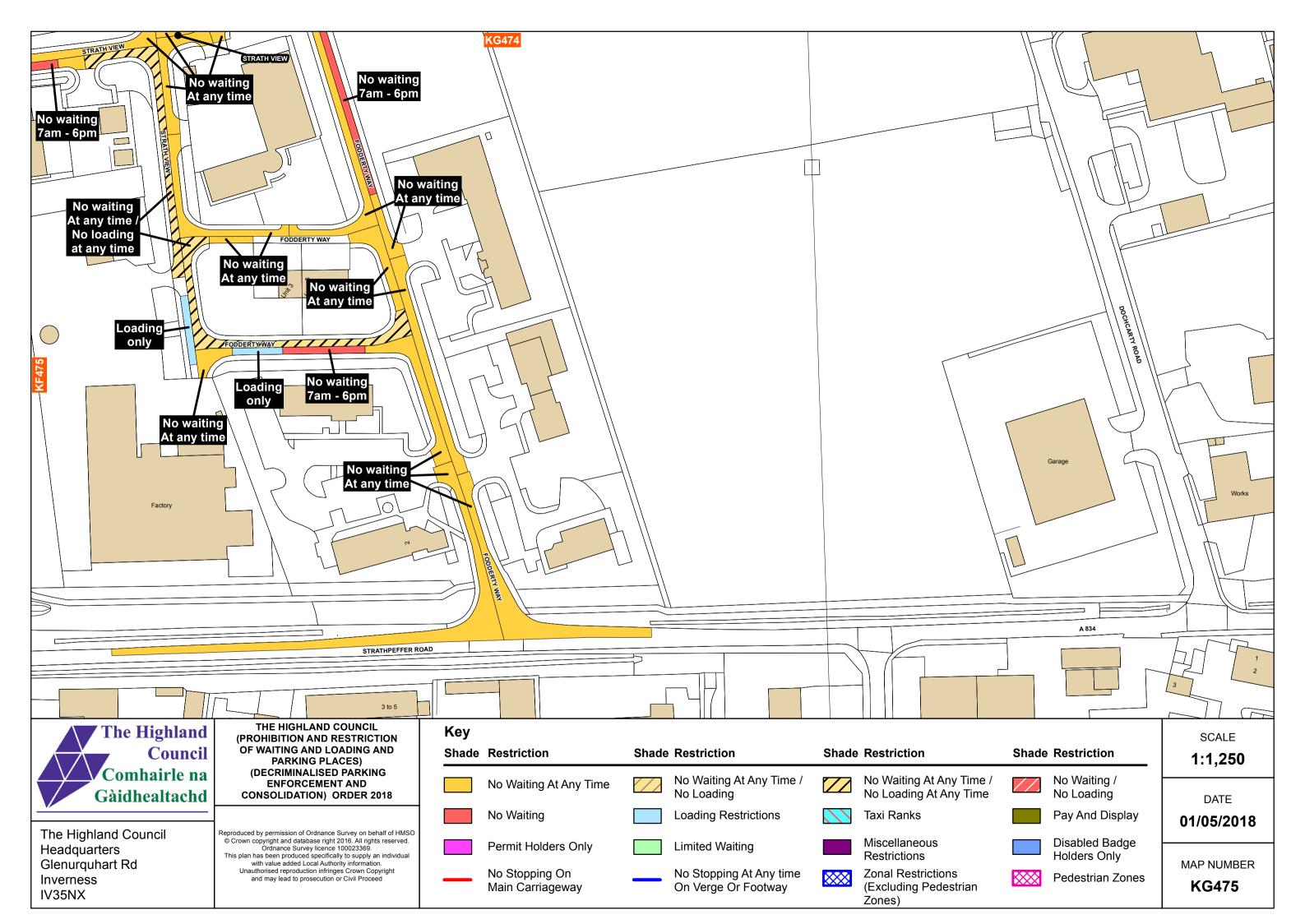
Glenurquhart Rd Inverness IV35NX

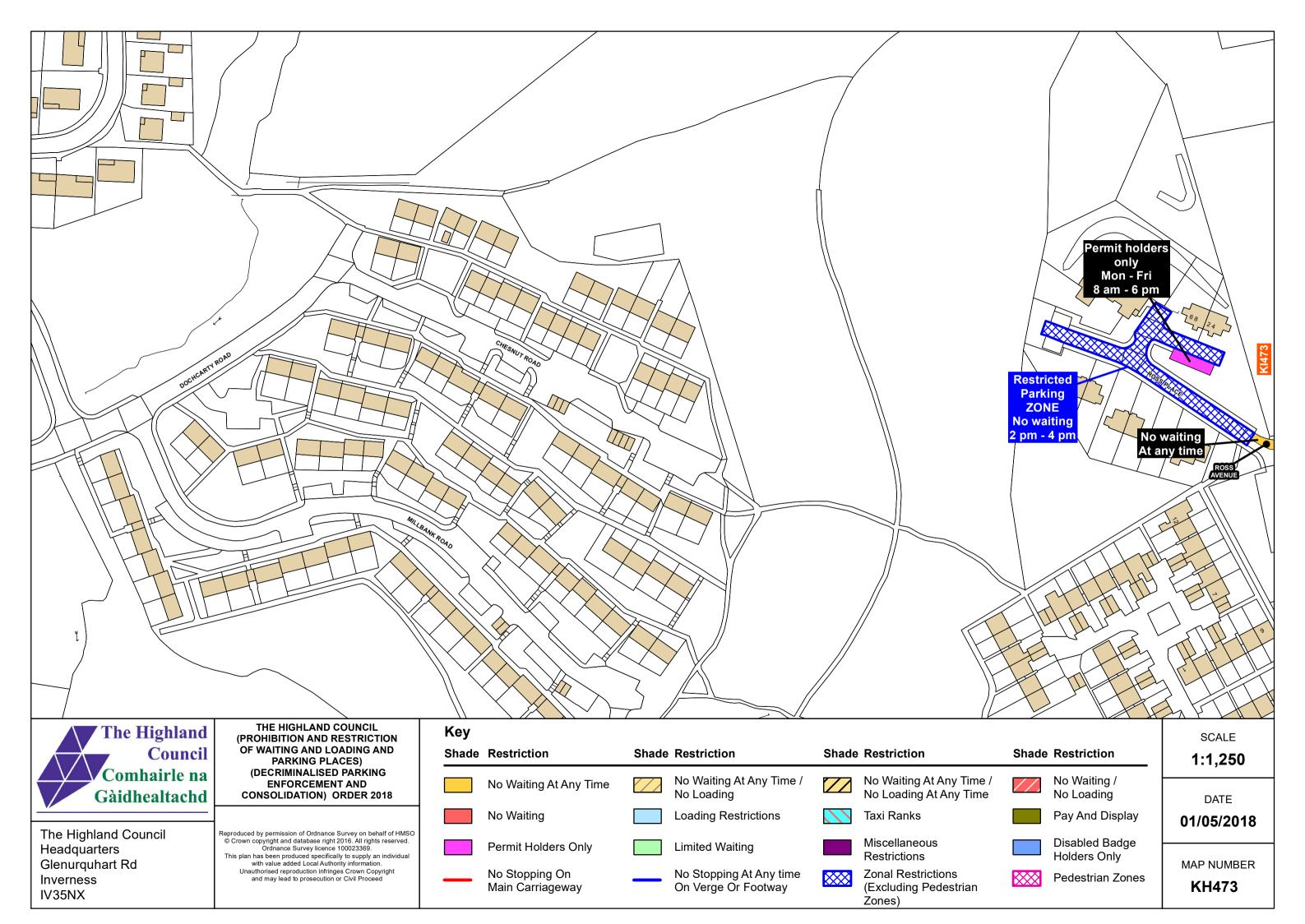
This plan has been produced specifically to supply an individual with value added Local Authority information.

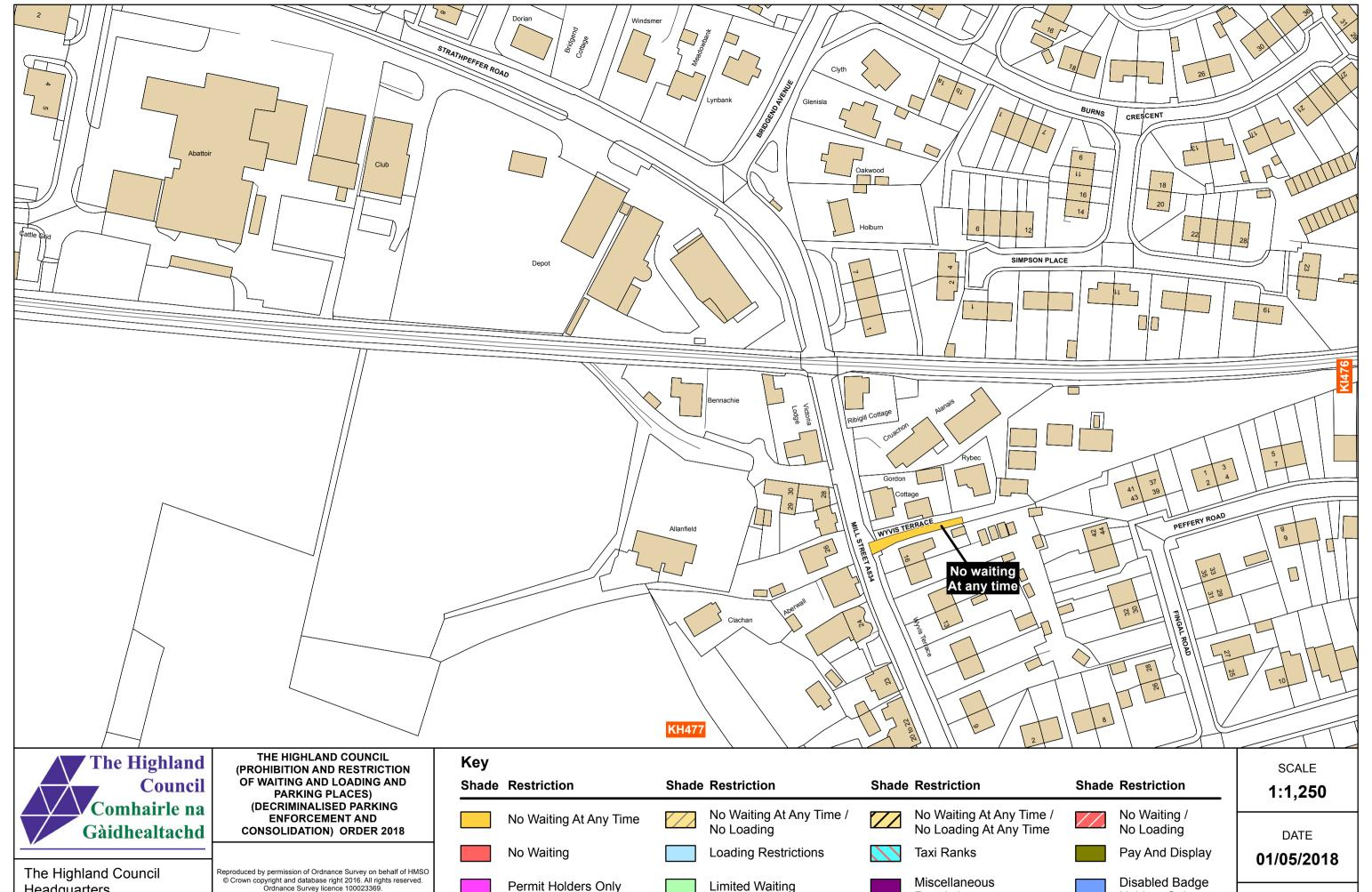
Unauthorised reproduction infringes Crown Copyright and may lead to prosecution or Civil Proceed











No Stopping On

Main Carriageway

Headquarters Glenurquhart Rd Inverness IV35NX

Reproduced by permission of Ordnance Survey on behalf of HMSO
© Crown copyright and database right 2016. All rights reserved.
Ordnance Survey licence 100023369.
This plan has been produced specifically to supply an individual with value added Local Authority information. Unauthorised reproduction infringes Crown Copyright and may lead to prosecution or Civil Proceed

No Stopping At Any time

On Verge Or Footway

Restrictions **Zonal Restrictions** (Excluding Pedestrian

Zones)

Holders Only

Pedestrian Zones

MAP NUMBER

KH476

