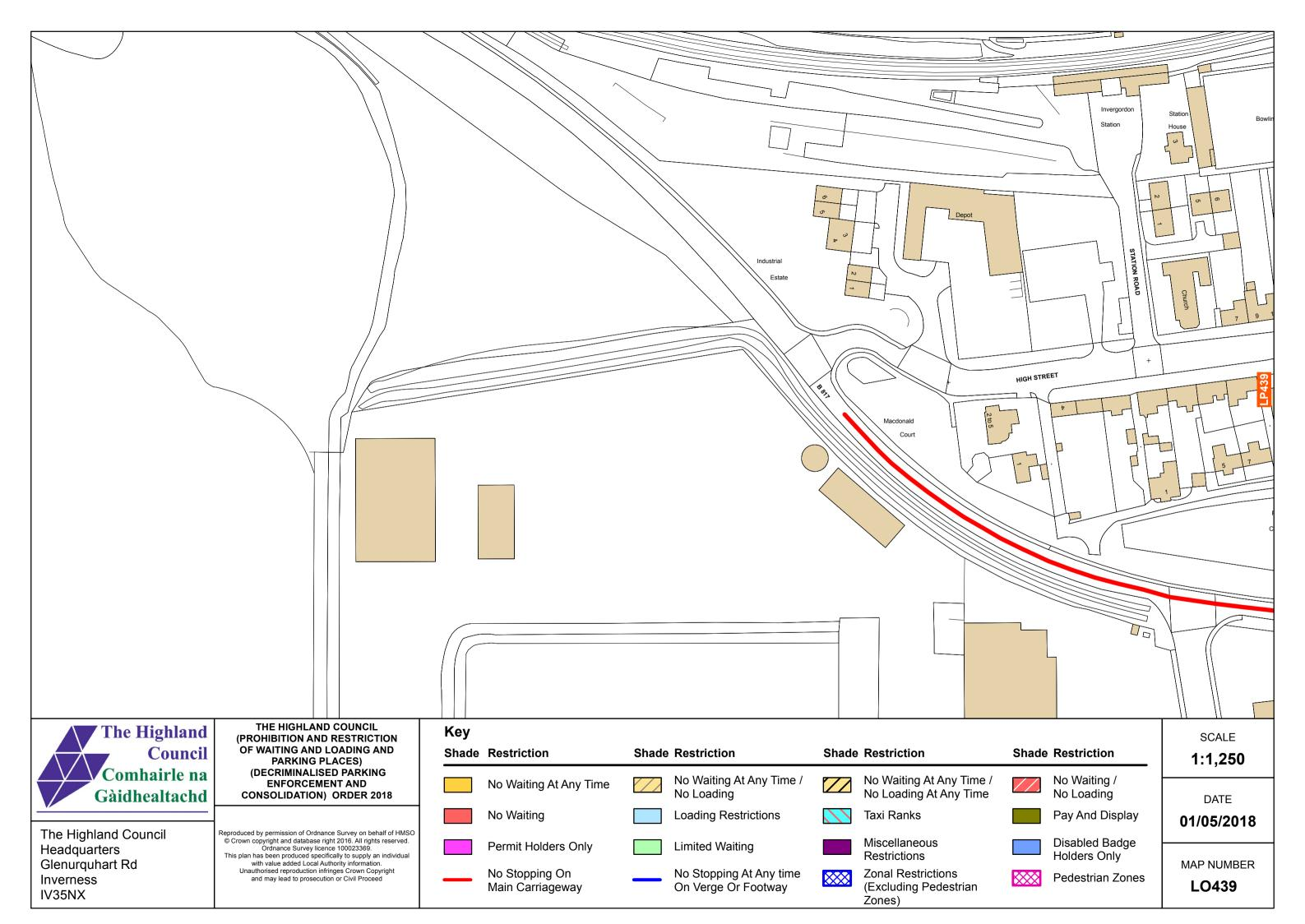
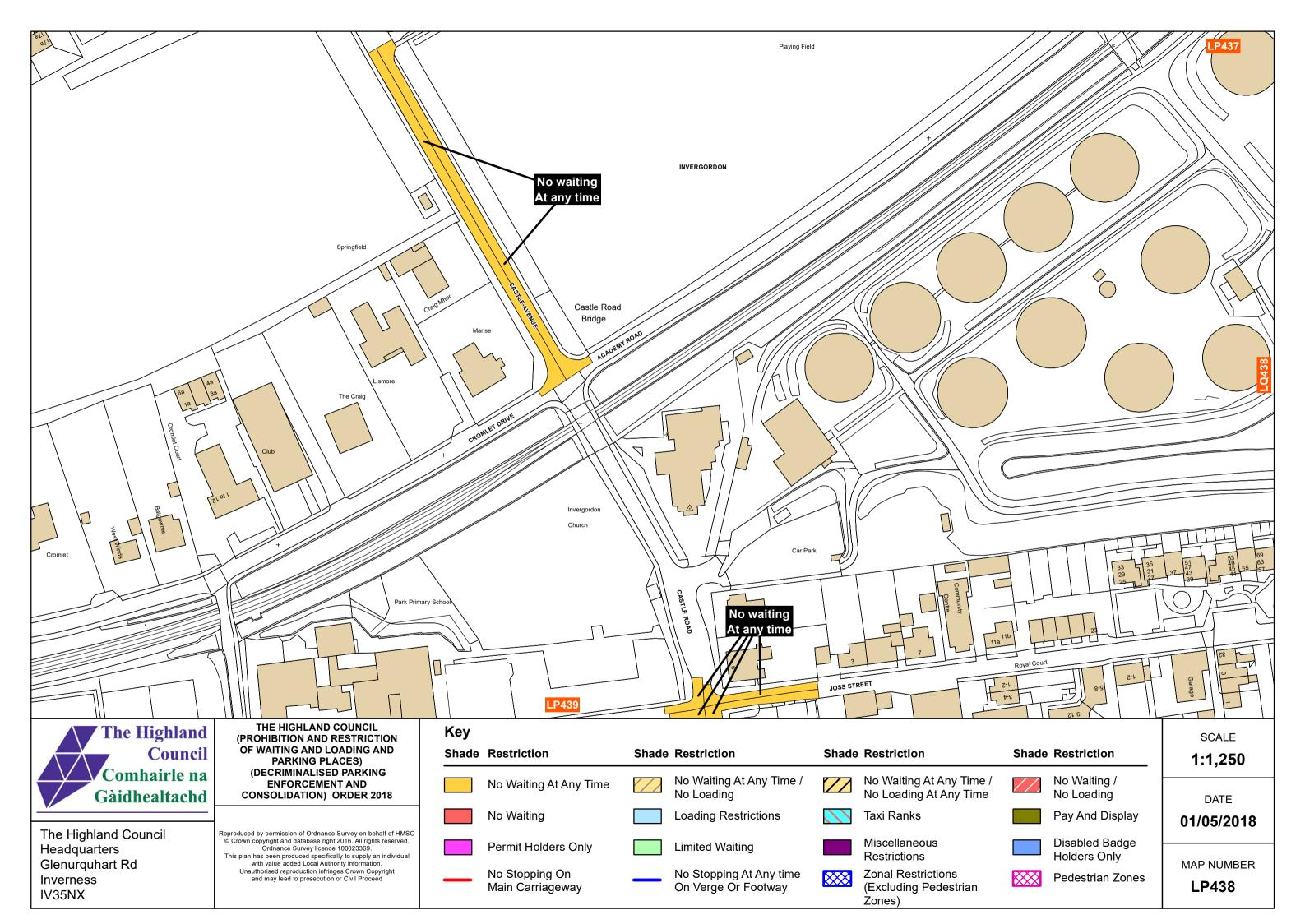
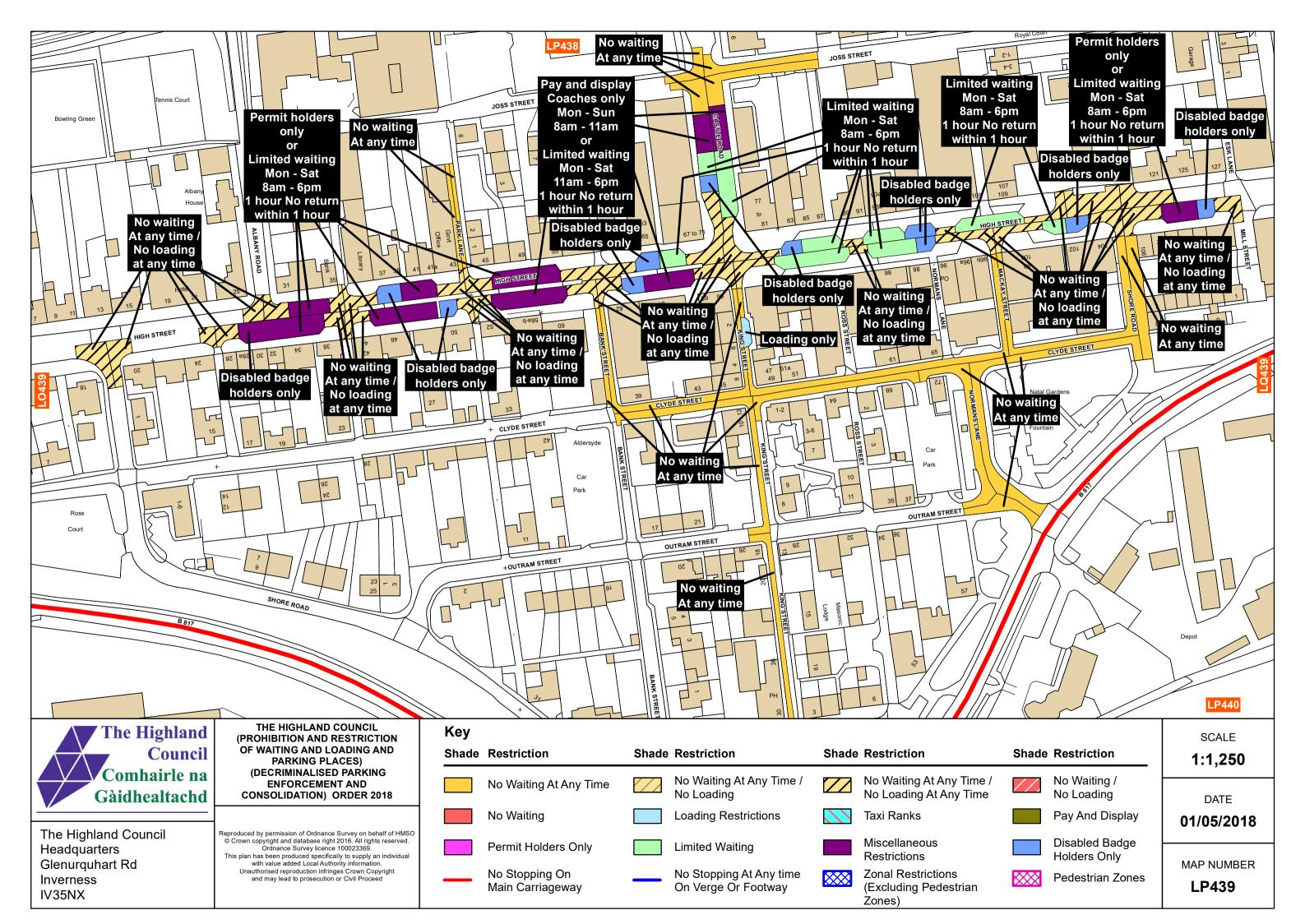
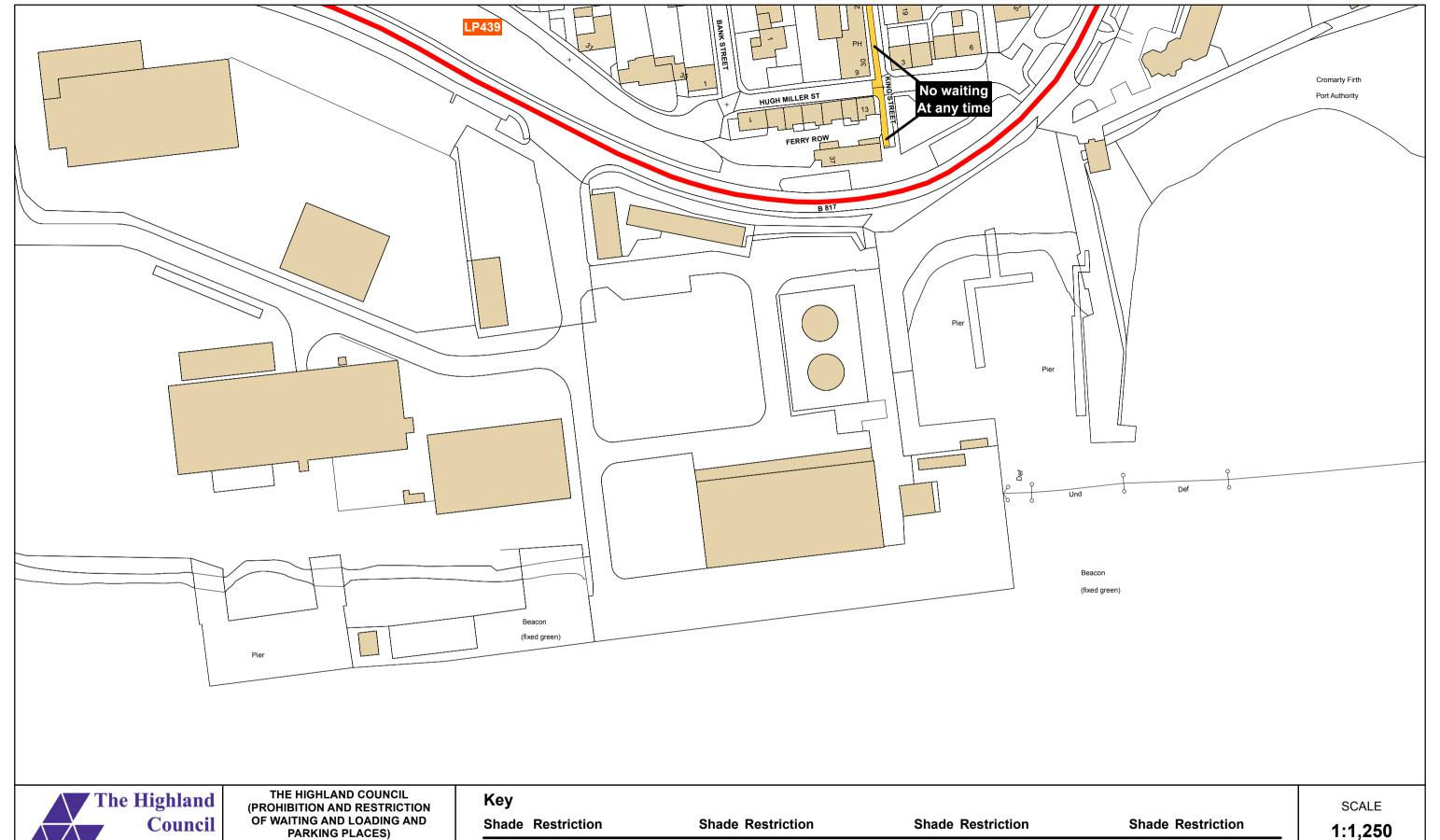
1:3,800 Invergordon Overview **LP438** LQ438 LP439 LO439 LQ439 LP440











(DECRIMINALISED PARKING **ENFORCEMENT AND CONSOLIDATION) ORDER 2018**

The Highland Council Headquarters Glenurquhart Rd Inverness IV35NX

Reproduced by permission of Ordnance Survey on behalf of HMSO
© Crown copyright and database right 2016. All rights reserved.
Ordnance Survey licence 100023369.
This plan has been produced specifically to supply an individual with value added Local Authority information. Unauthorised reproduction infringes Crown Copyright and may lead to prosecution or Civil Proceed

No Waiting At Any Time / No Waiting At Any Time / No Waiting / No Waiting At Any Time No Loading No Loading At Any Time No Loading No Waiting **Loading Restrictions** Taxi Ranks Pay And Display Miscellaneous Disabled Badge Permit Holders Only Limited Waiting Restrictions Holders Only No Stopping At Any time On Verge Or Footway No Stopping On **Zonal Restrictions** Pedestrian Zones (Excluding Pedestrian Main Carriageway

Zones)

DATE

01/05/2018

MAP NUMBER

LP440

