Caithness Local Plan (As Continued in Force) (April 2012)



Map Booklet ▼ Adopted Plan ▼ September 2002

Provisions of Local Plan Map(s) as continued in force

The provisions of the Proposals Map (including any inset contained in or accompanying it and the policies and proposals shown on such inset) and related notations, referencing and explanatory text, only to the extent to which those provisions show, illustrate or explain any provision of the local plan which is continued in force by the Parliamentary Order* and as detailed in the Retention Schedule.

*(The Town and Country Planning (Continuation in force of Local Plans (Highland) (Scotland) Order 2012)



Planning & Development Service

Index of Inset Maps

Rural Settlements

	R1 & 2	Auckengill (R1) Barrock (R2)	page 1	R21 & 27	Achow (R21) Mid Clyth (R27)	page 15	5.
	R3	Brough	page 2	R22, 23 & 36	Balnabruich (R22)	page 16	6.
	R4 & 17	West End, John O'Groats John O'Groats (R4)	page 3		Borgue-Ramcraig (R23) Newport (R36)		7.
		Duncansby (R4) Reiss (R17)		R26 & 45	Keiss Dispersed (R26) Gillock (R45)	page 17	8.
	R5 & 13	East Clyth (R5)	nore 4	B30 20 6 20			9.
		Ulbster (R13)	page 4	R28, 38 & 39	Mybster (R28) Spittal (R38) Westerdale (R39)	page 1'8	10.
	R6	East Mey	page 5	D00 8 40			11.
	R7, 8 &14	Freswick (R7) South Freswick (R8) Ackergillshore (R14)	page 6	R29 & 42	Occumster (R29) Swinneyhill (R42) West of Lybster (R42)	page 19	12.
	R9 & 46	Gills (R9) Mey (R46)	page 7	R30 & 33	Burrigill/Forse (R33)	page 20	13.
	R10	Canisbay (R10) Huna (R10)	page 8	R31 & 41	Achvarasdal (R31) Scarfskerry (R41) Rattar (R41)	page 21	14.
	R11 & 12	Raggra (R11) Thrumster (R12)	page 9	R32	Bower	page 22	
		Sarclet R(12)		R34 & 35	Latheron (R34) Latheronwheel R(35)	page 23	
	R15 & 16	West Dunnet (R15) Dwarwick Pier Road (R15) Glengolly (R16)	page 10	R37, 40, 43 &44	Shebster (R37) Hill of Forss (R40)	page 24	Count
		Dunnet (Inset of R15)	page 11		Dixonfield/Duncanshill (R43 Gerston Farm Road (R44))	THURSO
	R18 & 47	Staxigoe (R18) Newtonhill (R47)	page 12	R48	Westfield (R48)	page 25	WICK
	R19 &24	Upperlybster (R19) Achavar (R19) Greenhill (R24)	page 13				
	R20 &25	Achavrole (R20) Houstry (R25)	page 14			2	

Main Settlements

(Separate sheet) CASTLETOWN

DUNBEATH

HALKIRK

KEISS

LYBSTER

REAY

SCRABSTER

(separate sheet)

page 26

page 27

page 28

page 29

page 30

THURSO (separate sheet) 12A - Thurso Central Area 12B - Janetstown Industrial Estate

WATTEN

page 31

WICK

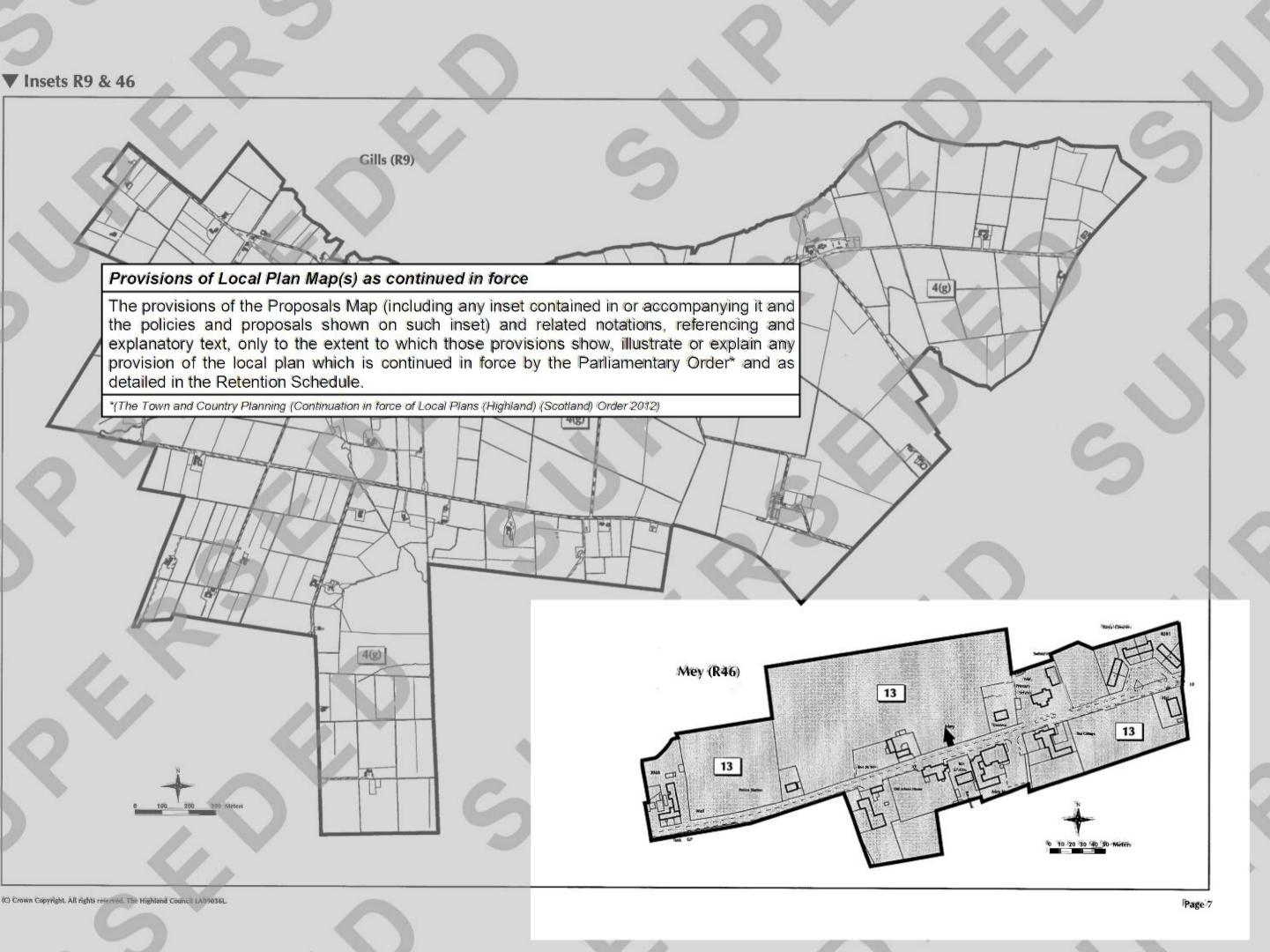
(separate sheet)

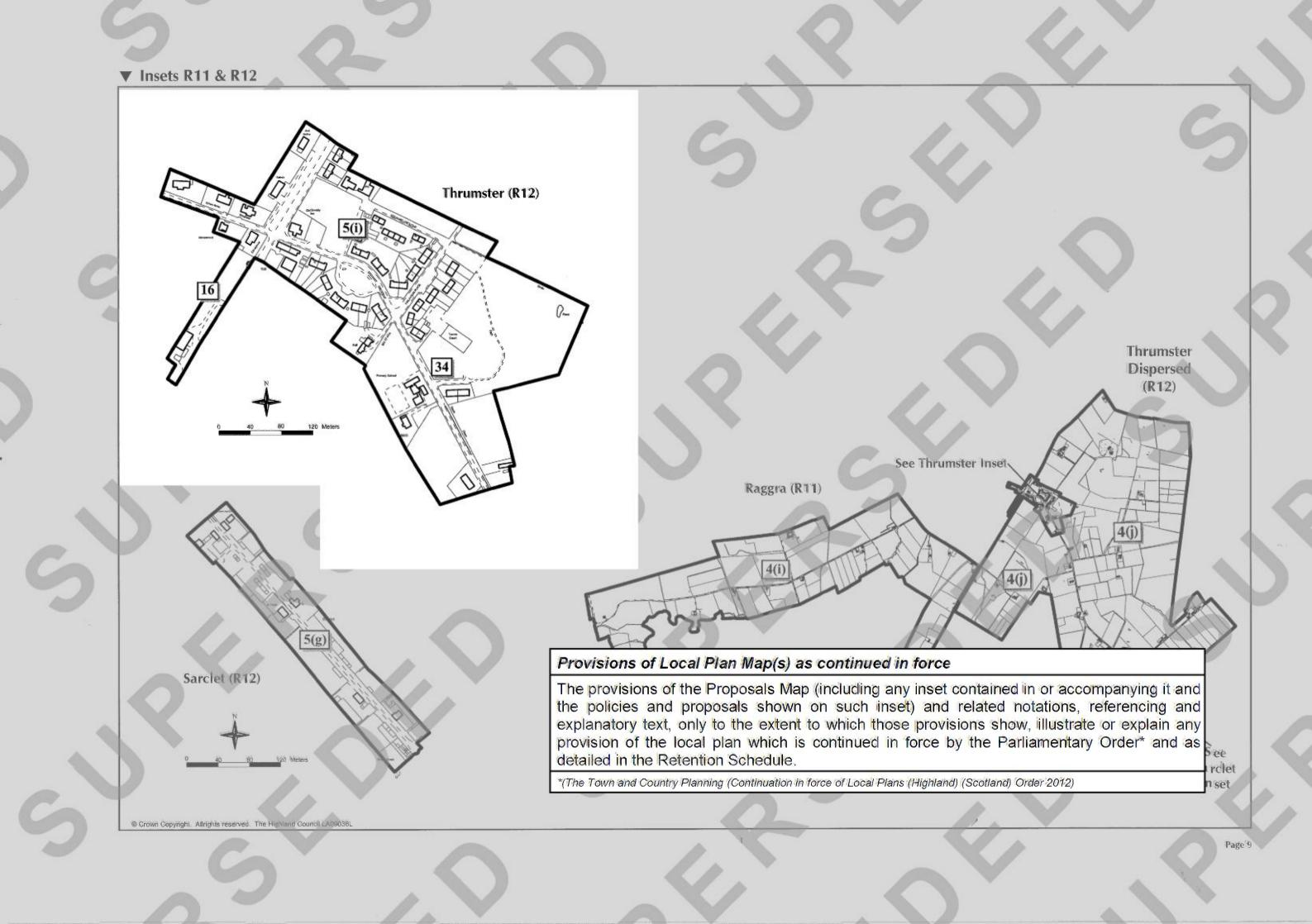
ountryside around Town Policy Areas

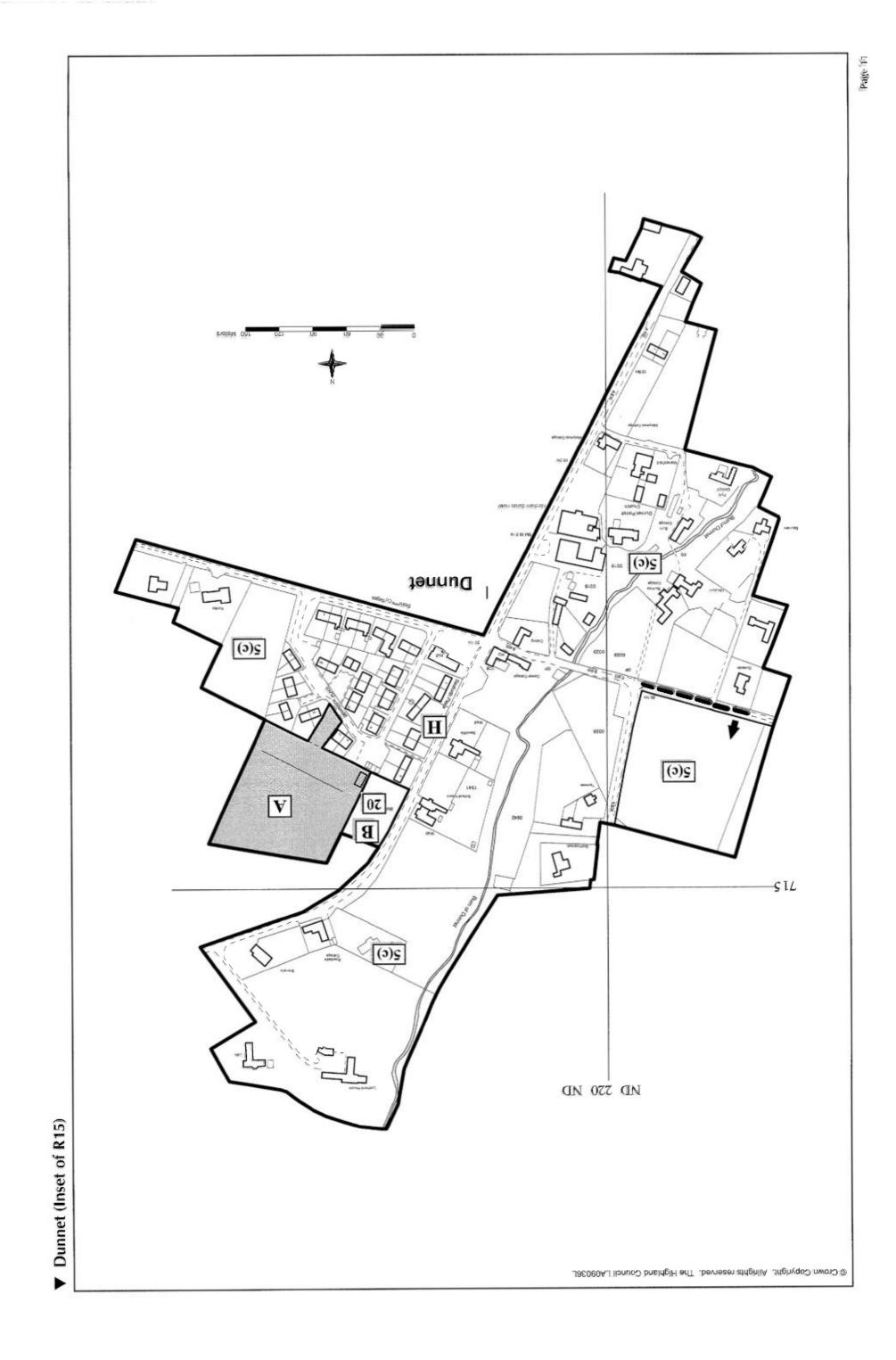
IURSO

page 32

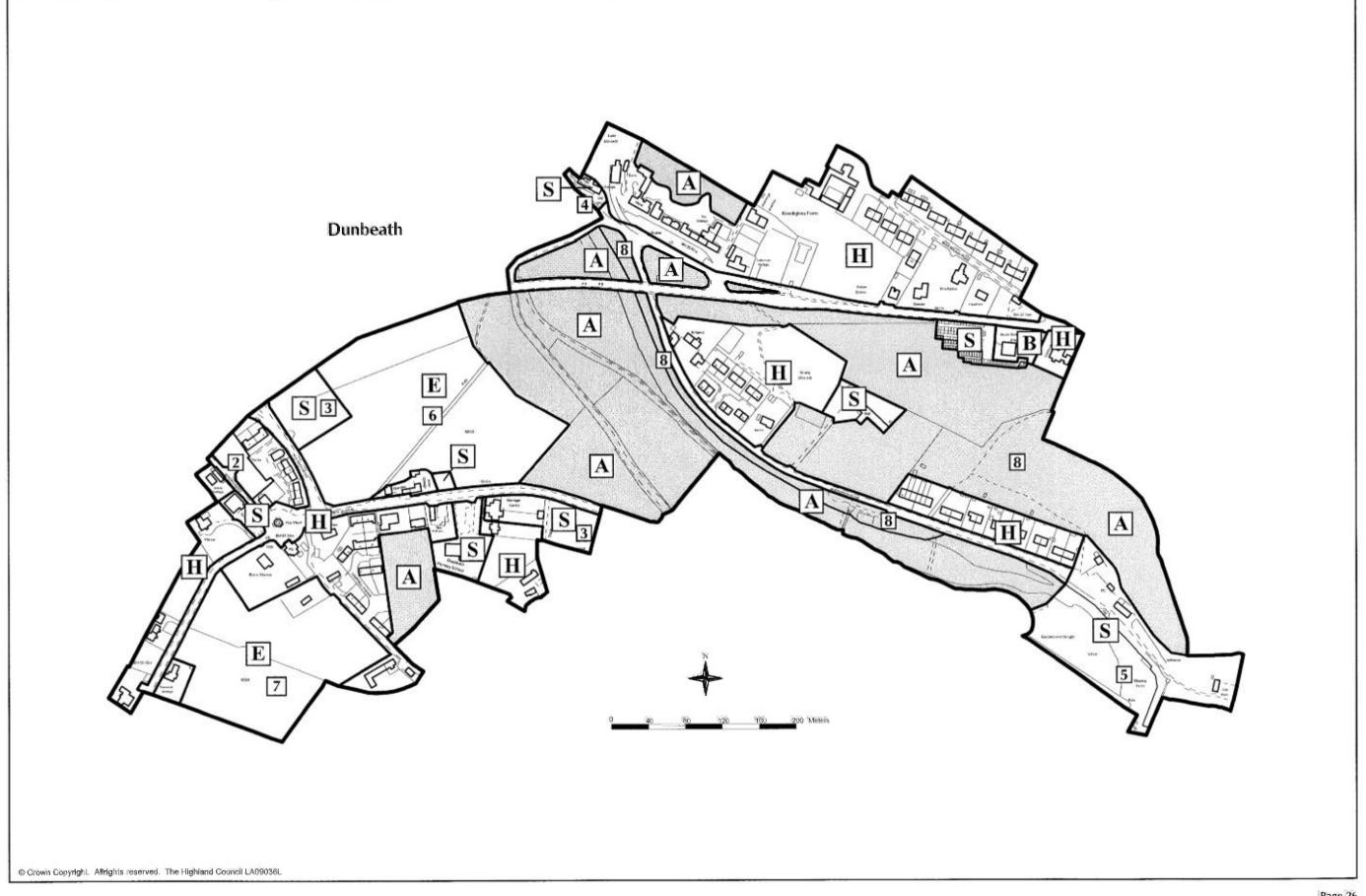
page 33



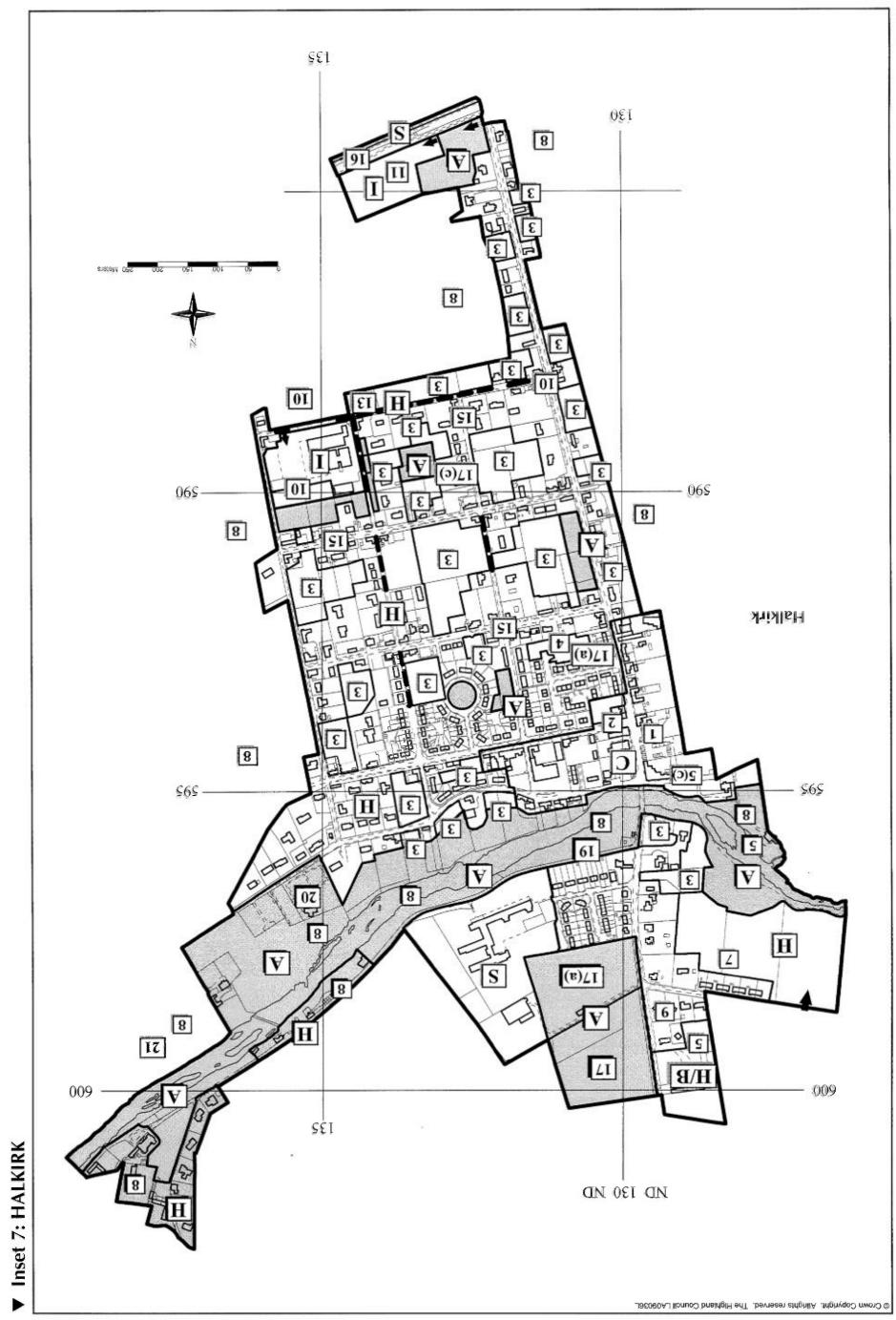




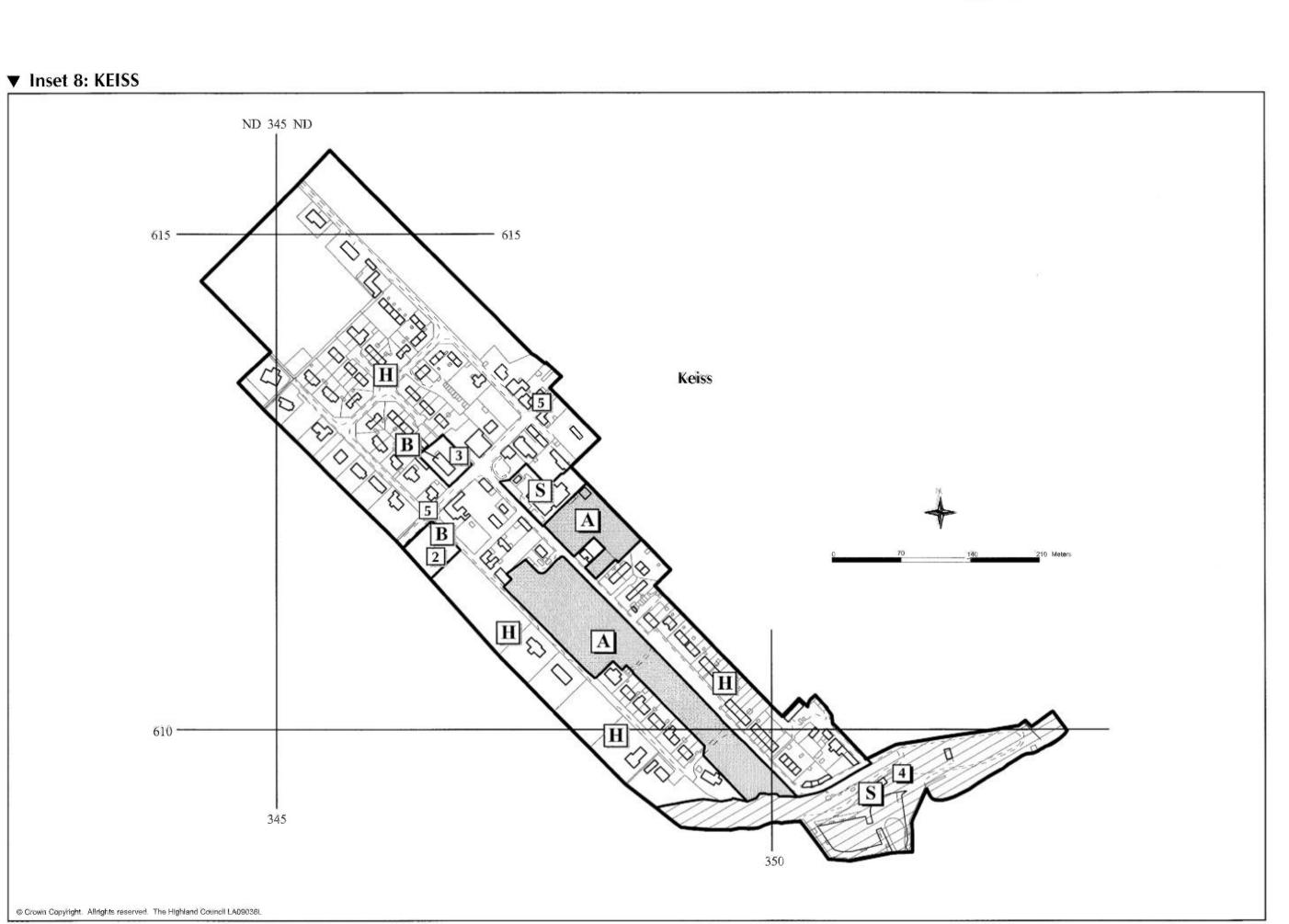
▼ Inset 6: DUNBEATH

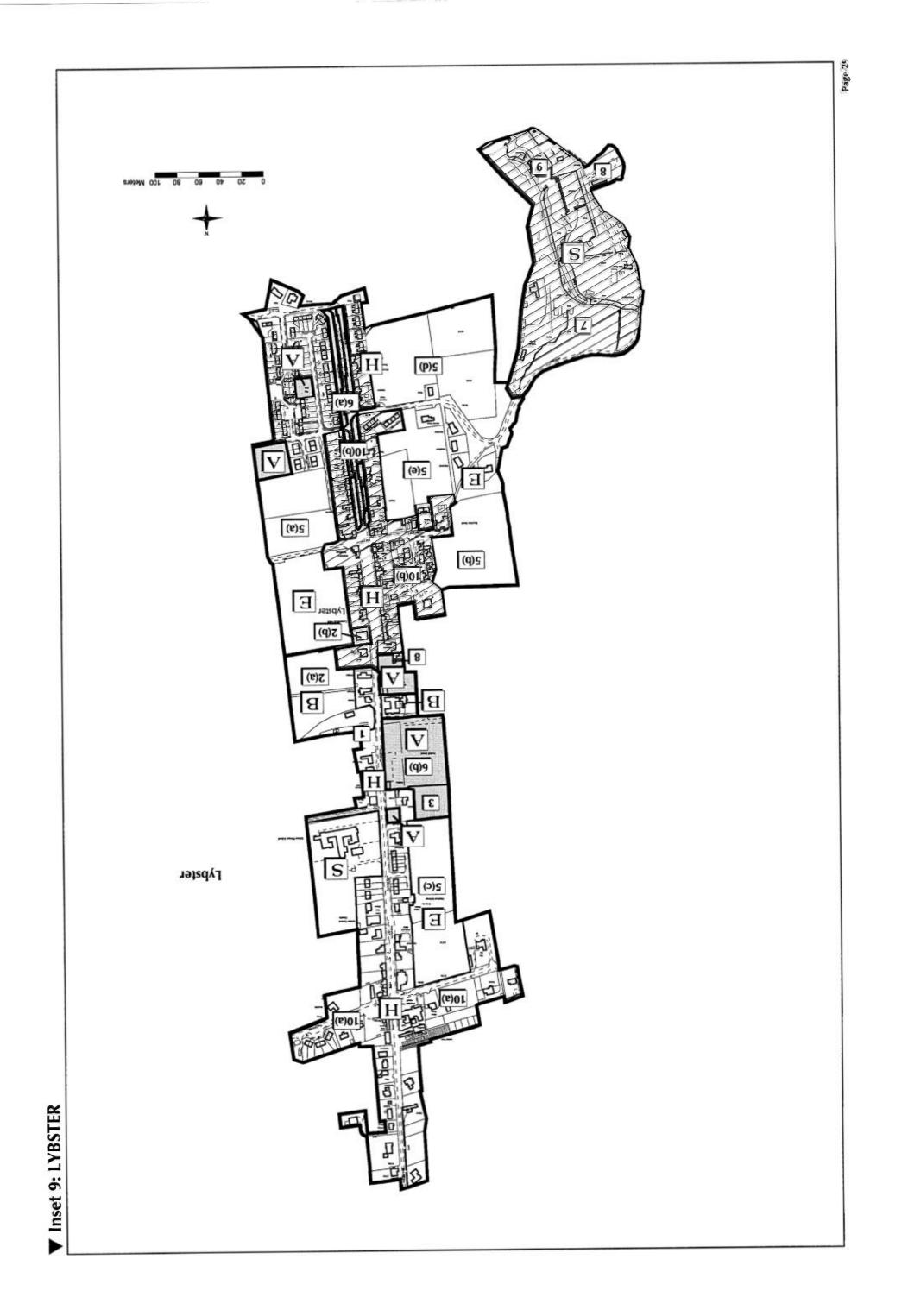


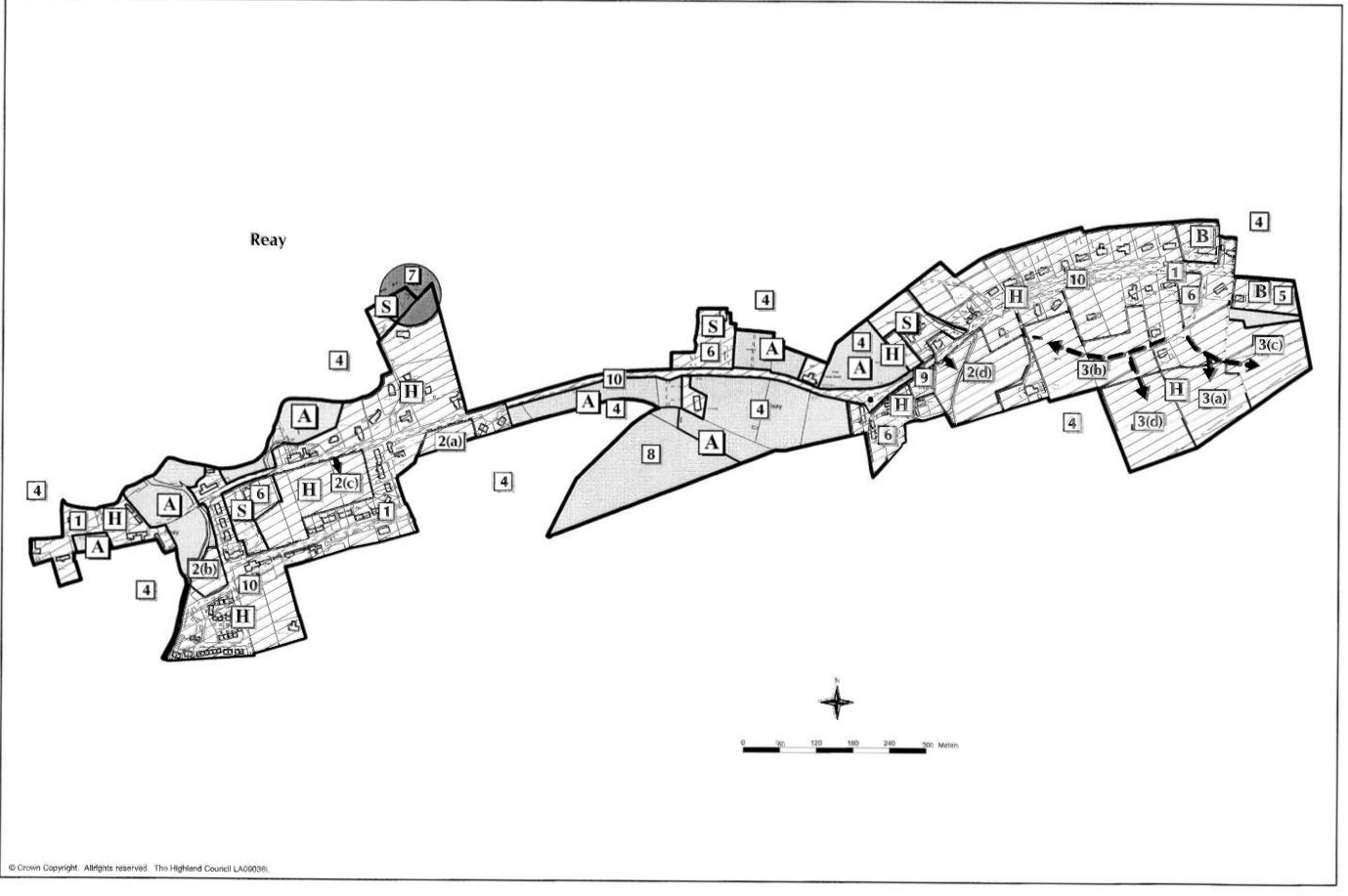
Page 26



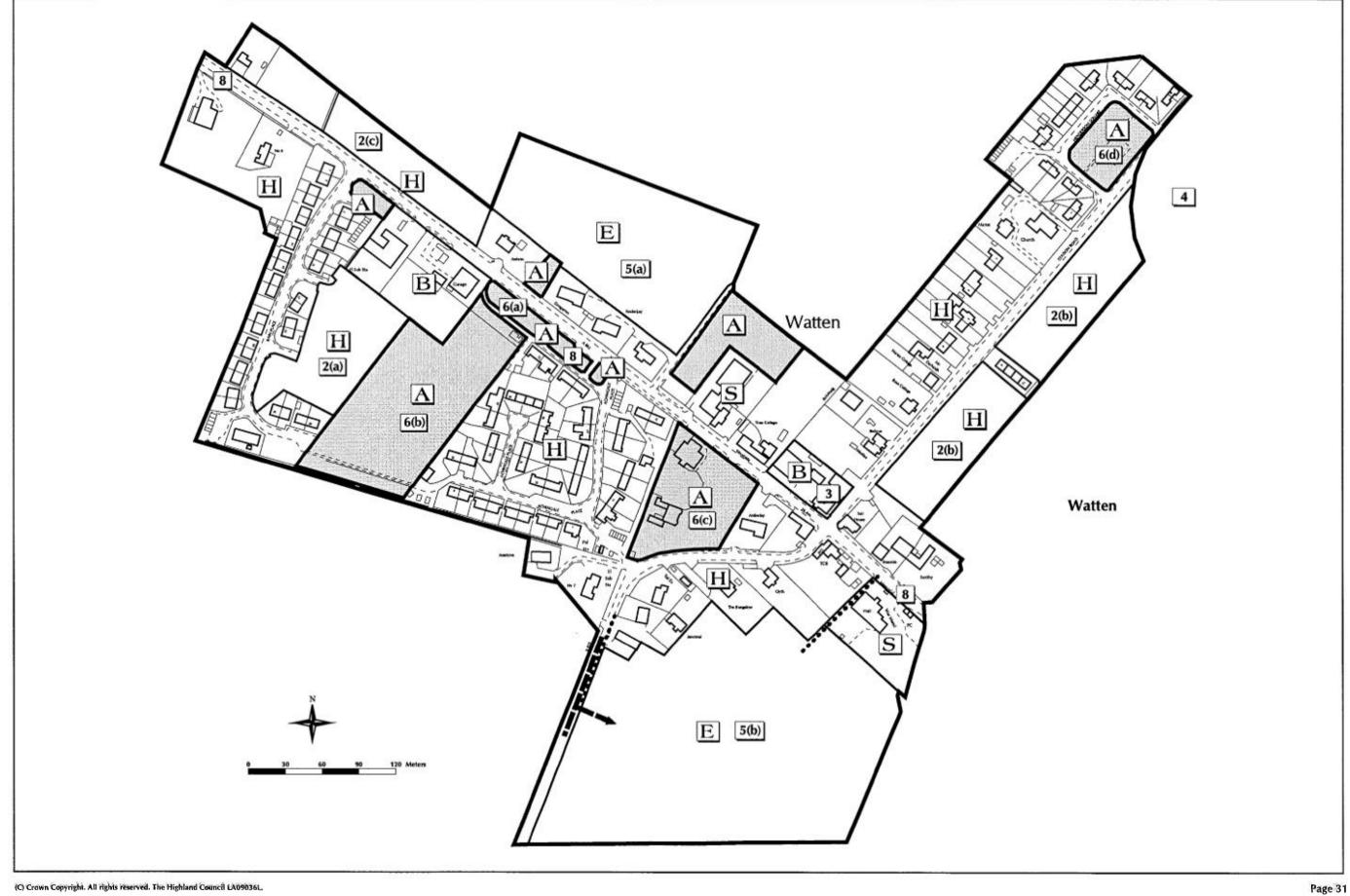
Page 27







▼ Inset 13: WATTEN



PRIMARY POLICIES SETTLEMENT POLICIES OTHER **Settlement Boundary PP1** The Council will maintain a strong presumption against The Council will favour development subject to sporadic development outwith settlement boundaries detailed site factors. in order to protect their landscape setting or avoid 7 adversely affecting their longer-term expansion. PP2 С **Town/Village Centre** The Council will favour development unless The Council will encourage town centre uses appropriate this would significantly affect important features. to the settlement's role in the hierarchy. Η Housing **PP3** The Council will safeguard the function and character of The Council will presume against development established residential areas and will encourage particularly where there would be significant appropriate development. damage to heritage, amenity or public health. В **Business** The Council will maintain or promote business/tourism. PP4 The Council will not approve development Ι Industry unless there is an over-riding social, economic, public health or safety reason, or for benefits The Council will maintain or promote industrial uses. of primary importance to the environment. S **Special Uses** The Council will expect other uses mainly of a community, service or tourist related nature to be maintained or developed where stated. Ε Expansion The Council will encourage development in accordance with a comprehensive Masterplan and will presume against piecemeal proposals. A The criteria for designating the Primary and Settlement Policie **Amenity Areas** are defined in the separate General Policies Annex, together The Council will safeguard these areas from development with details of supporting policies. not associated with their purpose and function.



Site/Area Reference

Proposed Road / Rail Links

Access

--- \ Cycle Route/Footpath