

Caol & Lochyside Flood Protection Scheme



Community Liaison Meeting 26th October 2021



Project Manager : Steve Scott BEng CEng MICE



Project Update -

Phase 1 – Phase 2

- Laying of pumped sewer and overflow alongside Erracht Dive
- Installation & backfilling of all SUDS Tanks
- Installation of drainage alongside Erracht Drive
- Continue with installation of drainage & water main along Kilmallie Road
- Reinstatement of surfacing following installation of drainage on Kilmallie Road
- Scottish Water works in the vicinity of the Shinty club house
- Rock Armour ~Testing Complete
- Recycling of concrete and tar using crusher





Project Phasing – Erracht Drive Phase 1 (June – September 21)

Erracht Drive - Phase 1 - Site Establishment, clearance and drainage outfalls



Activity	Key	Mitigation
Compound and Site Establishment		Dedicated access points, one way system on Erracht Drive in operation
Service diversions	/	Signal Controlled single lane working (where required)
Japanese knotweed removal	*	Works contained within site. Refinement of material on site reducing vehicle required for disposal
Drainage outfall installation	-	Works contained withing site. Use of precast headwall where possible to minimise material deliveries
Site Access Points	-	Designated access points to control treaffic movements. Use of one way system along Erracht Drive
Site Access Route	10	Access route with site boundary minimising traffic on Erracht Drive

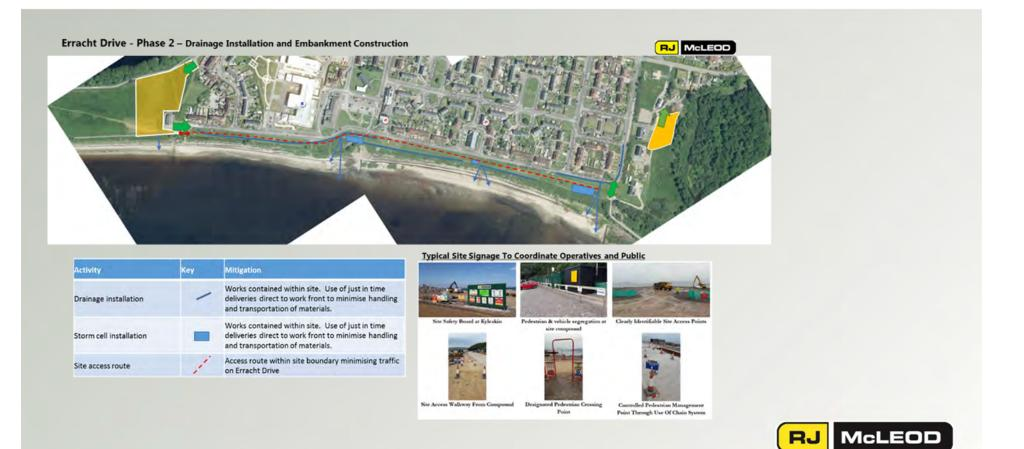
Project Mitigation Measures

- Use of vehicular one way system eastward for site traffic along Erracht Drive shore front to site compound.
 - Access to Site compound.
- Site construction extents from southern kerb of Erracht Drive for majority of works maintaining unrestricted traffic flow for as much of the project as possible
- Pedestrian access maintained along north footway of Erracht Drive
- Designated crossing points where cycle routes, footways, Great Glen way cross the works with Access maintained throughout.
- Footway at base of canal and towpath maintained throughout with localised diversion during direct tie in works
- Internal site track along frontage providing site access and removing traffic from public road
- Dedicated site access points ensuring safe access and egress
- Access maintained to canal parks, shinty club and residential properties.
- Public and businesses kept up to date with liaison groups and notice boards.





Project Phasing – Erracht Drive Phase 2 (August – October 21)

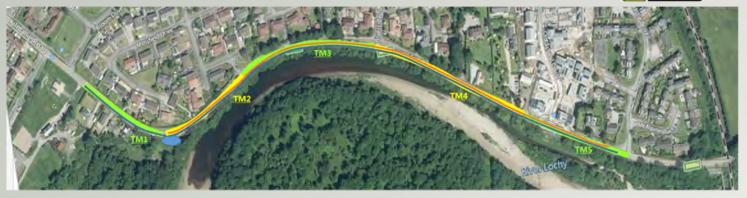




Project Phasing – Kilmallie Road Phase 2 (August – November 21)

Kilmallie Road - Phase 2 - Pump Station, Drainage Network and Service Diversions

RJ MCLEOD



Activity	Key	Mitigation
Pump Station installation	•	"Off line" construction of pump station minimising public interaction
Drainage network installation	1	Signal controlled single lane working to install mainline drainage system and tie in gully tails maintain traffic flow along Kilmallie Road.
Service diversions	/	Water main installed in same trench as drainage network minimising construction/Traffic Management duration.
тмр	=	Traffic Management Phases for signal controlled single lane working. Deployment of 2 way lights between junctions to minimise the need for 3 way lights and the associated delays between green cycles.


Project Mitigation Measures

- Protection of existing southern kerb line to maintain integrity during construction
- Phased Traffic Management installations using 2 way working to reduce waiting times.
- Liaison with bus operating company to ensure alternative bus stops agreed and provide where necessary maintaining timetable timings
- Localised refinement of drainage network to ensure installation while maintaining required live traffic lane width. Isolated use of convoy working and reduced lane (with Project Manager Consent) for manhole installation where refinement not possible. Consideration of night working in conjunction with resident consultation.





Progress Photos – Installation of Water Main on Kilmallie Road





Progress Photos – Reinstatement of surfacing on Kilmallie Road





Progress Photos – Backfilling and drainage at attenuation tank






Progress Photos – Installation of Water Main at Shinty Club House





Progress Photos – Recycling of materials on site to reduce waste and lorry movements





Planned Works for next 4 weeks

- Service diversions
- Continue with drainage on Kilmallie Road
- Reinstatement of drainage track along Kilmallie Road
- Water and Foul Main Installation
- Installation of headwalls and valves on shore





Community Benefit

- 90% of site personnel reside in the Highlands.
- 65% of site personnel live within 75-mile radius of the site.
- 50% of site personnel are locals (live within a 10-mile radius of the site)
- Employed 2 local labourers, 1 ganger, 1 machine operator and a local cleaner all living within 2 miles of the site.
- Adverts in job centre for labourers and machine operators
- Discussions with the local schools on talks, time capsules and training for secondary pupils
- Strimming to the front of the community centre
- Recycling of materials to reduce waste and lorry movements
- Donation to Lochaber High of Shinty Equipment





Any Questions?

