| International Importance (Policy 4.3)                     | page |
|---|------|
| Special Protection Areas - SPA<br>(including proposed)    | 166  |
| Special Areas of Conservation - SAC (including candidate) | 167  |
| Ramsar  | 168  |

## Natural, Built & Cultural Heritage Features

The Background Maps set out the locations and information about these different features in so far as they have been mapped digitally on our system. However, similar features identified by the Council as being present at the time a proposal is considered, will still be subject to protection under Policy 4.

A full definition of all of these features can be found in the Written Statement of the Plan.

| National Importance (Policy 4.2)                              | page |
|---|------|
| Scheduled Monuments   | 169  |
| Category A Listed Buildings                                   | 170  |
| National Nature Reserves                                      | 171  |
| Sites of Special Scientific Interest                          | 172  |
| Inventoried Designed Landscapes                               | 173  |
| National Scenic Areas   | 174  |
| Inventoried Ancient Woodland and<br>Long-Established Woodland | 175  |
| (Semi-Natural)  |      |
| Tree Preservation Orders                                      | 176  |
|   |      |

| Local/Regional Importance (Policy 4.1)                                       | page |
|--|------|
| Areas of Great Landscape Value (AGLV)  | 177  |
| Conservation Areas   | 178  |
| Category B or C(S) Listed Buildings  | 179  |
| Historic Environment Record  | 180  |
| War Memorials  | 181  |
| Inventoried Semi-Natural Woodland and Long-Established Woodland (Plantation) | 182  |
| Views Over Open Water  | 183  |
| Sites of Local Nature Conservation<br>Interest                               | 184  |
| Geological Conservation Review Sites   | 185  |
| Remote Landscapes of Value for Recreation                                    | 186  |

## **Consultation Areas & Physical Constraints**

Details of the Consultation Areas and Physical Constraints - relevant to other plan policies - are also shown in this section.

#### Updating of Background Maps

These maps may be updated should circumstances change during the Plan period, such as additional features being identified or existing ones revised through the Council's work.

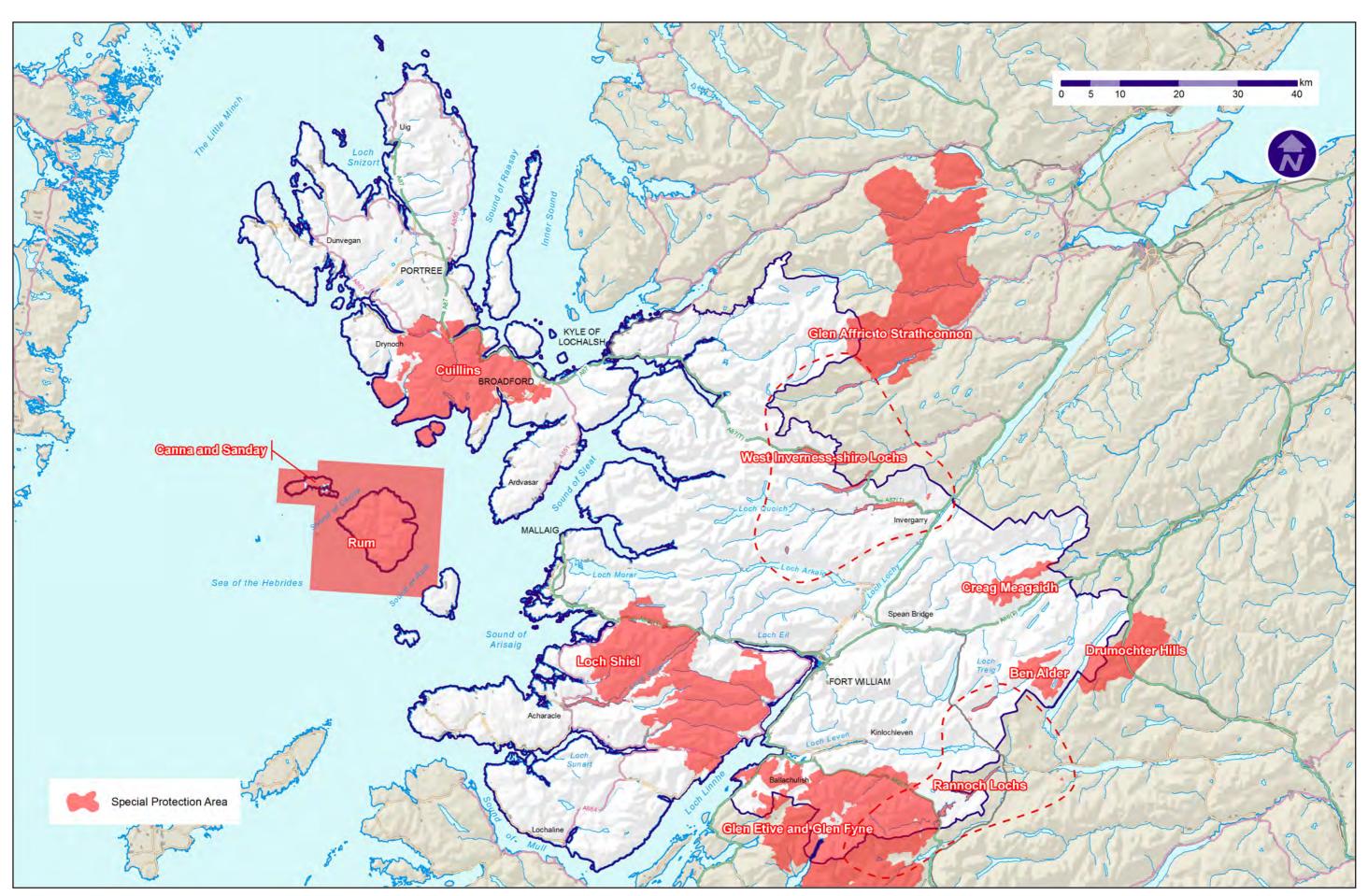
| Consultation Areas (Policies 9 & 10)                | page | Physical Const   |
|---|------|------------------|
| Flood Risk (9)                                      | 187  | EU Shellfish Dir |
| Hazardous Sites (10)                                | 188  | Sewage Treatm    |
| Trunk, A Roads and Rail Lines (10)                  | 189  | Waste Manager    |
| Trunk Water Mains and<br>Water Catchment Areas (10) | 190  |                  |

#### **BACKGROUND MAPS**

| straints (Policies 8 & 10) | page |  |
|----------------------------|------|--|
| irective Waters (10)       | 191  |  |
| ment Works (10)            | 192  |  |
| ement Facilities (8 & 10)  | 193  |  |

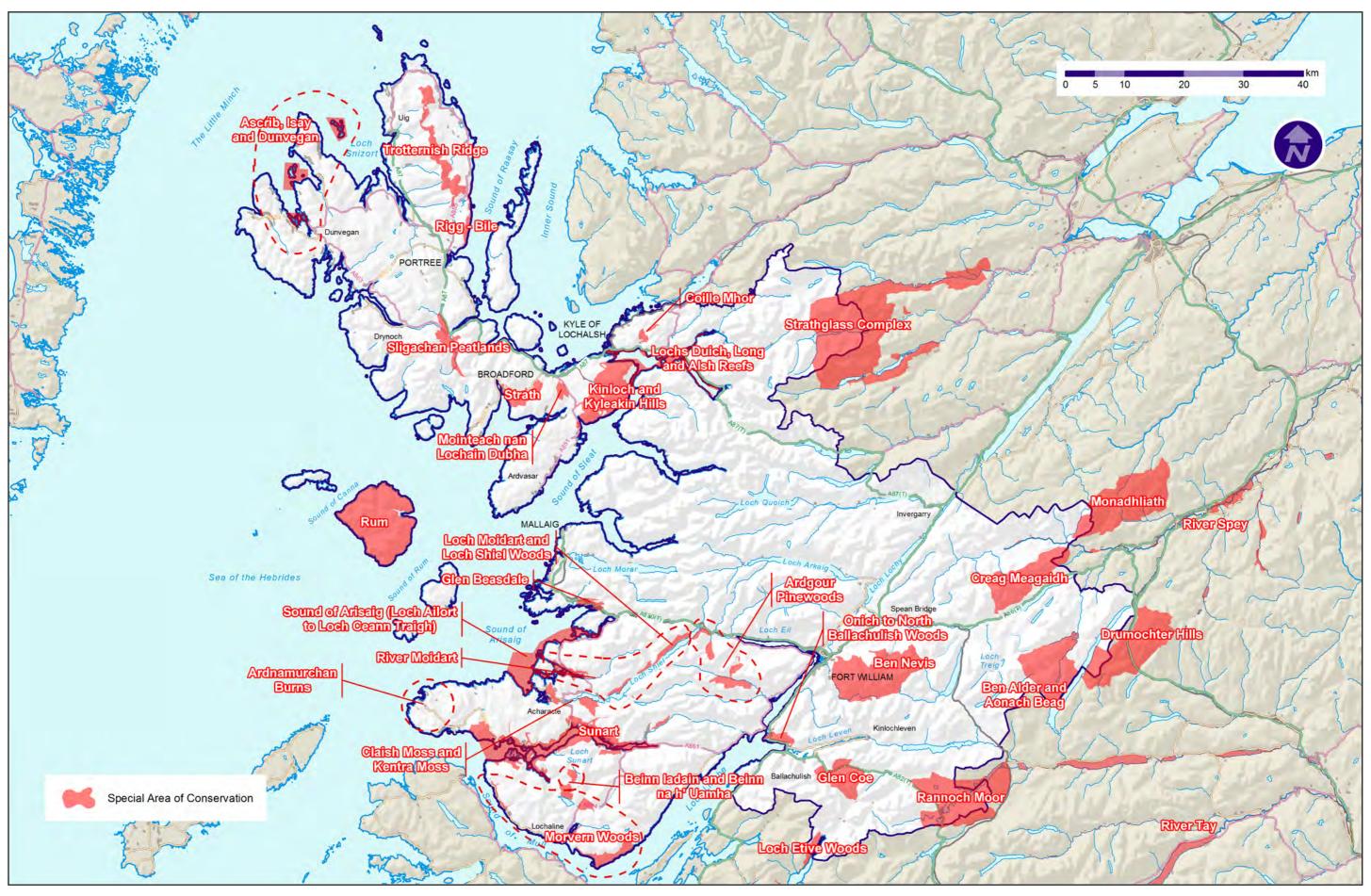
#### INTERNATIONAL IMPORTANCE (Policy 4.3)

**Special Protection Area** 



WEST HIGHLAND & ISLANDS LOCAL PLAN
 Adopted Plan September 2010

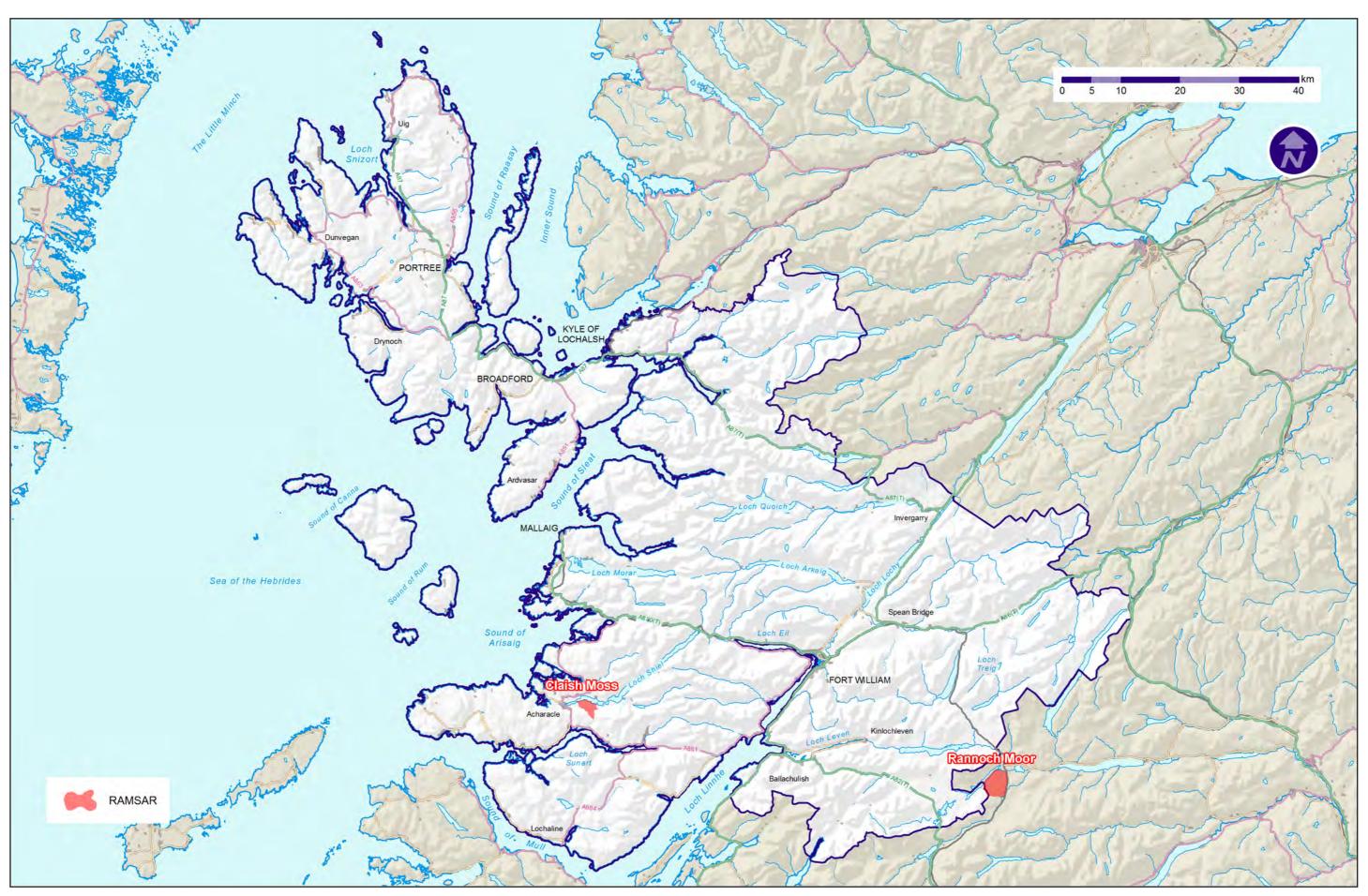
 PLANA IONADAIL NA GÀIDHEALTACHD AN IAR IS NAN EILEAN
 Plana Ris An Deach Gabhail An t-Sultain 2010



# **INTERNATIONAL IMPORTANCE (Policy 4.3) Special Area of Conservation**

#### **INTERNATIONAL IMPORTANCE (Policy 4.3)**

#### Ramsar



 WEST HIGHLAND & ISLANDS LOCAL PLAN
 Adopted Plan September 2010

 PLANA IONADAIL NA GÀIDHEALTACHD AN IAR IS NAN EILEAN
 Plana Ris An Deach Gabhail An t-Sultain 2010