

Parts of the Local Plan

Written Statement

The Written Statement sets out a range of general policies to achieve the objectives of the Local Plan. It should be read along with the Mapping.

Proposals Map

The Proposals Map shows the entire Sutherland Local Plan area (made up of the Highland Council Wards: 1 North, West & Central Sutherland and 5 East Sutherland & Edderton). The Proposals Map is a large sheet folded down to A4 size and can be found at the back of the Mapping Booklet.

The Mapping Booklet

This is the Mapping Booklet referred to in the Written Statement of the Sutherland Local Plan. The Mapping Booklet contains the Insets of The Proposals Map. An inset shows more detailed mapping and has text with it.

The Booklet also contains the Background Maps, they set out the locations and information about Natural, Built and Cultural Heritage features in so far as they have been mapped digitally on our system. There is also mapping of Consultation Areas and Physical Constraints - relevant to other plan policies - in this section of the map booklet.

The Guide and Key will help you to understand the maps please take time to study it (page 2).

SUTHERLAND LOCAL PLAN Deposit Draft November 2008
Page 1

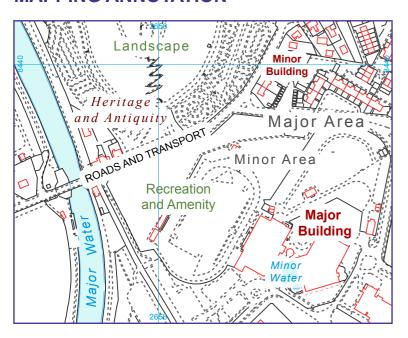
HOW TO READ AND USE THE PLAN

The Local Plan is made up of maps and text. If you are interested in finding out what the Plan means for your particular area then you need to read both. The easiest way to find your community is by using the large Proposals Map which shows the whole area covered by the Plan. Once you've found your community, the Proposals Map will show you which text you need to read and whether there is more detailed mapping and text available. The larger communities will have this detail shown on a separate "Inset".

For example, if you wanted to find what the Plan means for Lairg then you would find it on the Proposals Map which would tell you that there was a detailed "Inset" available and its reference number. The Lairg "inset" sets out all the text and mapping specific to that place.

However, to get the complete picture, you also need to read the Plan's "General Policies" which are listed in the written part of the Plan as these can also affect a local issue. Larger or more controversial proposals may also be affected by the Plan's "Vision" or "Strategy" which again are in the written part of the Plan. These proposals may also require knowledge of policy or law at Highland-wide, national and European level. Links to this further reading are given in the Plan.

MAPPING ANNOTATION



COPYRIGHT AND DISCLAIMER

This map is reproduced from Ordnance Survey material with the permission of Ordnance Survey on behalf of the Controller of Her Majesty's Stationery Office. © Crown Copyright.

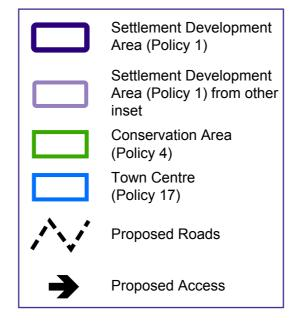
Unauthorised reproduction infringes Crown Copyright and may lead to prosecution or civil proceedings. 100023369 2008.

All OS base maps are the most up-to-date available to The Highland Council at the time of the production of this Local Plan.

Information provided by other agencies for use in determining some of the mapped features is also the most up-to-date available to The Highland Council at the time of the production of this Local Plan.

Not all of the policy definitions listed in the Written Statement are identified in the Plan's maps.

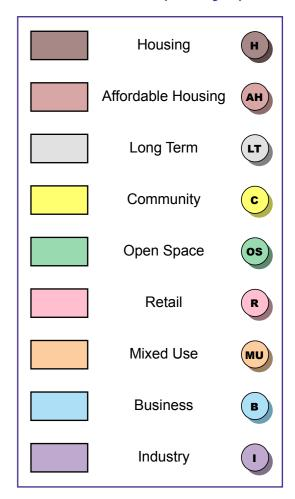
SETTLEMENT




HINTERLAND AROUND TOWNS



ALLOCATIONS (Policy 2)



NATURAL, BUILT & CULTURAL HERITAGE FEATURES



Page 2 SUTHERLAND LOCAL PLAN Deposit Draft November 2008