THE HIGHLAND COUNCIL

CAITHNESS SUTHERLAND & EASTER ROSS PLANNING APPLICATIONS COMMITTEE – 1 JUNE 2010

Agenda Item	
Report No	

09/00445/FULCA : Mr. Frank Bremner Bainstown Croft, Stainland, Thurso

Report by Area Planning and Building Standards Manager

SUMMARY

Description: Application is in detail for the erection of a house, installation of septic

tank and soakaway. The application includes the renovation of the

derelict croft house that currently occupies part of the site.

Recommendation - GRANT

Ward: 04 Landward Caithness

Development category: Local Development

Pre-determination hearing: None required

Reason referred to Committee : Minor Departure

1. PROPOSED DEVELOPMENT

1.1 A detailed application for a two storey dwelling with integral garage, private drainage via septic tank and soakaway discharging to land. The site sits approximately 200 metres to the north-east of the A9. The front of the proposed house faces south-west. External finishes are slate roof, Derby Spar dry render, natural stone quoins and basecourse. The proposal also includes the renovation and re-roofing of the existing croft building to provide ancillary accommodation to the proposed main house.

There is a distinct mix of house types in the area ranging from small vernacular buildings to more modern types. The area retains its rural character despite some recent suburban designed housing.

- 1.2 There was no formal pre-application advice.
- 1.3 Proposed to connect to the public water supply; drainage arrangements are part of this application; access is via a track from the A9.

- 1.4 In support of the application the applicant submitted a letter that details the rationale behind the scheme and the proposal. This letter justifies the amendments made to the proposal in light of discussions with representatives of the Planning Service.
- 1.5 The design has been amended from that originally submitted. The amendments include an overall height reduction of 1.2metres, the roofscape has been simplified to show fewer hips, dormer design has been simplified, balcony removed, bay windows removed, detail of the windows has changed, and the natural stone quoins detail has been included.

Plans have also been submitted that detail the renovation of the croft building.

2. SITE DESCRIPTION

2.1 The site sits on an elevated position in the landscape. The nearest neighbour is some 50metres distant. The site is best appreciated from distant views that allow for the backdrop of housing to the north-west to allow the scatter of the development pattern of the area to become apparent.

3. PLANNING HISTORY

3.1 On 23 September 2008 a general purpose agricultural building was deemed not to require the further approval of the Planning Authority (ref 08/00418/AGRCA).

4. PUBLIC PARTICIPATION

4.1 Advertised : Potential Departure and Neighbour Notification

Representation deadline: 31.12.09

Timeous representations: none

Late representations: none

- 4.2 Material considerations raised are summarised as follows:
 - none

5. CONSULTATIONS

- 5.1 **Archaeology**: No objection. Points raised can be addressed by condition.
- 5.2 **Trunk Roads Authority**: No objection. Points can be addressed by the imposition of appropriate conditions.

6. DEVELOPMENT PLAN POLICY

The following policies are relevant to the assessment of the application

6.1 Highland Structure Plan 2001

Policy H3 Housing in the Countryside

Policy G2 Design for Sustainability

6.2 Caithness Local Plan

PP3 Presumption against development, particularly if there is significant damage to heritage, amenity or public health

7. OTHER MATERIAL CONSIDERATIONS

7.2 Highland Council Supplementary Planning Policy Guidance

Housing in the Countryside

7.3 Scottish Government Planning Policy and Guidance

Scottish Planning Policy

7.4 Other

PAN72 Housing in the Countryside

8. PLANNING APPRAISAL

- 8.1 Section 25 of the Town and Country Planning (Scotland) Act 1997 requires planning applications to be determined in accordance with the development plan unless material considerations indicate otherwise.
- 8.2 This means that the application requires to be assessed against all policies of the Development Plan relevant to the application, all national and local policy guidance and all other material considerations relevant to the application.

8.3 Development Plan Policy Assessment

The Caithness Local Plan has a presumption against development in the Hinterland around Towns, albeit there are certain exceptions which allow for the development of houses. This presumption against development in the hinterland is also in policy H3 of the Structure Plan. The development plan polices do allow for the redevelopment of a traditional building or the redevelopment of a ruinous house. In this regard the redevelopment of the ruinous croft is acceptable under the policies of the plans but the development of a new house is not.

- 8.4 The Interim Supplementary Guidance: Housing in the Countryside is a material consideration in the assessment of the proposed development, particularly regarding the new house. This supplementary guidance allows for the development of new houses under certain circumstances and also allows for the redevelopment of traditional buildings to become houses.
- 8.5 The policy framework against which the application is to be assessed is clear as to what is acceptable in the formation of a new house, namely the renovation/conversion of traditional buildings. If the building cannot be converted economically the policy is clear in that it should be demolished and the material that is recovered should be used on the new development where possible.

- 8.6 In this particular instance the proposal is to utilise the existing croft as an ancillary building serving the new house. This is not strictly in accord with the policy as it is proposed to retain the existing building rather than convert it to a house, or demolish it and replace it with a new house. However, the proposal is assessed as acceptable in this instance as the replacement of the existing croft building would allow the construction of the new house under the policy framework; or the policy allows for the redevelopment of the traditional building to form a house. In this case the site and the presence of the existing buildings allows for the development of the new house. It will create a group of buildings with a massing, orientation and pattern of development that is familiar in the wider setting.
- 8.7 The design of the proposed house has been amended to ensure that it replicates more of the tradition elements of design than what was originally submitted. The reduction of the height of the proposed house and the detail of the elements of the design that have been amended secure a better design.

8.4 Material Considerations

Planning Advice Note: Housing in the Countryside (PAN72) provides examples of good practice and relevant information that can be applied to future developments and their assessment. With regard to this proposal it can be said that it accords with the advice contained in the PAN as it includes the renovation of the existing building and the siting and location of the development is in accord with guidance. The detailing of many of the elements of the design is traditional.

9. CONCLUSION

9.1 The development is accepted as a minor departure given the quality of the design and also the fact that policy would allow the conversion of the ruin to form a house or its replacement with a house. In this instance the renovation of the croft building to form ancillary accommodation for the proposed house is acceptable. The proposed house is sited and located in a manner as to respect the settlement pattern of the area.

10. RECOMMENDATION

Action required before decision issued	
Notification to Scottish Ministers	N
Notification to Historic Scotland	N
Conclusion of Section 75 Agreement	N
Revocation of previous permission	Ν

Subject to the above, it is recommended the application be **GRANTED** subject to the following conditions and reasons:

1. The development to which this planning permission relates must commence within THREE YEARS of the date of this decision notice.

Reason: In order to accord with the statutory requirements of the Town and Country Planning (Scotland) Acts.

2. No development shall start on site until the completed Notice of Initiation of Development (NID) form attached to this planning permission/approval of matters has been submitted to and acknowledged by the Planning Authority

Reason: In order to accord with the statutory requirements of the Town and Country Planning (Scotland) Acts.

3. Upon completion of the development the completed Notice of Completion form attached to this decision notice shall be submitted to the Planning Authority.

Reason: In order to accord with the statutory requirements of the Town and Country Planning (Scotland) Acts.

4. The house shall be set down into the site, by cut and fill as necessary, and any exposed underbuilding above foundation shall not exceed 0.3 metres.

Reason: In the interests of amenity.

5. Except as otherwise provided by the terms of this permission, the developer shall construct and operate the development in accordance with the plans and supporting information submitted with the application and docquetted as relative hereto with no deviation therefrom unless otherwise approved in writing by the Planning Authority.

Reason: In order to clarify the terms of the permission hereby granted and to ensure that the development is implemented as approved.

6. The renovated croft hereby approved shall be used only for domestic purposes incidental to and ancillary to the use of the house as such.

Reason: in order to retain control of that aspect of the development.

7. Prior to the commencement of the development, a photographic record shall be made of the remains of the old buildings and/ or other features affected by the proposed development, in accordance with the attached specification, and shall thereafter be submitted to the Planning Authority. No site clearance work shall take place until confirmation in writing has been received from the planning Authority that the record made has been lodged and is satisfactory.

Reason: To protect the historic interest of the site.

8. The existing access shall be upgraded by the applicant to a standard as described in the Department of Transport Advice Notice TA 41/95 (Vehicular Access to All-Purpose Trunk roads) (as amended in Scotland) complying with Layout 3 (the layout will be similar to Layout 8). The junction shall be constructed in accordance with details that shall be submitted to and approved by the Planning Authority, after consultation with the Roads Authority, before any part of the development is commenced.

Reason: To ensure that the standard of access layout complies with the current standards and that the safety of the traffic on the trunk road is not diminished. To minimise interference with the safety and free flow of traffic on the trunk road.

Signature: Allan J Todd

Designation: Area Planning & Building Standards Manager

Caithness Sutherland and Easter Ross

Author: Victor Hawthorne

Background Papers: Documents referred to in report and in case file.

Relevant Plans: Plan 1 – Location plan

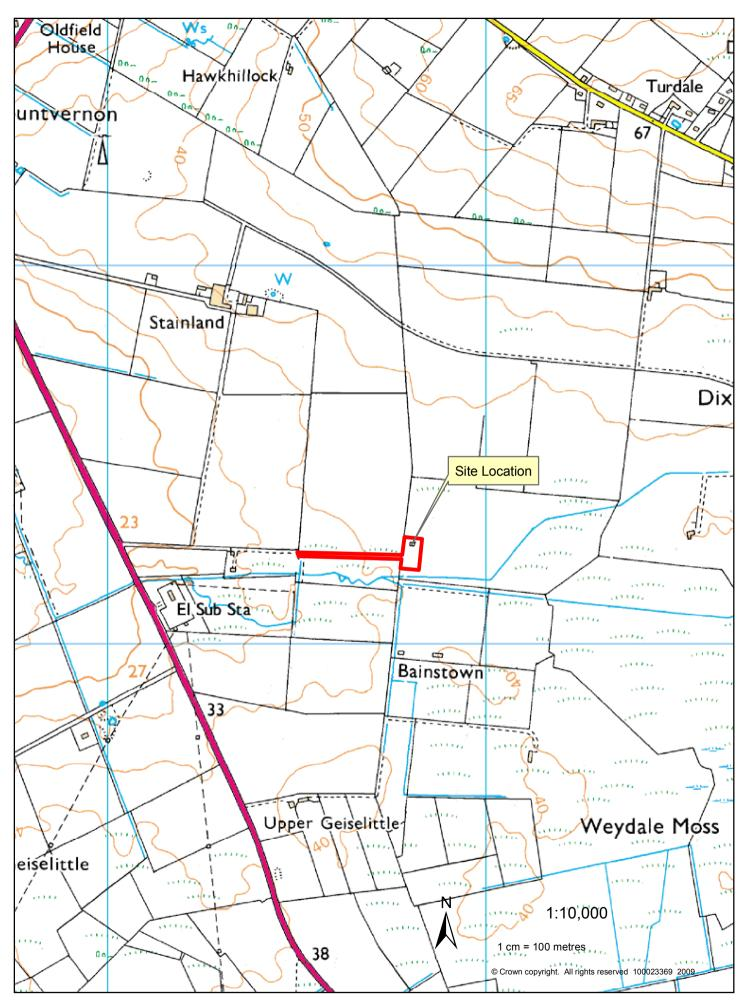
Plan 2 – Site plan

Plan 3 – Elevations of proposed house

Plan 4 – Floor plan and sections of Proposed house

Plan 5 – elevations of renovated croft

Plan 6 – elevations and floor plan of renovated croft



10/00445/FULCA Erection of house with integral garage, installation of septic tank and soakaway. Renovate part of derelict croft house at Bainstown Croft, Stainland, Thurso.

Mr F Bremner 7 Strathmore Place Thurso

NOTES Driveway Constructed from 400mm layer compacted hard-core with 100mm layer top coat scalpings. Waste Drainage 110mm waste pipe fitted to manufacturers instructions and laid to meet part 3.7 of the building standards to discharge into a septic tank, inspection chamber and 57 sq m soakaway to meet Percolation calculations and SEPA requirements. Surface Drainage RWP to discharge into Gully Traps and 110mm drainage pipes laid to manufacturers guidelines. Connecting to 100mm wavincoil pipe 5m from building and to discharge into existing drainage ditch to south west of the site. **Boundary Fences** Post and wire stock proof fencing to be erected to all boundaries of the site. Site Works 1200mm x 900mm concrete slab bin store to be constructed at the rear of the garage. Rotary clothes dryer with manual Rise & Fall to be installed with 900mm wide concrete paved access. Access ramp to meet Part 4.1 of the building standards with automatic illumination. Access Road Inspection chamb Soakaway 57 sq m min 5m from boundary Surface water to discharge into ditch via 100mm wavincoil pipe ARATO O/S Reference Key ND 128-622 GB Grid

15

20

25

L. THAT THE MENTIONED THAT HE THAT I THE STREET, I THE THE SHARE THE SHARE THE MEST ALL THE SHAPE I THE SHAPE AND THE SHAPE THE SHAPE SHAPE SHAPE I

A DESCRIPTION OF THE MARKET TOPOGRAPH AS A DESCRIPTION OF THE MARKET THE MARKET TO A DESCRIPTION OF THE MARKET THE MARKET

A STREET, WAS TIALLED THE PRINCIP MAKENING AND THE PRINCIPLE AND T

And A STATE STATE OF THE STATE

WITH THE PROPERTY OF THE PROPE

IN SECUNDARY AND ADDRESS, MEMBERS IN TAKEN THAT

CHARLE SINCE PROPERTY MAY



ALL ACTIONS, ACCOUNT HIS PROPERTY ALL AMENDMENT execution to COMPLY with his many of the PERSONAL EXECUTION OF ACCOUNT AND THE MANY OF the ACTION OF ACCOUNT AND ACCOUNT AND ACCOUNT AND ACCOUNT AND ACCOUNT AND ACCOUNT AND ACCOUNT ACCOUNT ACCOUNT AND ACCOUNT ACCOUNT AND ACCOUNT A

produced and fine disease. The required control of the control of

ALL WORKS, PAGE STORE TO AN EXPLANATION ACCOUNT MADE STORMAN, COLORS AND COMMON MEDITAL ALL TO COMPUT METITALS AS OF EXCEPTS ATTRIBUTED ACCOUNT.

ALL ACTUSES WITHIN AND AND AND WHOSE TO COMPLY WITH THAT A 2 OF THE WALLESS AND AND AND.

The control of processing a control of the control

ELECTRICAL LEGEND

ELECTRICAL LEGEND

1 GMG SOCKET

2 GMG SOCKET

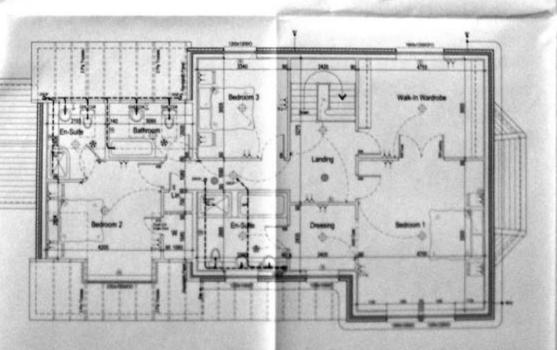
3 GMG SOCKET


4 GMG SOCKET

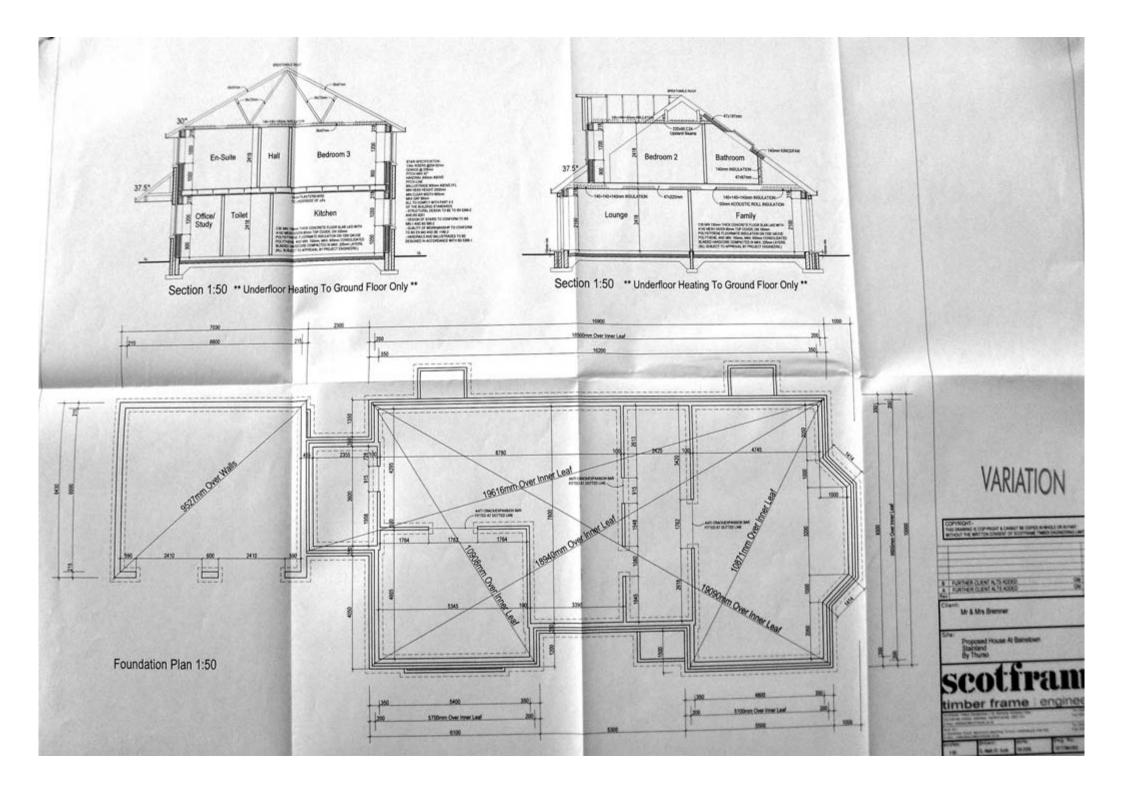
5 GMG SOCKE THE POINT PENDANT LIGHT MAIL LIGHT ACCUSED LIGHT ACCUSED LIGHT MAIL STUP SHOW CONTROL - 00 HONTON TOWN AND A STREET LONG TOWN AND TOWN AND



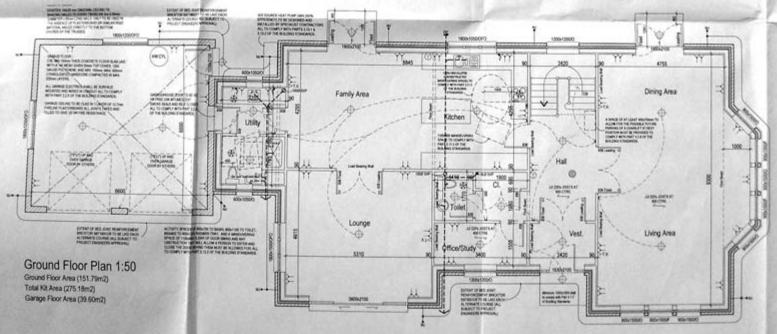
First Floor Plan 1:50 First Floor Area (123.38m2)











2 DPC
LEAST recovery to compay and consent booking and to be full
to a set of the company of the consent booking of the consent of the consen

E SUPERSTRUCTURE

INTERNAL PARTITIONS AND CELLINGS

11. COLD WATER STORAGE

12. DOORS & WINDOWS

12. MECHANICA WHITATON

Whiteholder destroites the provides that is causine of an international patient on the provides that is causine of an international patient on the provides that the provides are not a distinct on the international colors to be international order than the international order to be international order

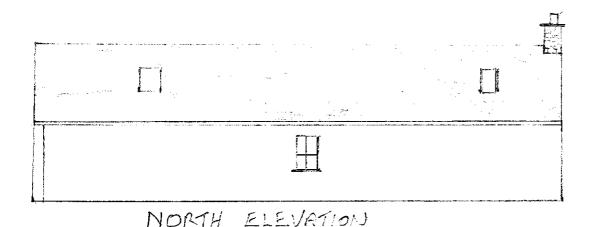
The text of section of the confidence of a section of section of section of the confidence of the conf

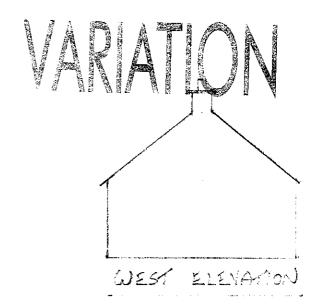
D PUNTHER CLENT ALTS ACKED
C PUNTHER CLENT ALTS TO PICKE ACKED
B PUNTHER CLENT ALTS ACKED
A CLENT ALTSPIL & BW 1940 ACKED

Mr & Mrs Bremner

timber frame engineer

RENOVATED SENSTOWN





KEY SPECIFICATIONS

ROOF: TRADITIONAL NATURAL SLATE (TO MATCH HEW KOUSE)
TIMBER TRUSSES & SARKING BOARDS
VELLUX SKYLIGHTS IN SELAG TRACILLE.

WALLS! EXISTING WALLS TO BE RETAINED & REPLACED WHERE RESULTED WET DOS WARD OF MENTION WILL TO BE WELLED WHERE POSSIBLE. POSSIBLE WET DOSE WARD IN METHOD WILL

FLOOR: CONCRESSE WITH MATURAL STATE OFFICES.

MINDONS: TRADITIONALLY SMALL & MARKAW TO BELLIN CHARACTER CHIMNEYS: LINED WITH ORN PARRIED IN WOODEN UNG STOVE.

SCALE 1:100

RENDURTED KROFT AT SAMSTOWN

