

## North Planning Applications Committee

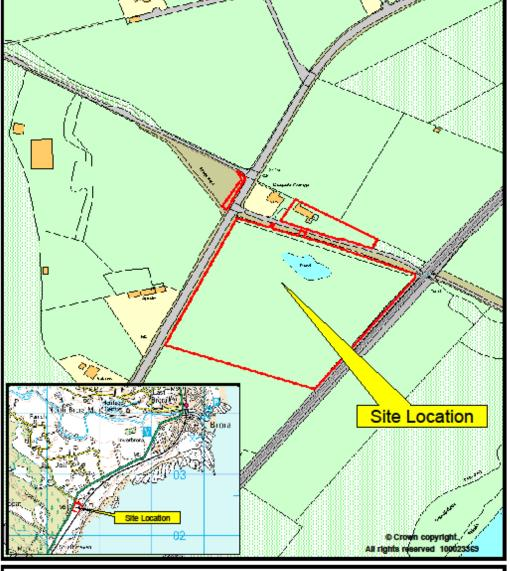
## Comataidh nan Iarrtasan Dealbhaidh a Deas

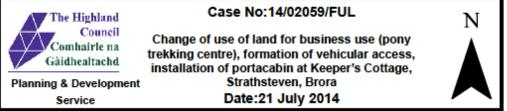


## Item Number 14/02059/FUL

Change of use of land for business use (pony trekking centre), formation of vehicular access, installation of portacabin at Keeper's Cottage Strathsteven Brora





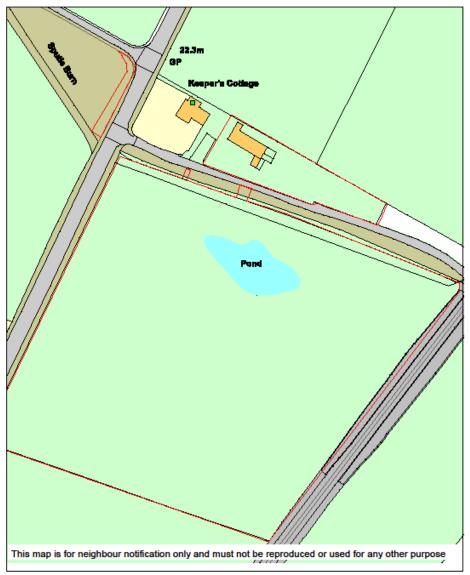




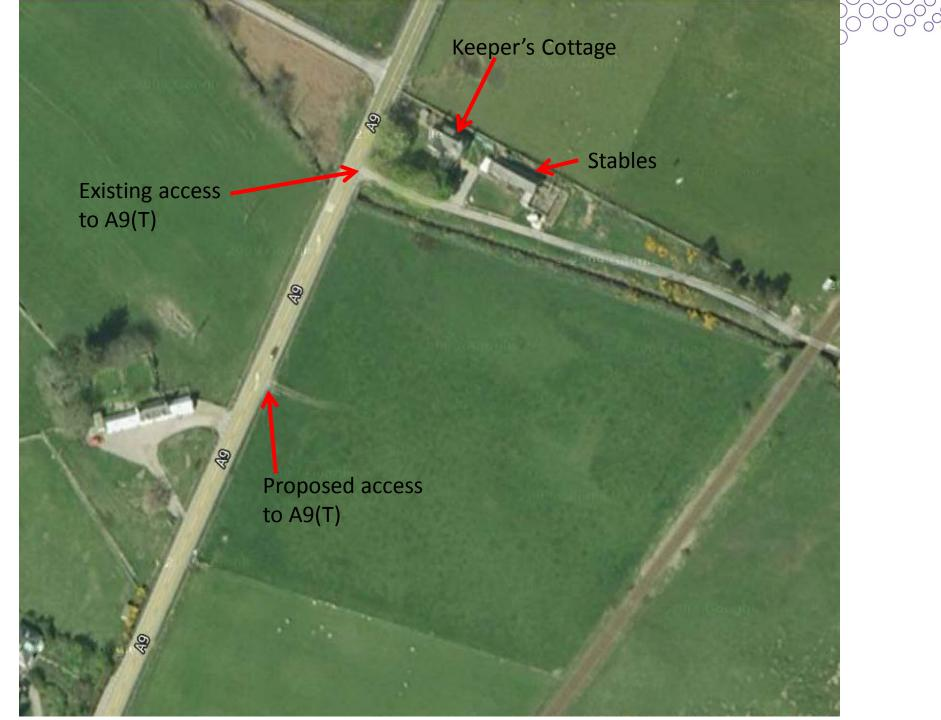
## Highland Council 14/02059/FUL NEIGHBOUR NOTIFICATION

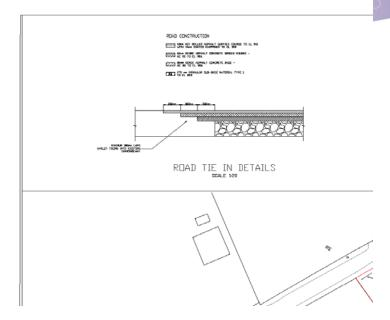


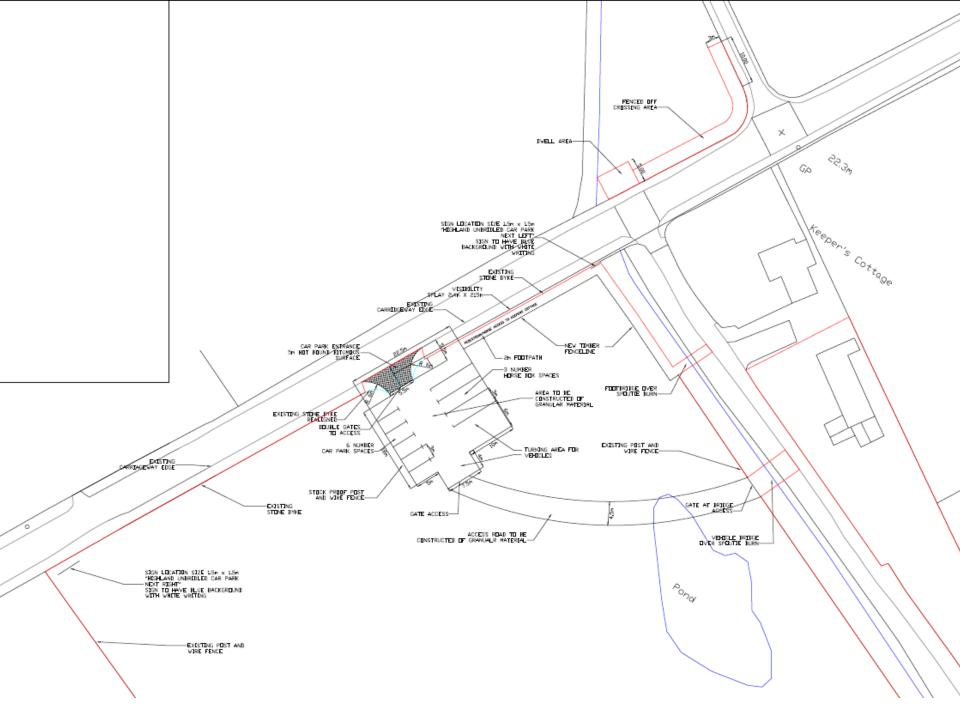
Location Plan showing planning application site



Reproduced by permission of Ordnance Survey on behalf of HMSO. © Crown copyright and database right (2011). All rights reserved. Ordnance Survey Licence number 100023369









A9(T) looking north; stables



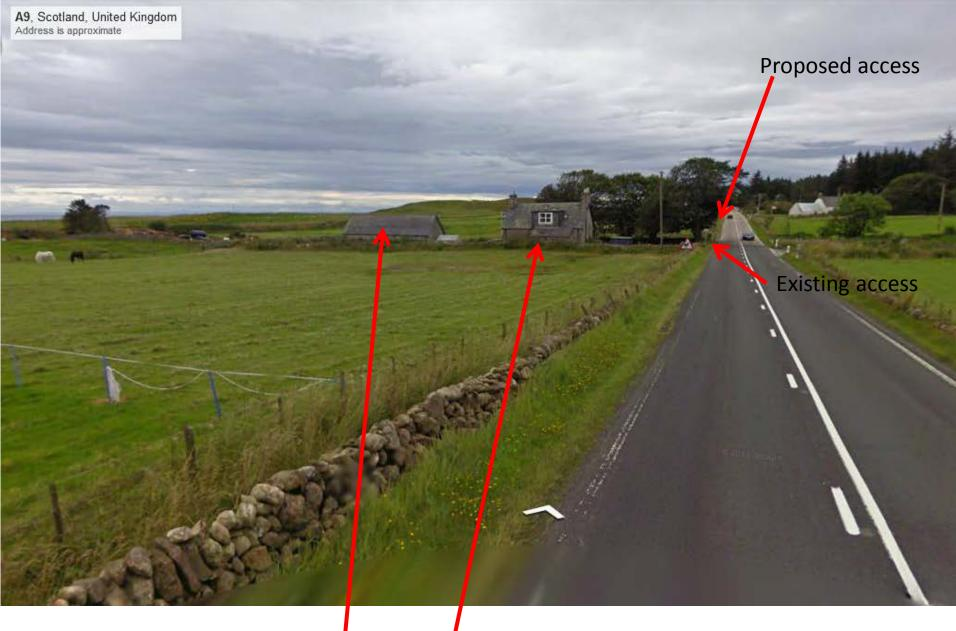
Existing access / A9(T) junction looking north



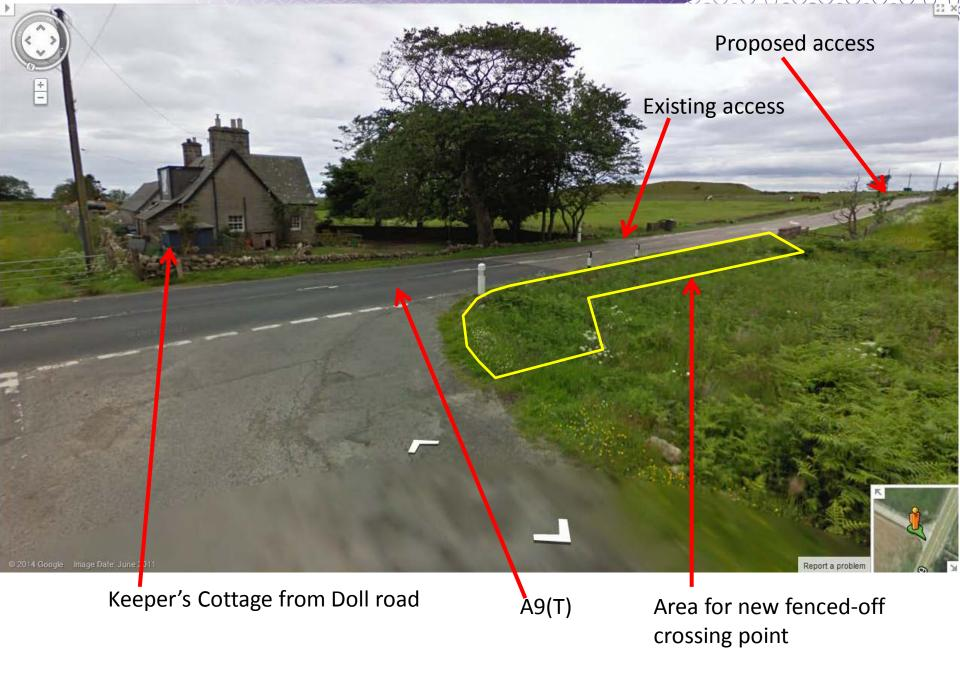
Existing access / A9(T) junction looking south



Existing access / A9(T) junction looking north



A9(T) looking south, stables, Keeper's Cottage









Proposed new access from A9(T) looking north



Proposed new access from A9(T) looking south





