THE HIGHLAND COUNCIL

PLANNING APPLICATIONS COMMITTEE 17 February 2015

14/03662/FUL : Mr D Bentley Land North of 33 Scouriemore Scourie

SUMMARY

Description : Formation of road acces s, construction of detached dwelling and associated services and demolition of existing shed

Recommendation : REFUSE

Ward : 01 - North, West And Central Sutherland

Development category : Local Development

Pre-determination hearing : None

Reason referred to Committee : Request by Ward Members.

1. PROPOSED DEVELOPMENT

- 1.1 The application is in detail for a large 7 bedroom split level 2¹/₂ storey house.
- 1.2 Pre-application enquiry 14/00148/PREAPP Advice giv en that in principle the development of the site could be suppor ted, noting that Permission in Pr inciple (12/02651/PIP) previously gr anted. A design for a site elsewhere on the wes t coast was submitted to illustrate a build ing type with similar materials; however, this was for a 1½ storey house and ther efore different to the house type now submitted.
- 1.3 No existing infrastructure on site
- 1.4 Supporting documents including photographs provided of position of building; photomontage of elevation from pier/north side of Scourie Bay (9 December).
- 1.5 **Variations**: No variations made since application made.

2. SITE DESCRIPTION

2.1 The site is comprised of agricultural ground set out in rigs located on the north side of the single track township road at Scouriemore. The land sits above the village of Scourie, with the site sloping SW to NE towards Sc ourie Bay. The slope is relatively modest at the roads ide, then falls away further into the site. Fr om the beach below the impression is of houses sitting at the top of the rigs.

Agenda Item	5.1
Report No	PLN/004/15

The site is located off a relatively flat section of road, although to the south the road turns steeply up the hill. The forward visi bility from the proposed access point is reduced due to the horizontal and vertical alignment; however due to the site being almost at the end of the public road and the tight and steep bends before the site access to the south, the vehicle speeds ar e low at this point, wit h an estimated typical speed of around 10mph.

There is a scatter of housing at Scourie more. The immediately neighbouring properties are on the north si de of the road; with a clus ter around the road end to the northwest. The house types are varied with a mix of tradi tional form older properties, with various degrees of modern alterations and extensions; and also newer post 1970-kit type houses. The houses are generally s ingle or $1\frac{1}{2}$ storey with white walls and dar k roof profile; and most are sunk into the landsc ape to reduce their profile and exposure to the wind.

3. PLANNING HISTORY

- 12/02651/PIP Erection of house, access and domestic wastewater system. Granted 02.11.2012. The conditions require that the house should be single or 1½ storey; the roof be finished in na tural slate; the walls finished in a white/off-white dash render /smooth coursed cement /natural stone finish; windows shall have a strong vertical em phasis; and that the house shall be of a predominantly rectangular plan form with traditional gable ends with the principal elevation facing the public road.
 - 14/00148/PREAPP (26.02.2014) Road a ccess with combined residential and B & B house comprising 4 bedrooms residential and 4 bedrooms B & B. Agricultural shed to be constructed on adjacent croft land

4. PUBLIC PARTICIPATION

4.1 Advertised : Neighbours. Expiry 05.12.2014 Representation deadline : 05.12.2014

Timeous representations :6 (including Scourie and District Community Council)Late representations :0

- 4.2 **Materia**l considerations raised are summarised as follows:
 - None
- 4.3 All letters of representation are available for inspection via the Council's e-planning portal which can be accessed through the internet www.wam.highland.gov.uk/wam. Access to computers can be made avai lable via Plan ning and Development Service offices.

5. CONSULTATIONS

5.1 **Crofting Commission** : No spe cific comments in relation to this proposal on this site. Comments relate to the 'Crofting Commission General Policy Response for Planning Consulations'.

6. DEVELOPMENT PLAN

The following policies are relevant to the assessment of the application

6.1 Highland-Wide Local Development Plan 2012

- 28 Sustainable Design
- 29 Design Quality & Place-making
- 34 Settlement Development Areas
- 36 Development in the Wider Countryside
- 47 Safeguarding Inbye/Apportioned Croftland
- 57 Natural, Built & Cultural Heritage
- 65 Waste Water Treatment
- 66 Surface Water Drainage

6.2 Sutherland Local Plan (2007) (as continued in force, April 2012)

1 Settlement Development Area

7. OTHER MATERIAL CONSIDERATIONS

7.1 Highland Council Supplementary Planning Policy Guidance

• Housing in the Countryside and Siting and Design

7.2 Scottish Government Planning Policy and Guidance

8. PLANNING APPRAISAL

- 8.1 Section 25 of the Town and Count ry Planning (Scotland) Act 1997 requires planning applications to be det ermined in accordance with the development plan unless material considerations indicate otherwise.
- 8.2 This means that the application requires to be asse ssed against all policies of the Development Plan relevant to the application, all national and local policy guidance and all other material considerations relevant to the application.

8.3 Development Plan Policy Assessment

The principle of a house on the site has been established as outlined in section 3.1. When permission was granted the c onditions sought to ensure that the proposed house would have a traditional form and mass specifying a 40 to 45 degree pitch slate r oof; single to $1\frac{1}{2}$ st oreys; rectangular gable ends; cross sections of building and site relative to easily identifiable datum point; 60m visibility splay.

Regrettably the current proposal is markedly different from what was set out in the permission in principle and has to be assessed as a stand alone application. It is for a very large and subst antial house on an L-plan form. The house will be a large split leve I $1\frac{1}{2}$ storey on one side and $2\frac{1}{2}$ storey on the other. The inside-corner of the L-plan f aces to the south towards the Scouriemore road, with the long sides facing no rthwest and northeast. From the Scouriemor e road and north west the building has a $1\frac{1}{2}$ storey form, with the upper floor being within the roof space with lighting by rooflights. To the no rtheast the building is very different, as it uses the change in levels on the site to gain an extra lower floor, therefore the building has t he elevational form of a $2\frac{1}{2}$ storey house. The roof space uses traditional dormers rather than r ooflights. There is also a protruding gable at the northern end with a large area of glazi ng, which sits awkwardly with the rest of the house. The building does therefore appear to have a significant bulk and mass from the northeast elevation (which is what would be seen from S courie Bay and the beach below) whic h is exac erbated by the scale and des ign of the large gabled protrusion. Accordingly, the building would appear to be significantly bigger than the other houses in the immediate area which are much lower profile. The accommodation within the house would include 8 bedrooms:

- Lower ground floor 4 bedrooms with en-suites rectangular plan
- First floor living room, kitchen, utility and reception space L-plan
- Second floor 4 bedrooms, one bathroom L-plan

The external finishes are a natural slate roof and harling and stone to the walls.

To the northeast of the house and downhill from it would be the septic tank and land soakaway. Per colation tests have been undertaken by the agent with a resultant vP of 45. It was noted on the test results that a sewage treatment plant would improve the quality of the effluent and enable a smaller soakaway area.

The accommodation (total of 8 bedrooms, wit h en-suite facilities for four on the lower ground floor) s uggests that the 'hous e' is dual function as a private house, but also as a B&B / guest-house. Whilst the concept of a 'guest house' is generally considered to be supportable at this lo cation, it should be noted that in planning terms, such a use (a B&B / guest house) does not fall within the use (Class 9) of a house, but instead falls with a hotels and hos tels use (Class 7) of the Town and Country Planning (Use Classes) (Scotland) Order 1997.

The Agent has been advised of this and t he fact that if the developer were successful in gaining plann ing permission for the propos al as submitted, then a further planning per mission would be required in order to run the private house (Class 9) as a B&B / guest-house (Class 7). It has already been suggested to the Agent that the current applic ation for a house (Class 5) be withdrawn and resubmitted on this bas is – that is as a B&B / guest-house (Class 7). However, the Applicant has indicated that they wish that the application as submitted for a house (Class 9) is considered as a B&B / guest to be withdrawn and resubmitted as a B&B / guest to be withdrawn and resubmitted, and accordingly the application can only be considered on the basis of a house (Class 9).

Planning assessment

The principle of a house in this loc ation has been accepted by virtue of the previous permission (12/02651/PIP). The positioning of the building generally fits with the existing pattern of housing at Scour iemore in terms of set back from the public road and als o with regards to its relationship to other houses and the normally expected standards of separation. Access f rom the public road c an be successfully achieved with the sight lines of 90m. Notwithstanding this, the house would be set back at least 13m from the public road and downslope from it.

The neighbouring pr operties to the NW and SE are $1\frac{1}{2}$ and single s torey respectively. From the ENE on the pi er road and the campsite, the existing housing line has a gap in it – the proposed house s ite. The land to the SW of the house site rises to a rocky outcrop. It is considered that the development of the site will have a localised impact on the existing outlook from the houses to the NW of the site at Scouriemore, partially impairing some of their view of the village – the main impact is considered to be on the neighbouring property 'Wallis Cottage' to the NW.

Whilst the principle of a hous e has been granted through the permis sion in principle (12/02651/PIP), the **design which is now proposed is not considered to be acceptable** for the site in terms of its design, massing and scale, particularly when viewed from the NE from Scourie Bay, the village and pier. The house would have a $2\frac{1}{2}$ storey form and therefore differ markedly from that of any other house in the immediate area; and it would introduc e a different building massing to the established character of housing at Scourie more, to its detriment. The scale and massing is exacerbated on this elevation by the $2\frac{1}{2}$ storey protruding gabled extension.

With respect to the **Scourie village Settlement Development Area (SDA) (Policy 1) of the Sutherland Local Plan**, the site lies across t he boundary of the SD A allocation. Within the SDA, development proposals, including housing, are considered to be generally acce ptable, subject to specific details relating to their siting, design and amenity iss ues. The land to t he northeast of the planning application site – downhill of it and towards Scourie Bay – is outwith the SDA. This croft land helps to provide the setting for and character to the SDA.

In relation to the **Highland Wide Local Development Plan**:

- policy 28 (Sustainable Design), it is considered that the proposal would have a significantly detrimental impact on individual and community residential amenity as by its form and massing it does not demonstrate sensitive siting and design in keeping with the established local character
- policy 36 (Development in the Wider Countryside), it is considered that the proposal is not acceptable in terms of its siting and design due to its form and massing; nor is it compatible with the existing landscape character which is of single to 1¹/₂ storey form houses sunk into the landscape.

Accordingly, the proposal is not considered to accord with the Development Plan.

8.4 Material Considerations

None

8.5 **Other Considerations – not material**

The letters received were supportive and sought to emphasise the :

- fragile economy
- shortage of B&B accommodation in the area
- local school would be supported by the development
- employment opportunities created

8.6 Matters to be secured by Section 75 Agreement

None

9. CONCLUSION

9.1 The principle of a house in this locati on is acceptable as has been ev idenced by the granting of planning permission in principle previously. Likewise the associated social benefits in suppor ting the local sc hool and tourism accommodation are recognised. However it is the desi gn scale and massing of the proposed hous e which is c onsidered in appropriate and pr ecludes officer support. A revised scheme for a more appropriately scaled house would be encouraged for which it hoped officer support could be offered. Al I relevant matters have been take n into account when appraising this a pplication. It is considered that the propose al does not accord with the principl es and policies contained within the Development Plan and is unacceptable in terms of applicable material considerations.

It is recommended that permission be refused.

10. RECOMMENDATION

Action required before decision issued

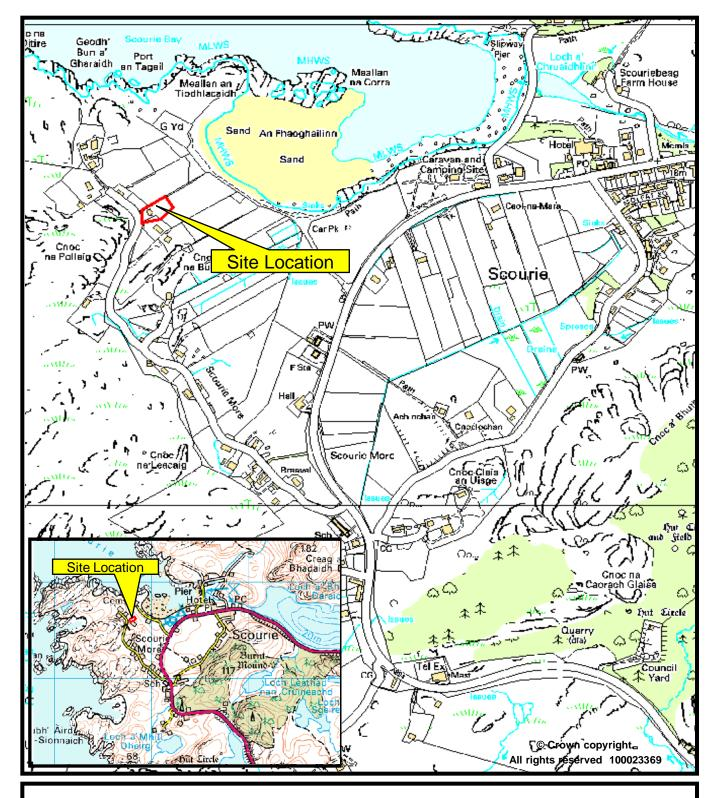
Notification to Scottish MinistersnReferral to Ward MembersYReason : Delegated refusalNotification to Historic ScotlandnConclusion of Section 75 AgreementnRevocation of previous permissionn

Subject to the above, it is recommended the applic ation be **REFUSED** for the following reasons:

- 1. The proposal does not accord with the Highland Wide Local Development Plan policy 28 (Sustainable Design), as it is considered that the proposal would have a significantly detrimental impact on individual and community residential amenity as by its scale, form and massing it does not de monstrate sensitive siting and design in keeping with the established local character.
- 2. The proposal does not accord with the Highland Wide Local Development Plan policy 36 (Development in the Wider Countryside), as it is considered that the proposal is not acceptable in terms of its siting and design due to its scale, form and massing; nor is it compatible with the existing landscape character which is of single to 1½ storey form houses sunk into the landscape.

SIGNATURE

Signature:	Dafydd Jones						
Designation:	Area Planning Manager (North)						
Author:	Bob Robertson						
Background Papers:	Documents referred to in report and in case file.						
Relevant Plans:							
Plan 1 - Site Layout P	lan S1.14.06						
Plan 3 - Section Plan	S.1.14.07						
Plan 4 - Floor Plan S.	1.14.1B						
Plan 5 - First Floor Pla	an S.1.14.2D						
Plan 6 - Floor PlanS.1.14.3 B							
Plan 7 - Elevation Plan S.1.14.4							
Plan 8 - Elevation Plan S.1.14.5							



Case No: 14/03662/FUL

Formation of road access, construction of detached dwelling and associated services and demolition of existing shed at Land North of 33 Scouriemore, Scourie.

Date: 27th January 2015



Development & Infrastructure

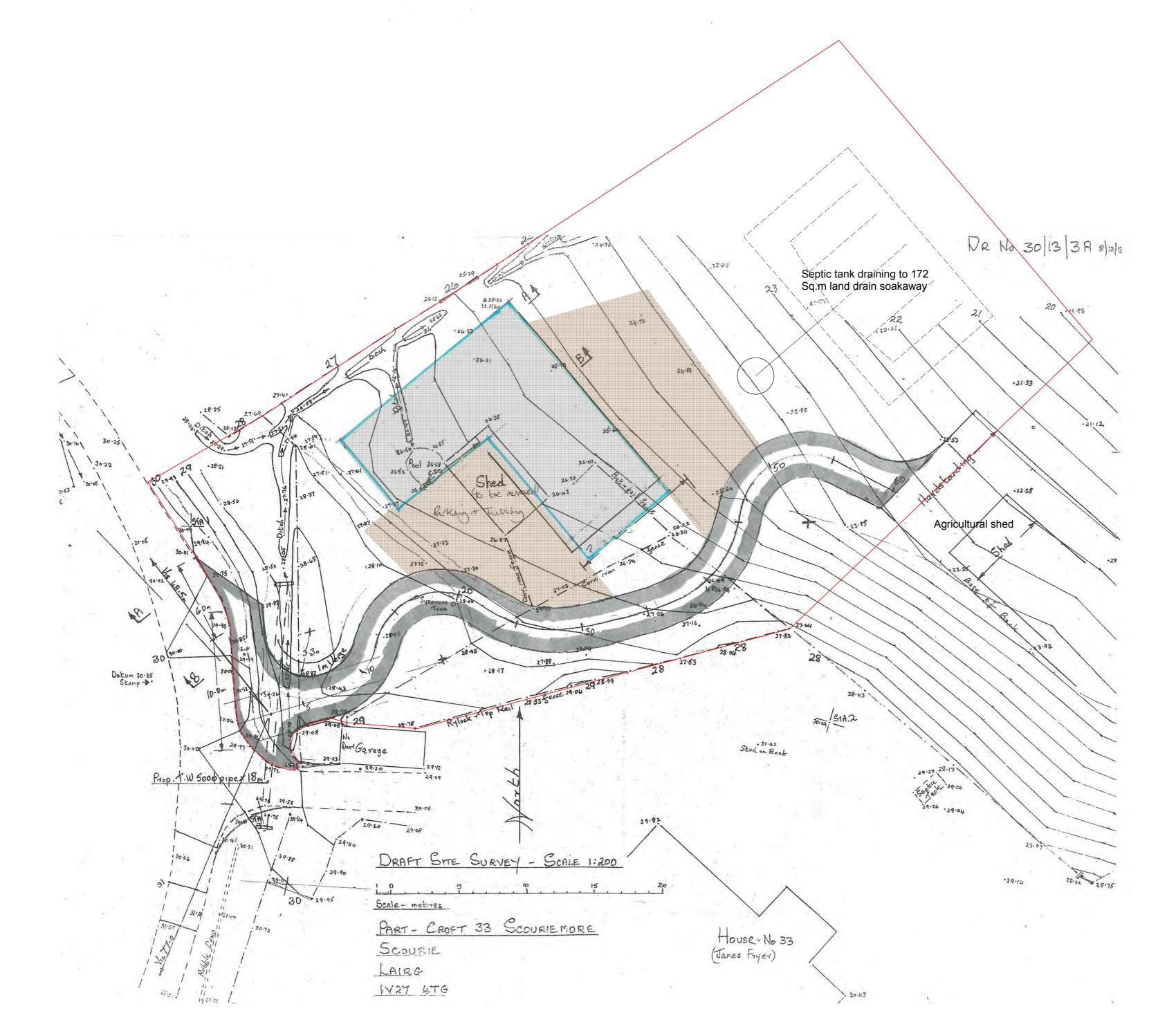
Gàidhealtachd

The Highland

Comhairle na

Council

Service



NOTES

- 1. WRITTEN SIZES TAKE PREFERENCE OVER SCALED SIZES
- 2. LARGE SCALE DETAILS TAKE PREFERENCE OVER SMALL SCALE
- 3. ALL DIMENSIONS TO BE CHECKED ON SITE
- 4. ANY DISCREPANCIES IN DRAWINGS TO BE REFERRED TO THIS OFFICE FOR DECISION

REVISIONS

REVIS			1
rev	date	initial	detail

matheson mackenzie ross

ARCHITECTS ROYAL BANK BUILDINGS HIGH STREET DINGWALL ROSS & CROMARTY IV15 9HA TEL 01349 863352 FAX 01349 865746

TEL 01349 003332 FAX 01349 003740


Hugh M. Ross, DipArch, RIBA, FRIAS, Ma.P.S. Neil H Ross, DipArch, RIBA, ARIAS. **www.mmross.co.uk**

project

Proposed house at 33 Scouriemore Scourie

drawing Site Plan

scale 1:200	A2	date Sept 2014				
drawn _{NHR}		status	for approval			
drg no S1.14.06	rev					



NOTES

- 1. WRITTEN SIZES TAKE PREFERENCE OVER SCALED SIZES
- 2. LARGE SCALE DETAILS TAKE PREFERENCE OVER SMALL SCALE
- 3. ALL DIMENSIONS TO BE CHECKED ON SITE
- 4. ANY DISCREPANCIES IN DRAWINGS TO BE REFERRED TO THIS OFFICE FOR DECISION

REVISIONS

REVIS			1
rev	date	initial	detail

matheson mackenzie ross

ARCHITECTS ROYAL BANK BUILDINGS HIGH STREET DINGWALL ROSS & CROMARTY IV15 9HA TEL 01349 863352 FAX 01349 865746

TEL 01349 003332 FAX 01349 003740

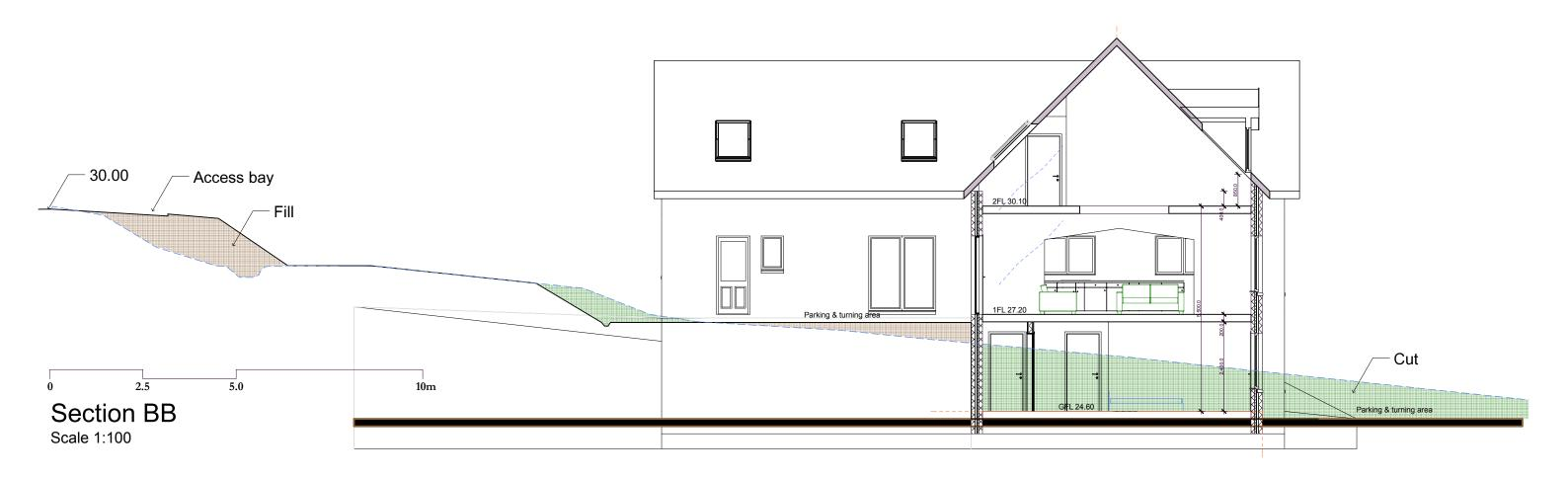
Hugh M. Ross, DipArch, RIBA, FRIAS, Ma.P.S. Neil H Ross, DipArch, RIBA, ARIAS. **www.mmross.co.uk**

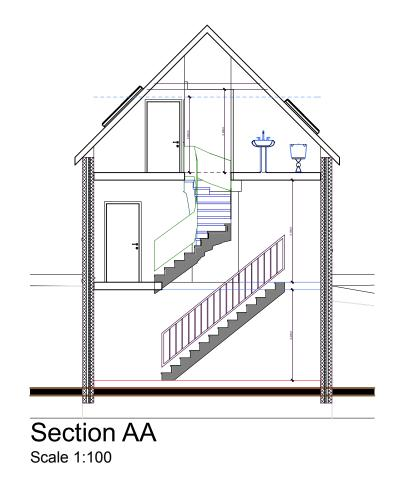
project

Proposed house at 33 Scouriemore Scourie

drawing Site Plan

scale 1:200	A2	date Sept 2014				
drawn _{NHR}		status	for approval			
drg no S1.14.06	rev					





REVISIONS								
rev	date	initial	detail					

matheson mackenzie ross

ARCHITECTS ROYAL BANK BUILDINGS HIGH STREET DINGWALL ROSS & COMMARTY IV15 9HA TEL 01349 863352 FAX 01349 865746

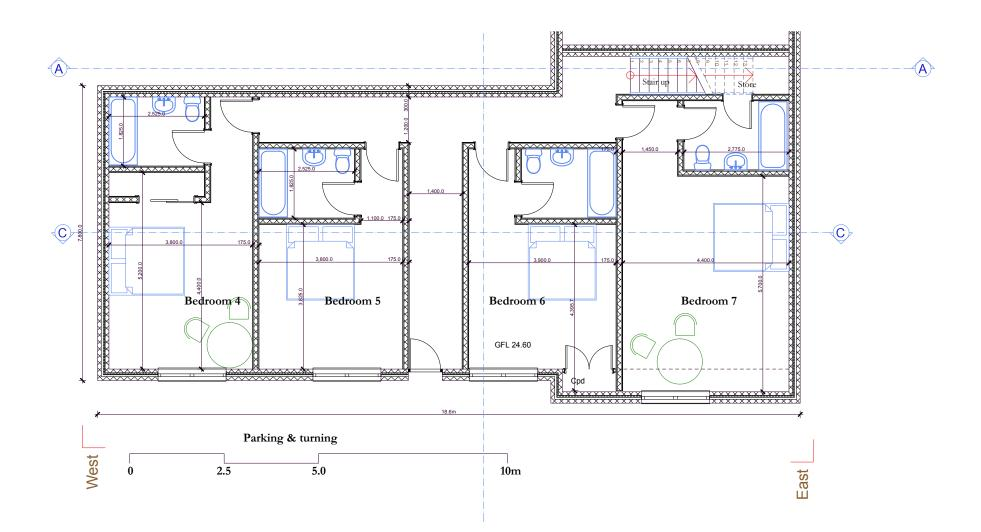
Neil H Ross DipArch RIBA RIAS www.mmross.co.uk

project

Proposed house at 33 Scouriemore Scourie

drawing Section AA & BB

scale 1:100	A3	date		Se	pt 2	201	4	
drawn NHR		statu	S	for a	ippro	val		
drg no S1.14.07	rev							



Lower Floor Plan Scale 1:100

REVISIONS rev date initial detail _______ _______ _______ _______ _______ _______ _______ ________ ________ ________ _________ _________

matheson mackenzie ross

ARCHITECTS ROYAL BANK BUILDINGS HIGH 5TREET DINGWALL ROSS & CROMARTY IV15 9HA TEL 01349 863352 FAX 01349 865746

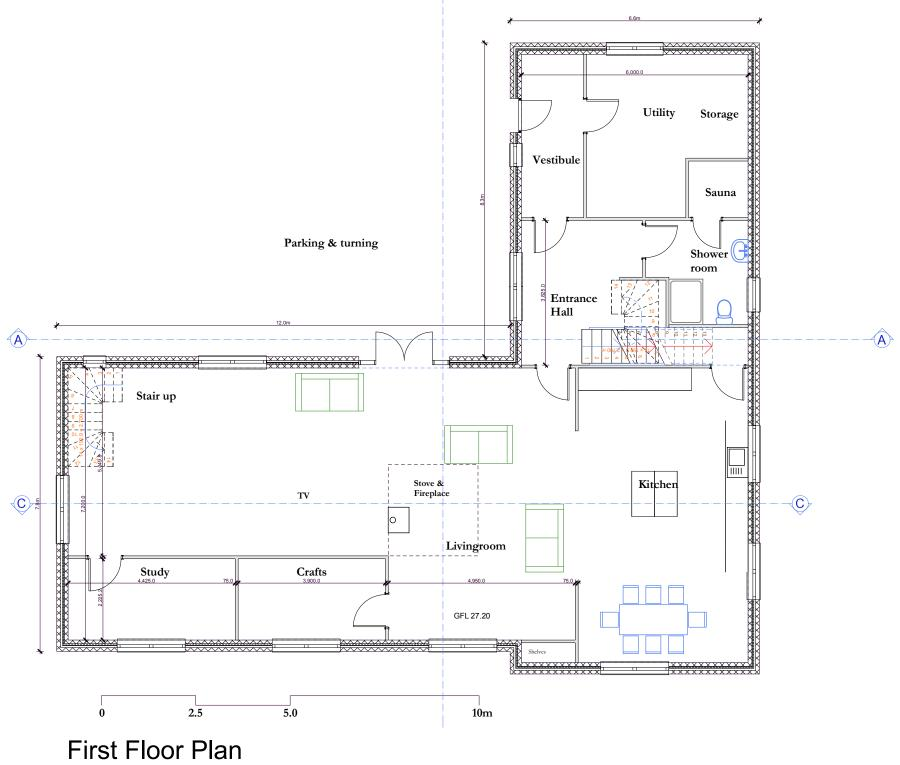
Neil H Ross DipArch RIBA RIAS www.mmross.co.uk

project

Proposed house at 33 Scouriemore Scourie

drawing Proposed Lower Floor Plan

scale	A3	d	ate)	Se	pt 2	201	4	
drawn NHR		st	tatı	JS	for a	ippro	val		
drg no S1.14.01	rev	в							



Scale 1:100

matheson mackenzie ross

ARCHITECTS ROYAL BANK BUILDINGS HIGH 5TREET DINGWALL ROSS & CROMARTY IV15 9HA TEL 01349 863352 FAX 01349 865746

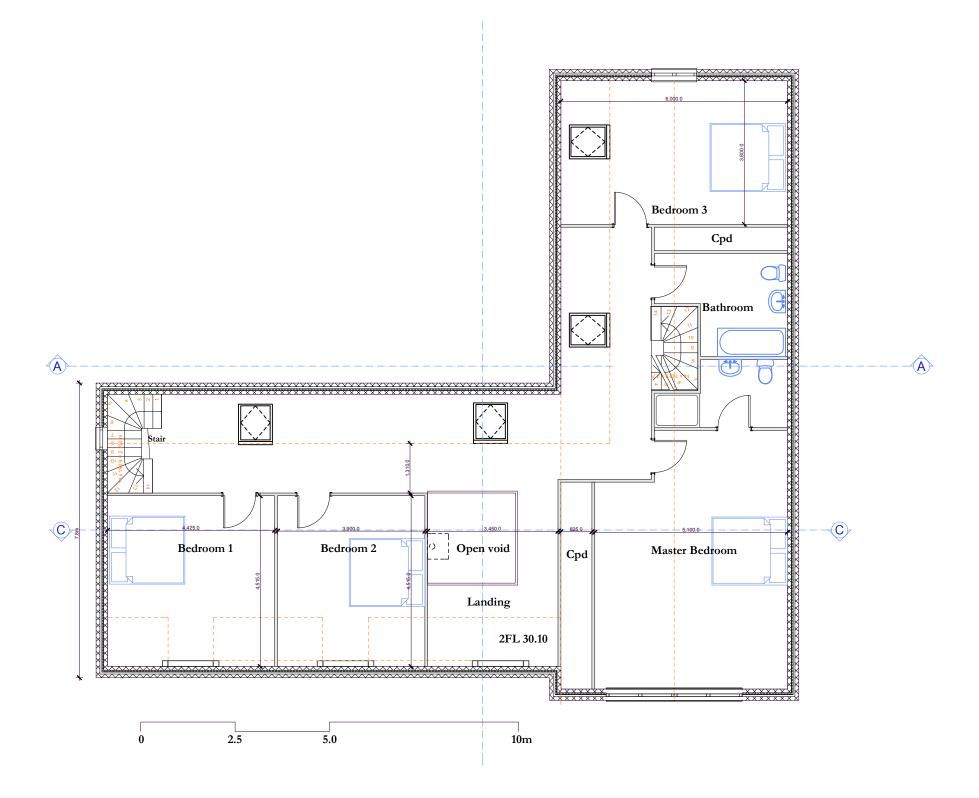
Neil H Ross DipArch RIBA RIAS www.mmross.co.uk

project

Proposed house at 33 Scouriemore Scourie

drawing Proposed First Floor Plan

scale	A3	date)	Se	pt 2	201	4	
drawn _{NHR}		stati	us	for a	appro	val		
drg no S1.14.02	rev	D						



Attic Floor Plan Scale 1:100

matheson mackenzie ross

ARCHITECTS ROYAL BANK BUILDINGS HIGH STREET DINGWALL ROSS & CROMARTY IV15 9HA TEL 01349 863352 FAX 01349 865746

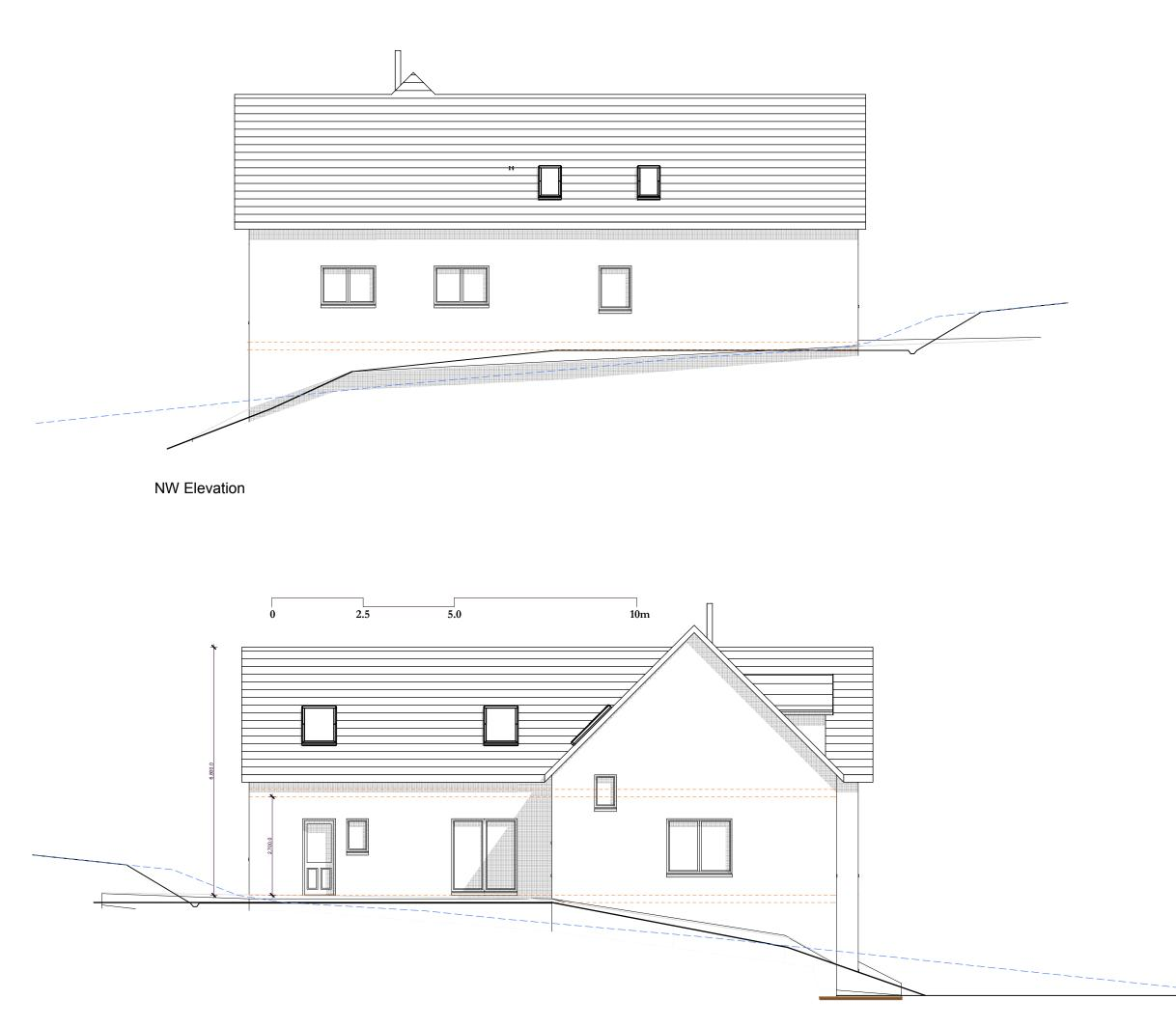
Neil H Ross DipArch RIBA RIAS www.mmross.co.uk

project

Proposed house at 33 Scouriemore Scourie

drawing Proposed Attic Floor Plan

scale	A3	d	ate)	Se	pt 2	201	4	
drawn _{NHR}		S	tatı	JS	for a	appro	val		
drg no S1.14.03	rev	в							



External Finishes: Harling & stone to walls Natural slate roofing

REVISI	REVISIONS								
rev	date	initial	detail						

matheson mackenzie ross

ARCHITECTS ROYAL BANK BUILDINGS HIGH STREET DINGWALL ROSS & COMMARTY IV15 9HA TEL 01349 863352 FAX 01349 865746

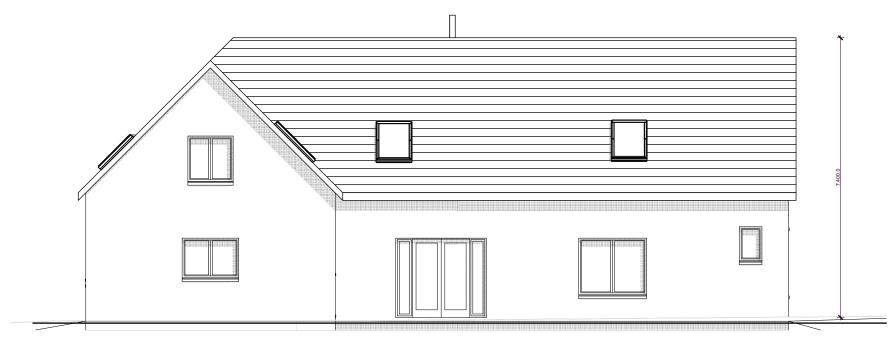
Neil H Ross DipArch RIBA RIAS www.mmross.co.uk

project

Proposed house at 33 Scouriemore Scourie

drawing Proposed NW & SE Elevations

	scale	1:100	A3	d	late)	Se	pt 2	201	4		
	drawn	NHR		status			for approval					
-	drg no S1.14	4.04	rev									



SW Elevation



NE Elevation

REVISIONS rev date initial detail

matheson mackenzie ross

ARCHITECTS ROYAL BANK BUILDINGS HIGH STREET DINGWALL ROSS & CROMARTY IV15 9HA TEL 01349 863352 FAX 01349 865746

Neil H Ross DipArch RIBA RIAS www.mmross.co.uk

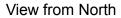
project

Proposed house at 33 Scouriemore Scourie

drawing Proposed NE & SW Elevations

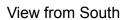
scale 1:100	A3	date			Se	pt 2	4				
drawn _{NHR}			status			for approval					
drg no S1.14.05	rev										





View from West







11

View from East



REVISIONS						
rev	date	initial	detail			

matheson mackenzie ross

ARCHITECTS ROYAL BANK BUILDINGS HIGH STREET DINGWALL ROSS & COMMARTY IV15 9HA TEL 01349 863352 FAX 01349 865746

Neil H Ross DipArch RIBA RIAS www.mmross.co.uk

project

Proposed house at 33 Scouriemore Scourie

drawing 3D views											
scale	A3	date		•	Sept 2014						
drawn _{NHR}	S	tatı	JS	for a	ippro	val					
drg no S1,14,09	rev										
51.14.09											

