Agenda Item	3.4
Report No	PLS/015/19

HIGHLAND COUNCIL

Committee: South Planning Applications Committee

Date: 20 February 2019

Report Title: 18/03024/FUL: Dickins Hydro Resources Ltd

Land 240m north west of Schoolhouse Cottage Bothy, Glen Etive (Allt

nan Gaoirean)

Report By: Area Planning Manager – South

Purpose/Executive Summary

Description: Installation of (980kW) run-of-river hydropower system, associated

works (Allt nan Gaoirean)

Ward: 21 – Fort William and Ardnamurchan

Development category: Local

Reason referred to Committee: Number of objections

All relevant matters have been taken into account when appraising this application. It is considered that the proposal accords with the principles and policies contained within the Development Plan and is acceptable in terms of all other applicable material considerations.

Recommendation

Members are asked to agree the recommendation to **Grant** planning permission as set out in section 11 of the report.

1. PROPOSED DEVELOPMENT

- 1.1 It is proposed to construct a run of river hydro electric scheme with a generating capacity of up to 980kW on the Allt nan Gaoirean in Glen Etive. The scheme is one of seven schemes proposed within Glen Etive.
- 1.2 The scheme proposes two intakes, with a buried penstock (enclosed pipe) extending to a powerhouse housing the turbine and an outfall back into the river beyond. There is a main and a secondary intake. The main intake is an in-river concrete structure extending 19m in total, with the intake screen of 6.5m. The secondary intake is 2.95m overall. Both are located 191m AOD. There is 2340m overall of buried penstock 2320m at 630mm diameter (main intake) and 20m at 200mm diameter (secondary intake). The overall construction corridor is 20 metres, with 10m allocated to the penstock.
- 1.3 A temporary construction track is to be formed from the existing forestry track to the intakes (approximately 0.2km). The powerhouse is to be accessed off the public road, close to the existing cluster of properties south of Invercharnan.
- 1.4 The powerhouse is set back from the road, adjacent to the north bank of Allt nan Gaoirean, on an area of land that drops down towards the watercourse. The powerhouse is approximately 230m from the nearest residential property. The proposed power house is a rectangular building measuring 11.4m long x 9m wide (with a 3m x 4m lean-to section) with a pitched roof. The building is 6.5m high to the ridge. The building is to be finished in vertical larch cladding with natural stone facing on the north west and south west elevations, and has slate grey profiled metal sheeting on the roof.
- 1.5 Although the powerhouse will be accessed from the public road, the hydro scheme itself will be accessed from an existing forestry road, the entrance to which is just north of Invercharnan.
- 1.6 Construction equipment and materials will be delivered to the existing jetty via a temporary floating pier and materials transported to the site via the existing private track from the jetty to the existing forestry track just west of the end of the public road. The forestry track continues from this point and exits at Invercharnan. The section from the jetty to the first forestry access is a Core Path
- 1.7 The scheme will require connection to the National Grid to export electricity. The applicant has confirmed it is intended to use the existing overhead line which runs through the Glen to serve the development and has advised this would require to be upgraded to accommodate a new 3 wire grid connection. The upgrading of the existing overhead line would be determined under Section 37 of the Electricity Act, not under the planning application. The Council would be a consultee on a Section 37 application, not the determining authority. A Section 37 application would be determined by Scottish Ministers. The Council has not yet been consulted on a Section 37 application.
- 1.8 Pre Application Consultation: None

- 1.9 Supporting Information: Environmental Impact Assessment Report (EIAR) and associated survey work, Supplement to EIAR, Construction Management Plan including works schedule, Access Management Plan, Traffic Management Plan.
- 1.10 Variations: Reduced width of reinstated track

2. SITE DESCRIPTION

- 2.1 The proposed hydro scheme is located on the north western side of the public road, within Glen Etive forest. Much of the commercial forestry has recently been felled.
- 2.2 Construction equipment and materials will be brought to the site from the jetty end of the existing forestry track and construction workers will access the site from the Invercharnan end of the forestry track. This overall track will be used for construction traffic. From the Invercharnan end, the forestry track leaves the public road and passes an existing quarry before gently gaining height along the track as it runs parallel to the public road. The track then turns west, around the forestry plantation, heading up hill. At this point the penstock passes the track and heads down to the powerhouse. Continuing uphill, the penstock will be located adjacent to the existing forestry track until the existing track bears north. Here the penstock deviates from the track, running through an area of felled forestry below the track. picking up a secondary intake before reaching the main intake in the Allt nan Gaoirean. The intake point is with steep sided river section, with existing forestry on each side. Just before the end of the existing forestry track a temporary access track (approx. 0.2km) is to be formed to access the intake through an area of felled forestry. Following construction of the intake the new section of construction track will be reinstated to a 1.5m ATV track with green central strip. During construction the penstock will be reinstated as work proceeds, ie. only 100m of penstock trench open at a time and closed again within 7 days.

3. PLANNING HISTORY

Application is one of seven proposed hydro schemes within Glen Etive

3.1	No decision	18/02738/FUL, Allt Charnan (up to 1,035kW)	Under consideration
3.2	No decision	18/02739/FUL, Allt Ceitlein (up to 810kW)	Under consideration
3.3	29 Nov 2018	18/02740/FUL, Allt Fhaolain (up to 586kW)	Withdrawn
3.4	30 Nov 2018	18/02741/FUL, Allt Mheuran (up to 1,540kW)	Withdrawn
3.5	No decision	18/02742/FUL, Allt Chaorainn (up to 1,640kW)	Under consideration
3.6	No decision	18/03024/FUL, Allt nan Gaoirean (up to 980kW)	Under consideration

3.7	No decision	18/03026/FUL, Allt Bhiorain (up to 715kW)	Under consideration
3.8	No decision	18/05439/FUL, Allt Fhaolain (up to 425kW)	Under consideration
3.9	No decision	18/05440/FUL, Allt Mheuran (up to 885kW)	Under Consideration

4. PUBLIC PARTICIPATION

4.1 Advertised: Oban Times and Edinburgh Gazette as EIA development

Date Advertised: 6 & 7 December 2018 and 12 & 13 July 2018

Representation deadline: Overall 6 January 2019

Timeous representations: 31

Late representations:

- 4.2 Material considerations raised are summarised as follows:
 - 1. Affect the character and ecosystem of the river and its flow
 - 2. Impacts from construction traffic
 - Environmental damage from construction works
 - 4. Impact of generators on resident species
 - 5. Detrimental impact on recreational users during construction and post construction
 - 6. Dramatic and long term effect on character of the area
 - 7. Cumulative impact all seven application should be considered together
 - 8. Impact on tourism
 - 9. Impact on Wild Land
 - 10. Impact on National Scenic Area
 - 11. Impact on Nationally significant Glen
 - 12. Disagreement with SNH's assessment/consultation response
 - 13. Noise and disturbance will affect character of the Glen
 - 14. Impact on amenity of visitors
 - 15. Glen Etive road not suitable for construction traffic
 - 16. Impact on ecology and protected species
 - 17. Energy benefits do not outweigh the environmental impacts
 - 18. Limited employment benefits
 - 19. Important Glen that should be left unspoiled for future generations
 - 20. Support for development of hydro electric power
 - 21. Contrary to national and local planning policy
 - 22. Impact on landscape and heritage assets
 - 23. Impact on peat and soils
 - 24. Impact on public access and transport network
 - 25. Impact on geodiversity

- 26. Impact on water environment
- 27. Impact on amenity
- 28. Impact on health and wellbeing as a result of impact on natural environment
- 29. Inappropriate design of powerhouses- not 'Scottish bothies' as referred to
- 30. Visual impact of tracks, intakes, powerhouses and deficient restoration reference to other schemes in Highland and other parts of Scotland
- 31. Net contribution to carbon emissions not properly evaluated
- 32. Power generated is insignificant in UK context
- 33. Scottish Planning Policy and its administering inadequate for natural heritage
- 34. Industrialisation of important landscape
- 35. Deficiencies in the visual impact assessments
- 36. Lack of detail in the application
- 37. Scale of development is disproportionate to Glen Etive
- 38. Landscape impact of dried up rivers/loss of cascades
- 39. Impact on canoeing/kayaking from reduced river flow
- 40. Geomorphological impact of schemes impact on ecology of River Etive
- 41. Environmental impact from in river works
- 42. Impact on private water supply
- 43. No local community to benefit from the scheme
- 44. Impact from upgraded grid connection
- 4.3 All letters of representation are available for inspection via the Council's eplanning portal which can be accessed through the internet www.wam.highland.gov.uk/wam.

5. CONSULTATIONS

- 5.1 **Community Council** (6.12.18) Glencoe and Glenetive Community Council advised they have discussed these applications and support the applicants.
- 5.2 **THC Forestry Officer** (19.10.18 and 24.1.19) no objection subject to conditions.
- 5.3 **THC Transport Planning Team** (2.8.18 and 5.2.19) no objection subject to conditions.
- 5.4 **THC Historic Environment Team** (3.10.18) no objection
- 5.5 **THC Flood Risk Management Team** (8.1.19)— no objection subject to conditions
- 5.6 **THC Access Officer** (10.7.19 and 8.1.19) no objection
- 5.7 **Scottish Natural Heritage** (17.7.18 and 3.1.19) no objection subject to conditions
- 5.8 **Scottish Environment Protection Agency** (20.12.18 and 17.7.18) previous objection withdrawn. Conditions recommended.
- 5.9 **Historic Environment Scotland** (27.7.18 and 20.12.18) no objection

- 5.10 **Scottish Water** (10.12.18) no objection
- 5.11 **Transport Scotland** (14.12.18) no comments
- 5.12 **Argyll and Bute Council** no response
- 5.13 **Argyll District Salmon Fisheries Board** no response

6. DEVELOPMENT PLAN POLICY

The following policies are relevant to the assessment of the application

6.1 Highland Wide Local Development Plan 2012

- 28 Sustainable Design
- 29 Design Quality & Place-making
- 30 Physical Constraints
- 51 Trees and Development
- 52 Principle of Development in Woodland
- 55 Peat and Soils
- 56 Travel
- 57 Natural, Built & Cultural Heritage
- 58 Protected Species
- 59 Other important Species
- 60 Other Importance Habitats
- 61 Landscape
- 62 Geodiversity
- 63 Water Environment
- 64 Flood Risk
- 66 Surface Water Drainage
- 67 Renewable Energy Developments
- 69 Electricity Transmission Infrastructure
- 72 Pollution
- 77 Public Access
- 78 Long Distance Routes

6.2 West Highland and Islands Local Plan 2010 (as continued in force 2012)

No specific policies – refer to Highland wide policies

6.3 West Highland and Islands Local Development Plan - Proposed Plan (WestPlan)

No specific policies – refer to Highland wide policies

6.4 Highland Council Supplementary Planning Policy Guidance

Construction Environmental Management Process for Large Scale Projects (August 2010)

Flood Risk & Drainage Impact Assessment (Jan 2013)

Highland Historic Environment Strategy (Jan 2013)

Highland's Statutorily Protected Species (March 2013)
Highland Renewable Energy Strategy & Planning Guidelines (May 2006)
Physical Constraints (March 2013)
Standards for Archaeological Work (March 2012)
Sustainable Design Guide (Jan 2013)
Trees, Woodlands and Development (Jan 2013)

7. OTHER MATERIAL POLICY CONSIDERATIONS

7.1 National Planning Framework 3 (NPF 3)

Support for renewable energy developments towards a 'low carbon place'

Seek to respect, enhance and make responsible use of our natural and cultural assets towards a 'natural, resilient place'.

7.2 Scottish Planning Policy (SPP)

SPP sets out a presumption in favour of development that contributes to sustainable development and aims to direct the right development to the right place. Key subject policies with respect to this development are Delivering Heat and Electricity and Valuing the Natural Environment

The planning system should:

- support the development of a diverse range of electricity generation from renewable energy technologies - including the expansion of renewable energy generation capacity - and the development of heat networks;
- guide development to appropriate locations and advise on the issues that will be taken into account when specific proposals are being assessed;
- facilitate positive change while maintaining and enhancing distinctive landscape character;
- conserve and enhance protected sites and species, taking account of the need to maintain healthy ecosystems and work with the natural processes which provide important services to communities;
- promote protection and improvement of the water environment, including rivers, lochs, estuaries, wetlands, coastal waters and groundwater, in a sustainable and co-ordinated way;
- seek to protect soils from damage such as erosion or compaction;
- protect and enhance ancient semi-natural woodland as an important and irreplaceable resource, together with other native or long-established woods, hedgerows and individual trees with high nature conservation or landscape value;
- seek benefits for biodiversity from new development where possible, including the restoration of degraded habitats and the avoidance of further fragmentation or isolation of habitats; and

 support opportunities for enjoying and learning about the natural environment.

Renewable electricity generating technologies - Considerations will vary relative to the scale of the proposal and area characteristics but are likely to include:

- net economic impact, including local and community socio-economic benefits such as employment, associated business and supply chain opportunities;
- the scale of contribution to renewable energy generation targets;
- effect on greenhouse gas emissions;
- cumulative impacts planning authorities should be clear about likely cumulative impacts arising from all of the considerations below, recognising that in some areas the cumulative impact of existing and consented energy development may limit the capacity for further development;
- impacts on communities and individual dwellings, including visual impact, residential amenity, noise and shadow flicker;
- landscape and visual impacts, including effects on wild land;
- effects on the natural heritage, including birds;
- impacts on carbon rich soils, using the carbon calculator;
- public access, including impact on long distance walking and cycling routes and scenic routes identified in the NPF;
- impacts on the historic environment, including scheduled monuments, listed buildings and their settings;
- impacts on tourism and recreation;
- impacts on aviation and defence interests and seismological recording;
- impacts on telecommunications and broadcasting installations, particularly ensuring that transmission links are not compromised;
- impacts on road traffic;
- impacts on adjacent trunk roads;
- effects on hydrology, the water environment and flood risk;
- the need for conditions relating to the decommissioning of developments, including ancillary infrastructure, and site restoration;
- opportunities for energy storage; and
- the need for a robust planning obligation to ensure that operators achieve site restoration.

7.3 **Scottish Energy Strategy**

The Scottish Energy Strategy, published in 2017, sets out the Scottish Government's vision on how Scotland's future energy production and use will help achieve the transition to a low carbon economy by 2050.

The Strategy recognises that the target for meeting 100% of our energy demand from renewables by 2020 is well on the way to being achieved. However, it advocates a refocus of thinking towards a whole system approach; not just considering electricity but looking at heat and transport also.

Consideration is given to the need to reduce energy demand, through for example adoption of energy efficiency measures, but also to the increasing upward trend in electricity consumption that seems likely to continue particularly when looking to

decarbonise transport, through replacement of fossil fuel engines with electric charging/battery storage.

The Strategy sets two new targets for the Scottish energy system by 2030:

- The equivalent of 50% of the energy for Scotland's heat, transport and electricity consumption to be supplied from renewable sources.
- An increase by 30% in the productivity of energy use across the Scottish economy.

The Strategy does not set out specific goals or targets for renewable electricity production deriving from hydro but it does state that a *diverse*, *well-balanced* energy supply portfolio or 'energy mix' will remain essential as we continue to decarbonise our heat, transport and electricity systems – providing the basis for secure and affordable heat, mobility and power in future decades.

7.4 Sottish Government Advice

Planning Advice Note 51 – Planning, Environmental Protection and Regulation

Planning Advice Note 60 – Natural Heritage

Planning Advice Note 69 – Flood Risk (+update June 2015)

Planning Advice Note 79 - Water and Drainage

Planning Advice Note 1/2011 – Planning and Noise

Planning Advice Note 2/2011 – Planning and Archaeology

Planning Advice Note 1/2013 – Environmental Impact assessment

Scottish Government Policy on Control of Woodland Removal

8. PLANNING APPRAISAL

8.1 Section 25 of the Town and Country Planning (Scotland) Act 1997 requires planning applications to be determined in accordance with the development plan unless material considerations indicate otherwise.

Determining Issues

8.2 This means that the application requires to be assessed against all policies of the Development Plan relevant to the application, all national and local policy guidance and all other material considerations relevant to the application.

Planning Considerations

- 8.3 The key considerations in this case are:
 - a) compliance with the development plan and other planning policy
 - b) contribution towards meeting renewable energy generation targets
 - c) socio-economic impacts
 - d) landscape and visual impact
 - e) archaeology

- f) woodland
- g) species and habitats
- h) amenity of neighbouring occupied buildings
- i) ground water, surface water, aquatic ecosystems and fisheries
- j) the amenity (and safety) of users of any public access
- k) tourism and recreation interests
- I) land and water based traffic and transport interests
- m) any other material considerations

Development plan/other planning policy

- 8.4 In line with Scottish Planning Policy, Policy 67 of the Highland-wide Local Development Plan sets out that renewable energy proposals should be well related to the source of the primary renewable resources that are need for their operation and that the Council will consider:
 - the contribution of the proposed development towards meeting renewable energy generation targets; and
 - any positive or negative effects it is likely to have on the local and national economy.
- 8.5 Together with Policy 67, the proposal will be assessed against other policies of the development plan and Planning Guidelines and regard will be had to other material considerations, including proposals being able to demonstrate significant benefits including making effective use of existing and proposed infrastructure or facilities. Subject to balancing these considerations and taking into account any mitigation measures to be included, the Council will support proposals where it is satisfied that they are located, sited and designed such that they will not be significantly detrimental overall, either individually or cumulatively with other developments having regard in particular to any significant effects on the following:
 - natural, built and cultural heritage features;
 - species and habitats;
 - visual impact and impact on the landscape character of the surrounding area (the design and location of the proposal should reflect the scale and character of the landscape and seek to minimise landscape and visual impact, subject to other considerations);
 - amenity at sensitive locations, including residential properties, work places and recognised visitor sites;
 - the safety and amenity of any regularly occupied buildings and the grounds that they occupy – having regard to visual intrusion or the likely effects of noise generation;
 - ground water, surface water (including water supply), aquatic ecosystems and fisheries:
 - safe use of airport, defence or emergency service operations;
 - other communications installations or quality of radio or TV reception;
 - the amenity of users of any Core Path or other established public access for walking, cycling or horse riding;

- tourism and recreation interests;
- land and water based traffic and transport interests.
- 8.6 This application is one of seven application submitted for individual hydro scheme within Glen Etive. Due to their relationship the proposals are being considered both individually and cumulatively. All seven applications are EIA development and Environmental Impact Assessment Reports (EIARs) accompany each application.
- 8.7 Subject to the proposal having no overall significant detrimental impacts on the following matters, the proposal would comply with the development plan.

Contribution towards meeting renewable energy generation targets

8.8 Scottish Government policy recognises the valuable contribution that hydropower generation makes to Scotland's renewable targets and advises that the planning system should support the development of a diverse range of electricity generation from renewable energy technologies, including the expansion of renewable energy generation capacity. Larger schemes with a generation capacity of 100kW or more (such as the current scheme) are considered to make an important contribution to renewables targets and Ministers accept that in supporting such schemes some deterioration of the water environment may be necessary. This however must be justifiable in terms of costs and benefits.

Socio-economic impact

8.9 The submitted EIAR recognises the importance of tourism to the local and national economy, however there is no direct assessment of the predicted impact of the development on tourism. There are a high number of visitors (tourists and recreational users) to Glen Etive for varied reasons - walking, sightseeing, canoeing, photography etc - and it is very difficult to predict how many of these visitors would stop coming to the Glen as a result of the construction works, and what the loss would be to the local economy as a result. Given the temporary nature of the disturbance (over a two year period), the mitigation measures proposed and as visitors are generally in the Glen for a purpose (for example climbing a particular Munro, canoeing a particular route or driving down the Glen as part of a wider visit to the area), it is considered that the impact on the economy will not be significant in the local or national context. The EIAR highlights there will be direct and indirect short term positive effect on the economy during the construction phase from the use of local services and suppliers. Not referred to are the benefits to the Estate owners of income from the hydro schemes which will help to sustain local employment in the Glen.

Landscape and Visual Impact

National Scenic Area

8.10 The site lies within the Ben Nevis and Glen Coe National Scenic Area (NSA). The designation notes "Glen Etive is not of the same awe-inspiring grandeur (as Glen Coe), but nevertheless is a deep cleft through towering peaks, notably the portal peaks of the Buachailles and the great slabs of Ben Starav. The River Etive with its numerous waterfalls is an important feature of the glen".

- 8.11 There are a range of special qualities within the Ben Nevis and Glen Coe NSA. Within Glen Etive these are as follows:
- 8.12 **A land of mountain grandeur** this is described as a landscape of massive proportions, breathtaking grandeur and great variety. It offers the highest altitude and greatest vertical relief in Britain.
- 8.13 A land of classic highland vistas With each crossing of a glen or watershed, the scenery dramatically changes, from open moor to mountain pass, from smooth hillside to towering crags, from enclosed glen to long sea loch. The journey by road northwards across the open Moor of Rannoch Moor, past the sentinel of Buachaille Etive, and down through spectacular Glen Coe to the sea at Loch Leven, is a journey of great contrasts one of the classic Highland journeys. The mountains, moors and glens are visited by many of those in search of the outstanding scenic experience, or outdoor exhilaration and challenge. It is not remote by distance or time from major settlement, particularly Fort William, and a sense of true remoteness must be searched for, with human contact in the upper glens and moors to be expected.
- 8.14 Long and green Glen Etive Glen Etive, a long and dramatic glen with a fast-flowing rocky river, is generally green and grassy, affording tranquillity and peacefulness. Surrounded by high mountains, its narrow, sinuous single track road extends to the shores of Loch Etive, where it abruptly ends at the disused pier. From here the narrow, elegant Loch Etive stretches seawards, free of obvious human infrastructure, settlement or intrusion. The upper reaches of the River Etive offer interesting and sharply contrasting detail to the overall simplicity of the landscape. Its shallow, gorged profile within the sweeping, smooth grassland draws attention, emphasised by the crystal pools and waterfalls over a complex geological bedrock. Settlement in this glen is limited to the occasional cottage and a single hunting lodge, but it is influential with the policies of the lodge dominating the lower reaches.
- 8.15 The submission includes a Landscape and Visual Impact Assessment (LVIA) which has considered the effects of the proposal, both individually and cumulatively on the special qualities of the NSA. Due to the theoretical visibility of the development being almost entirely restricted to within Glen Etive, this has focussed on the "Long and green Glen Etive" quality.
- 8.16 The LVIA identifies that the development would only affect a small part of the dramatic glen and the qualities of the fast flowing River Etive would be largely unaffected. In close proximity to the site the development would impact on tranquillity through visibility of manmade infrastructure although ongoing forestry operations already notably affect this. The visual amenity of road users would also be affected along a small section of the route, particularly at the stage of construction of the powerhouse and lower section of penstock, however this is very localised. As the powerhouse is located in an area with existing houses in reasonable proximity, the structure when complete will read with this settled area and not change the wider undeveloped character of the Glen. The upper reaches of the penstock largely follow the existing forestry track, until the top section where the penstock routes through an area of felled forestry below the existing track to

meet the intake which sits low in the landscape in this area.

- 8.17 The LVIA has considered the cumulative effects on the special qualities of the NSA as a result of all seven schemes proposed. The LVIA concludes that the combined construction activity of the seven developments would be limited to a very small part of the NSA in the context of the entire 1000km² and any effects would be localised. Within the localised context of Glen Etive, cumulative landscape effects from construction works would be experienced across a large part of the Glen, and will be significant in places, particularly from the works associated with the Allt Chaorainn, Allt Mheuran and Allt Ceitein schemes which are on the more open glen sides and incorporate construction works along the side of the river Etive. However, as these effects are over a small part of the overall designation, and will be temporary, the overall cumulative impact on the special qualities of the NSA are not considered to be significant.
- 8.18 Since the LVIA was undertaken, the applicant has agreed to a number of changes across all seven schemes which will further reduce the landscape impacts. Key changes include a significant reduction in the Allt Mheuran scheme, removal of an intake on the Allt Ceitlein scheme, reduction of tracks and reducing, relocating and part burying powerhouses. In respect of this application for the Allt nan Gaoirean scheme the position of the powerhouse is different to that described in the LVIA and the construction track reinstatement has reduced to a 1.5m wide ATV track with central green strip.
- 8.19 Scottish Natural Heritage has advised that it agrees with the conclusions of the LVIAs that the effects on the special qualities of the Ben Nevis and Glen Coe NSA will not be significant.

Wild Land Area

- 8.20 Three of the proposed hydro schemes (Allt Chaorainn, Allt Ceitlein and Allt Mheuran lie within the Loch Etive Mountains Wild Land Area. The other four schemes (Allt Fhaolain, Allt Charnan, Allt Gaoirean and Allt Bhiorain) lie adjacent to, but beyond the Wild Land Area.
- 8.21 Scottish Planning Policy advises that in area of wild land development may be appropriate in some circumstances. Further consideration will be required to demonstrate that any significant effects on the qualities of these areas can be substantially overcome by siting, design and other mitigation.
- 8.22 The Loch Etive Mountains Wild Land Area (WLA) is a large area, spanning 507km2 and is a renowned and highly visited mountain landscape. The area contains a range of high and rugged mountains, divided by steep glens, with distinctive rock features. The WLA is largely uninhabited although there are a few isolated estate buildings within some of the glens. The land is mainly used for deer stalking, fishing, woodland, recreation and nature conservation. Many people view the WLA from outside its edges, including the road through Glen Etive. Although views to the interior of the WLA are limited due to the screening effect of the adjacent slope, it is nonetheless possible to experience some of the wild land qualities of the area, including a perception of naturalness and ruggedness. Within the WLA there are 22 Munros and 8 Corbetts which attract hillwalkers and climbers. The key attributes

and qualities of the wild land area are described as:

- Quality 1: Arresting, steep, high mountains with precipitous tops and ridges that offer panoramic views of elevated tops continuing far into the distance.
- Quality 2: A series of deep glens carved through the mountains, with arresting side slopes and spectacular geological features that contribute to a strong sense of naturalness.
- Quality 3: A high number of visitors that seek different wild land qualities and are able to experience a wide range of remoteness, risk and physical challenge.
- 8.23 Although the Allt nan Gaoirean hydro scheme does not lie within the WLA and as such does not require a wild land assessment, the LVIA considers the impact of the development on the key attributes and qualities of the wild land area, both individually and cumulatively.
- 8.24 The development is located along the lower reaches of the Allt nan Gaoirean and would be experienced within the context of the glen floor and lower mountain slopes away from the first of the key attributes of the WLA. However there are several nearby mountain summits where views of the development would be experienced. Given the lower elevation of the proposed hydro scheme in relation to walkers and climbers, the panoramic views of elevated tops continuing far into the distance (Quality 1) would tend to be largely unaffected. In relation to Quality 2 (deep glens) there would be a small localised impact on the Allt nan Gaoirean glen, however the development is not within the WLA. With respect to Quality 3 (visitor experience) some localised significant effects on recreational users are predicted although these are largely limited to those enjoying recreational activity outside of the WLA. For walkers and climbers within the WLA on ascent and descent of the surrounding hills, views of this hydro scheme are reasonably limited and the scheme would be read in the context of the existing forestry and associated haul roads.
- 8.25 The LVIA has considered the cumulative effects on the key attributes and qualities of the WLA as a result of all seven schemes proposed. When considering the WLA as a whole, only a fairly small proportion of the identified area will be affected by the seven developments. Although localised, during the construction phase of the developments these impacts could be significant. Cumulatively, Quality 3 is likely to be most affected, particularly for walkers and climbers seeking to experience a wide range of remoteness.
- 8.26 The LVIA has considered the inter-visibility of all seven schemes within the Glen, and the cumulative effect this would have not only on the WLA, but the landscape character and the visual impact. A Cumulative Zone of Theoretical Visibility (ZTV) has been submitted, together with assessment of 20 viewpoints within the arealisted below (together with a description of changes made to scheme since viewpoint information submitted)

VP No.	Name	Description of changes
1a	Gualachulain facing south west	Public road shown is no longer used for as transport route

1b	Gualachulain facing north east	Superseded – powerhouse is no longer in the location shown
2	Starav Path	Allt Mheuran main intake no longer in the location shown (not visible). Allt Bhiorainn powerhouse now adjacent to existing track and penstock reduced (most of bottom leg of blue line removed). Allt nan Gaoirean powerhouse repositioned – right hand side of blue line shortened
3a	Kinlochetive facing west	Allt Bhiorain powerhouse moved, now part visible approx. to right of tree in foreground. Left hand side of blue line reduced.
3b	Kinlochetive facing north east	As shown
4	Glen Etive Road east of Druimachoish	Superseded – penstock repositioned, permanent access track deleted, intake moved lower down. Revised photo submitted "Mheuran Hydro Penstock and Walkers Track View"
5	Starav ascent	Allt Mheuran top up intake removed and permanent access track to right of bridge removed. Allt nan Gaoirean powerhouse repositioned – right hand side of blue line shortened
6	Footpath west of Allt Mheuran	Superseded – scheme no longer covers this area
7	Glen Etive Road north of Allt nan Gaoirean	Superseded – powerhouse now behind knoll to far right of photograph
8	Glen Etive Road north of Invercharnan	Location of Allt Charnan powerhouse remains as shown. Upper section of Allt Mheuran scheme deleted from proposals.
9a	Bridge south of Glenceitlein facing north	Powerhouse repositioned to right hand side of photo (off picture), penstock shortened and outfall repositioned to east (right) of bridge.
9b	Bridge south of Glenceitlein	Generally as shown, however top up intake removed from scheme. Powerhouse and outfall now in this location.
10	Allt Ceitlein facing west	Allt Ceitlein scheme as shown. Allt Nan Gaoirean powerhouse repositioned to the right and penstock slightly shortened
11	Glen Etive Road west of Inbhir- fhaolain	Superseded – Allt Fhaolain powerhouse repositioned to left hand side of the road (near to knoll in centre of the photograph). Penstock shortened, outfall on LHS of public road and no new access required.

12	Allt Ceitlein top up intake	Superseded – top up intake no longer part of the proposals
13	Allt Ceitlein main intake	As shown
14	Stob Dubh	Allt Fhaolain powerhouse repositioned to upper side of the public road to upper right of position shown. Penstock shortened, new access deleted.
15	Stob na Broige	Allt Charnan as shown. Allt Fhaolain powerhouse repositioned to lower left and penstock shortened. Allt Chaorainn access track to follow penstock route – no longer separate upgrade of existing footpath to track. Construction access to be reinstated.
16	Slopes south of An Grianan	Allt Chaorainn access track to follow penstock route – no longer separate upgrade of existing footpath to track. Construction access to be reinstated.
17	An Grianan	Powerhouse slightly repositioned.
18	Glen Etive opposite Alltchaorainn	Allt Chaorainn access track to follow penstock route – no longer separate upgrade of existing footpath to track. Construction access to be reinstated. Powerhouse slightly repositioned to left of photo pulled into the higher ground and part buried.
19	Stob na Doire	Allt Chaorainn access track to follow penstock route – no longer separate upgrade of existing footpath to track. Construction access to be reinstated. Powerhouse slightly repositioned to left of position shown
20	Stob Dearg	Allt Chaorainn generally as shown - access track to follow penstock route – no longer separate upgrade of existing footpath to track. Construction access to be reinstated.

8.27 The viewpoint assessment shows that areas where more than one or two powerhouses and/or intakes will be viewed together are limited, indicating that the cumulative impacts of the developments are limited. It is important to note that the ZTV is a bare ground study; i.e. it does not take into account any screening provided by trees, vegetation or buildings, and does not take account of the scheme changes made since original submission (significant reduction to the Mheuran scheme deletion of top up intake from the Ceitlein scheme). The ZTV however is limited to an assessment of above ground structure (intakes and powerhouses). This is supplemented by the specific viewpoint study. The areas where the cumulative impact of the developments is greatest in terms of intervisibility are the hill/tops around the Allt Mheuran and Allt Ceitlein schemes. These are a mix of well visited Munros and Corbetts within the Wild Land Area. Although the Allt A Chaoarainn is also within the Wild Land Area, the distance, landscape type and topography mean it contributes less to the cumulative impact.

- 8.28 The original ZTVs were based on a 5km zone which is fairly standard for hydro developments. However in order to test the cumulative impact in particular, the ZTVs were extended to 10km (and the intake heights increased to 2m). It is accepted that it will be difficult to pick out individual elements of a scheme at this increased distance, however it was considered important to understand the potential visibility at this longer distance given the nature and importance of the wider area.
- 8.29 For walkers and climbers within the WLA on ascent and descent of the surrounding hills, views of the hydro schemes on the north western side of the Glen (outwith the WLA) will be reasonably limited and these schemes would be read in the context of the existing forestry and associated haul roads.
- 8.30 For the three schemes within the WLA, taking into account their location near the edge of the Wild Land Area, the significant reduction in the Allt Mheuran scheme since original submission, the reduction of tracks, removal of intakes, and relocation/redesign of powerhouses across the schemes, the construction activity will be visually read more in relation to the settled floor of the glen, rather than the upper levels of the WLA which exhibit much more wilderness character.
- 8.31 Scottish Natural Heritage has advised it considers that the proposals will have a localised effect on the sense of wildness but will not affect the experience or result in significant effects on the wider appreciation of the WLA or qualities of the area. It recommends mitigation measures to further reduce the impacts. Most of these have since been incorporated into the applicants revised Construction Management Statement (CMS), however a condition is proposed to secure an updated CMS to cover addition elements, including specifying the role of the Ecological Clerk of Works and the Landscape Clerk of Works.

Landscape Character

8.32 All seven proposals lie within the Mountain Massif Landscape Character Type (LCT). Scottish Natural Heritage has advised that although there is some limited predicted visibility into the adjacent High Tops to the west, this is not considered to result in a significant effect. The effects (individually and cumulatively) on landscape character will therefore be limited to the Mountain Massif LCT. They agree that the sensitivity of this LCT would be high to these proposals. They also agree that although the effects on this LCT will be significant (as illustrated at VPs 2 and 5) these effects will be localised due to the nature of the change proposed.

Visual Impact

- 8.33 The preceding sections consider the effects of the development on the physical landscape which may give rise to the changes in its character and how this is experienced. This includes consideration of the effects on landscape designations.
- 8.34 This section on visual impact considers potential changes to available views in the landscape as a result of the development and the resultant effects on visual amenity and people's responses to the changes. In a planning context amenity is a positive element(s) that contribute to the overall character or enjoyment of an area.

- 8.35 Glen Etive is a very scenic and popular glen attracting visitors to the Glen with a variety of interests. Described as the original 'road to nowhere", visitors travel the 12 miles of public road to just experience the qualities of the glen. The Glen is not highly populated, but does support local families and jobs. The top end of the Glen continues a similar landscape to Rannoch Moor, before entering the lower part of the Glen towards the head of Loch Etive. The Glen is busy with climbers and walkers attracted to the variety of Munros and Corbetts accessed from the Glen. The River Etive and some of its tributaries are popular for canoeing and fishing. The Glen is also popular for photography, mountain biking, stalking and camping and has been used as a film location including for Skyfall and Braveheart. Although of high landscape value with striking vistas and viewpoints, the Glen is not pristine in terms of visual quality. There are significant areas of commercial forestry and associated forestry roads, within the lower part of the glen, predominantly, but not exclusively on the north western side of the public road through the glen.
- 8.36 Due to the scenic qualities of the area and the number of visitors using the Glen, the visual amenity in the area is high and recreational users, road users and residents are predicted to have a high sensitivity to change.
- In terms of the visual impact from this individual site, public road users will be 8.37 aware of the construction of the powerhouse and its access and lower penstock section, primarily from a distance when approaching Invercharnan from the east and in close proximity along the short section of public road which passes the existing houses near to the powerhouse. This will be a significant impact, but for a relatively short period and over a fairly short distance. Recreational users are likely to experience more views of the development, primarily at the construction stage/early operational stage. Users of the Core Path along the section from the jetty to the car park, and those using the path from the car park to the head of Loch Etive will experience some visual disturbance from construction traffic however this will be reasonably short lived and set on the landward side of the road, off set from the main views of the loch at this point. The hydro scheme itself is not visible from this area. Walkers and climbers accessing the surrounding hills will experience views of construction activity however in many cases this will be from distance and the works will be set in the context of the existing forest and previously disturbed ground. Visual impact will continue through the restoration period, primarily in relation to the revegetation of the penstock route and construction corridor. Mitigation is proposed to address these issues as quickly as possible, for example, only opening 100m of penstock at one time and closing the trenches within 7 days. This area of forest is also subject to restocking commitments which will further screen the operational development over time.
- 8.38 Concerns have been raised by objectors over the loss of cascades and drying up of the rivers as a result of the proposed hydro schemes. There will be a loss of flow as a result of the individual hydro schemes, however protections are put in place by SEPA through the CAR Licence to ensure low flows in the rivers are retained and to regulate the amount of water that can be extracted from the rivers. The rivers will not 'dry up' as a result of the proposed hydro schemes. In terms of visual amenity, the change in flow rates will reduce the amount of time full cascades are experienced by viewers, however the restrictions on water abstraction put in place by the CAR licence will allow these features to remain, just less frequently. In

principle, for these type of run of river schemes, the low flows will continue largely as normal, and the high flows will be affected, although not significantly, and not when in spate conditions. It is the periods of medium flow that will experience the most change as a result of the abstraction, changing them from medium to low flow rates. At all times water will continue to flow through the rivers, unless they would not be flowing in normal conditions such as in a period of very dry weather. For the four schemes which are important for kayaking/canoeing, this visual change will be further mitigated by days/times where the hydro scheme is not operating to allow natural flows for recreational users.

- 8.39 As discussed in the cumulative landscape impact assessment above, there are few locations that more than one or two schemes are viewed together. Similar to the landscape assessment, the cumulative visual impact of the development will be from distant views from the ascent/descent of nearby hills by recreational users. The construction phase will undoubtedly have a visual impact, however the primary impacts will be temporary and mitigation is proposed to manage these impacts.
- 8.40 In terms of cumulative visual impact, in addition to the inter-visibility of schemes, the sequential effect of various schemes could also have a cumulative visual impact. This could affect all users of the Glen Road. This is essentially the effect on visual amenity of viewing construction works in isolation, but repeated along the Glen road. Although this impact would be fairly short lived limited to the overall construction period of approximate two years, it could be a significant impact for the varied users of the Glen. As such, the construction programme has been revised to split the works into two phases, to reduce the spread of disturbance from construction activities and reduce the sequential impact of construction activity when travelling though the Glen (phase 1 focusing work on the upper Glen schemes and once complete, moving to phase 2, the scheme in the lower end of the Glen.
- 8.41 In summary, the main individual and cumulative impacts of these developments relate to the construction phase. While the construction phase is for a fairly short period, if the construction is not carried out in accordance with the principles, practices and mitigation set out in the EIAR and Construction Management Statements then the impacts could be greater than assessed and the restoration less effective. The developer/contractor must adhere to these principles, practices and commitments to ensure the highest quality of outcome on the ground. Conditions will require the appointment of an Ecological Clerk of Works (ECoW) and a Landscape Clerk of Works (LCoW) for the duration of the construction and restoration, and part of their role will be report direct to the Planning Authority to aid the independent monitoring of work on the site. In addition the Planning Authority will commit specific resources to the monitoring of these developments, and SNH has confirmed they are happy to be involved in site visits during construction to discuss and advise on any issues emerging (relating to the three schemes within the Wild Land Area).

Archaeology

8.42 All of the sites have been subject to an archaeological walkover survey by Scotia Archaeology and their survey report has been submitted in support of the

application.

8.43 With respect to this application (Allt nan Gaoirean), a desk based assessment (due to the restrictive nature of the coniferous woodland at the time of the walkover survey) identified two features of interest; a possible enclosure within the woodland, and a cairn on the west bank of the River Etive. The latter is a Scheduled Ancient Monument. Neither feature will be affected by the proposed construction works.

Woodland

- 8.44 In accordance with national and local planning policy in relation to woodland removal, where the woodland is to be removed as part of a scheme such as this, woodland loss requires to be minimised and compensatory planting is required. In his original consultation response the Council's Forestry Officer advised that clear identification of the total extent of woodland that would need to be removed as a consequence of the development would be required together with clarity on compensatory planting proposals.
- 8.45 Following the Forestry Officer's original comments, a further tree survey report and accompanying plans have been submitted for the areas covered by the four schemes within the forestry areas; Allt a Bhiorain; Allt Fhaolain; Allt Charnan; and Allt nan Gaoirean. This details the type and area of woodland to be lost to the development (including the felled areas with restocking commitments). In relation to the Allt nan Gaoirean scheme this equates to 0.16ha of commercial conifer woodland, 3.56ha of native woodland and 5 individual trees. The submitted information commits to equivalent compensatory planting (9.65ha across the four schemes). Based on the information submitted the Forestry Officer does not object to the proposal provided conditions are attached to any consent requiring a Tree Protection Plan, use of tree protection barriers, and final details of (and implementation of) the compensatory planning scheme.

Species and habitats

- 8.46 The proposed site lies outside, but immediately adjacent to the Glen Etive and Glen Fyne Special Protection Area which is classified for golden eagle. The EIAR discussed the potential ornithological impacts and is accompanied by a Breeding Bird Survey Report. The site is predominantly felled coniferous plantation and therefore of generally limited ornithological value. For the reasons set out in the Appropriate Assessment (appendix 2 of this report) it is considered that the proposal will not have an adverse effect on the integrity of the Glen Etive and Glen Fyne SPA, individually or cumulatively. Mitigation has been recommended in the form of pre-construction surveys for breeding birds (by appointed Ecological Clerk of Works), limited working times and toolbox talks.
- 8.47 The EIAR discusses the potential impacts on ecology and is accompanied by various survey reports, including Bryophyte Report, Phase 1 Habitat and National Vegetation Classification Report, Fresh Water Pearl Mussel Report, Fish and Aquatic Report, and Protected Mammals Report. The impacts on species and habitats within the water environment have been assessed by SEPA under the CAR licence application.

8.48 Baseline studies suggest that otter is not present in the Allt nan Gaoirean although the species is highly mobile. Given the absence of confirmed evidence of otter in the area construction impacts are not considered to be significant. Bats may use the mature broadleaved trees near the intake and powerhouse. Mitigation, including pre-commencement surveys for otter, red squirrel and bats, are embedded into the Construction Management Plan.

Amenity of neighbouring occupied buildings

8.49 The main potential impact on regularly occupied buildings is from the construction phase. There are responsibilities on contractors for managing health and safety on construction sites. Noise from construction activities is controlled under Environmental Health Legislation and an informative will be attached on any decision notice to remind the applicant of their responsibilities. When operational, the main noise source from a hydro scheme is the equipment within and adjacent to the powerhouse. In the case of the Allt nan Gaoirean scheme, the powerhouse is located approximately 230 metres from the nearest occupied building (there are five houses within this immediate area). Given the distances involved and the design of the powerhouse it is considered the proposal is unlikely to give rise to noise impacts once operational.

Ground water, surface water, aquatic ecosystems and fisheries

- 8.50 The Controlled Activities Regulations (CAR) provides the main regulatory controls for protecting the water environment from harm. CAR has specific controls for activities affecting rivers, lochs, groundwater, wetlands, estuaries and coastal waters, including discharging, abstraction, impoundment, engineering activities in or near watercourses and groundwater recharge. The Scottish Environment Protection Agency (SEPA) is responsible for implementing these Regulations. The Planning Authority and SEPA have different powers and functions which can on occasion overlap, however the planning system should not be used to secure objectives that are more properly achieved under other legislation. Therefore, some issues raised by this proposal will be determined under CAR, not under the planning application. When providing comments on planning applications that it will also regulate, SEPA is required to assess the land use aspects of the planning application to clarify whether, on the information available at the time, the proposed development is potentially capable of being consented under the licensing regime.
- 8.51 In its latest response, SEPA has advised CAR application has been submitted and SEPA is of the view that the proposals are capable of being authorised. Under CAR SEPA has considered all impacts on the water environment, including impacts on river morphology, flow rates, species and habitats, fisheries interests and other water users
- 8.52 There are land based elements of the development which would impact on the water environment which are not controlled under CAR. SEPA has considered these elements and provided advice and recommended conditions.

Access track layout

8.53 Concerns were originally raised regarding the deviation between penstock and access track as it is important to minimise areas of ground disturbed during construction. Following further discussion with the applicant SEPA has accepted the separate penstock and access in this case provided that where divergences occur the penstock will only be open for 7 days per 100m. SEPA has requested a condition to this effect.

Borrow pits

8.54 There are two borrow pits proposed to serve this scheme (borrow pit 1 and 2). Borrow Pit 1 is the existing quarry adjacent to the forestry track at Invercharnan and Borrow Pit 2 is an existing borrow pit adjacent to the forestry track closer to the location of the intakes. SEPA has confirmed the information provided suggests they will not have an unacceptable impact on peat, GWDTE and watercourses. A condition is proposed to secure working and restoration proposals.

Peat disturbance

8.55 The EIAR contains an assessment of the impact on soils and geology. At the first round of consultation SEPA requested a peat depth survey for the section of new access track and the penstock towards the intake. This information has since been submitted. SEPA now advise that it has generally been demonstrated that the new access track will have very limited impact on deep peat. Micrositing should be used to ensure that in undisturbed ground the penstock also avoids areas of deep peat.

Flood risk

- 8.56 Parts of the application site lie within the medium likelihood flood extent of the SEPA Flood Maps and may therefore be at medium to high risk of fluvial flooding. Given the nature of the development, a hydro scheme can be acceptable as an exception to the risk framework outline in Scottish Planning Policy. Issues have been raised by SEPA in relation to loss of flood plan storage and land raising, however these can be controlled by conditions.
- 8.57 The Council's Flood Risk Management Team has also recommended conditions in relation to flood risk protection. The Flood Risk Reviews submitted in support of the applications conclude that the powerhouses may be at medium to high risk of flooding and recommends a more detailed Flood Risk Assessment be carried out to inform the siting of the powerhouses and any mitigation measures required. The Flood Team agree with this conclusion and suggest a condition to secure the detailed Flood Risk Assessment. It also recommends a condition requiring any new tracks/crossings are designed to convey the 1 in 200 year plus climate change return period flow with appropriate allowance for freeboard; together with a condition requiring final design details of the surface water drainage.

Construction method statement

8.58 Following the submission of a revised Construction Method Statement and Supplementary Document SEPA is content that the revised information addresses

the issues previously highlighted. A condition is recommended requiring the development to comply with these documents.

Groundwater Dependent Terrestrial Ecosystems

8.59 The EIAR has assessed the impact on GWDTE identified in the Phase 1 Habitat and National Vegetation Classification (NVC) survey accompanying the EIAR. SEPA has welcomed the proposed mitigation for GWDTE and advised that given the previous forestry use GWDTE are generally avoided.

The amenity (and safety) of users of any public access

- 8.60 Access Management Plans have been submitted for each application. As highlighted in the Traffic Management Plan, the proposals involve bringing materials in by sea, unloading via a floating pier attached to the existing pier. The track from the pier to the existing forestry haul road (just before it reaches the Glen Etive public road) is the route for deliveries. This section of track is a Core Path. There is also wide public use of the network of forestry roads, footpaths and informal routes throughout the Glen. The Access Management Plans have been developed to ensure continued public access during construction works, while being mindful of the safety of users. The Council's Access Officer is content with the land based elements of the Access Management Plan.
- 8.61 In terms of general amenity of users of the public access routes, there will be an impact on the amenity of users from construction activities, however this will largely be a temporary disruption. Following restoration, it is not considered that the above ground structures remaining will unacceptably affect the amenity of users of the public access routes.

Tourism and recreation interests

- 8.62 The primary impacts of this development, and the six other associated developments, on tourism relate to the visual impacts of the development, during and post construction. This is discussed in the landscape and visual impact section above.
- 8.63 There are wide recreational interests in Glen Etive including walking, climbing, canoeing, fishing, cycling, camping, stalking and photography. The visual impact of the developments on recreational users is considered above. Construction has been phased to try to minimise disturbance. Access Management Plans have been produced for each scheme to provide for continued public access throughout the construction process. Post construction there will be no impact on public access, and there will be some benefits from upgraded and retained paths.
- 8.64 Four of the rivers proposed for hydro scheme are included in the 3rd Edition of the Scottish Canoe Association's Scottish White Water publication; Allt a Chaorainn route 168; Allt Ceitlein route 169; Allt Fhaolain route 170; and Allt Mheuran route 171.
- 8.65 The impact on recreational users as a result of changes to a waterbody (e.g. flows or morphology) are assessed by SEPA under the CAR licence. The applicant has

advised they have been discussing the best way to facilitate flows for canoeing that will still permit use of the water for hydro-electric generation with the Scottish Canoe Association (SCA). The preferred method of operation for both parties appears to be the setting up of an on demand system for when canoeists are there to canoe and allow the company to produce electricity when they are not canoeing. The Heads of Terms for a Legal Agreement to provide the security that the SCA requires has been drafted and sent to the SCA.

8.66 The CAR licence applications for these four schemes are being determined by SEPA which advises that conditions have been included in the draft licences to cover this issue. The conditions require the prior approval of a plan detailing the start up, shut down and operational procedures for the turbines. SEPA advise it is envisaged that the plan will include the procedures agreed with the SCA for the 'on demand' system of access. If the on-demand system cannot be agreed then the plan will have to include periods of shutdown to allow canoe access. No abstraction will be permitted until the plan has been signed off by SEPA.

Land and water based traffic and transport interests

- 8.67 Since the original submission of the application, further information has been submitted relating to the traffic management proposals relating to the overall developments to respond to an initial objection from the Council's Transport Planning Team seeking further details. Importantly, this has confirmed that all materials and plant will be delivered via the sea loch to the existing jetty beyond the end of the public road, and that this will be transported over the forestry road, avoiding use of the bottom section of the public road. The information also proposed phasing the development into two phases; the three top schemes first, and the four bottom schemes second, focusing most of the increased traffic movements on one section of the public road at a time. It is estimated that there will be on average 200 tractor/trailer journeys for each scheme to transport plant and materials and between 120-160 staff trips for each scheme.
- 8.68 The Council's Transport Planning Team has advised that the proposed hydro power schemes are accessed via the C1094 which is a single track road with passing places subject to a vehicle length restriction (30 feet/9.1 metres.) They summarised issues resulting from the impact of tourist traffic. The issues are:
 - Extensive verge overrun leading to road edge deterioration
 - Damage to formal and informal passing places
 - Informal car parking causing obstructions and damage to road edges
 - Litter from tourists and wild campers
- 8.69 It further advises that the C1094 is a fragile road not designed to cope with the existing level of traffic and that the road has suffered significant deterioration due to the increased volume of traffic. The bridges and culverts along the C1094 are also under stress. A provisional assessment of the existing structures has recommended that an 18 tonne weight limit is applied to prevent any further structural decline and the Council Structures Team has recommended that further assessments are required.

8.70 The Transport Planning Team has reviewed the vehicle generation information supplied by the applicant in the Transport Planning Report (23/11/18) which provides a breakdown of the vehicle trips for each hydro scheme. It welcomes the applicant's proposal to use the existing forestry track which will serve the following three hydro schemes: Bhiorain, Gaoirean and Charnan. However for all of the other schemes, construction traffic must use parts of the C1094.

In its view the impact of the construction vehicles on the C1094 will be more acute than predicted by the applicant for the following reasons:

- It is unlikely that concrete can be delivered via the sea loch as it is likely to have begun curing by the time it arrives
- No vehicles trips for restoration are included
- It is proposed to use 8 wheeled wagons which have a permitted maximum gross weight of 30 tonnes
- 8.71 The Transport Planning Team has advised it has no objection to the applications subject to a number of roads related Conditions being applied to any consent the Council may give. These Conditions are essential to protect the structural integrity of the road and structures for all road users. The recommendations regarding Conditions are as follows:
- 8.72 **Site Access:** All new accesses from the C1094 must be designed as an SDB2 service bay to provide additional passing places and for future maintenance staff to access sites without impeding traffic flows. The service bays must be designed as per the Council guidance 'Access to Single Houses and Small Housing Developments' the design of which must be approved by the Council and implemented prior to any works commencing on site.
- 8.73 **Weight Limit:** To ensure the structural integrity of the existing road structures from damage by heavy goods vehicles and to ensure the safety of all road users they require a Condition limiting the weight of construction vehicles using the C1094 to a maximum gross weight of 18 tonnes.
- 8.74 **Improved Passing Places:** A scheme to improve and/or provide new passing places is to be submitted to and approved by the Council and implemented prior to any works commencing on site. The extent of the improvements will be agreed with the Council and the developer during a pre-commencement walkover of the C1094. This is required to ensure that the presence of construction traffic does not impede the free flow of traffic on the C1094.
- 8.75 **Construction Traffic Restriction:** It is recommended that a restriction on the use of the C1094 by construction traffic is imposed from the end of the public road at the car park to the access to the bridge over the River Etive at Coileitir an approximate distance of 3km. This is required to protect the most vulnerable section of the public road.
- 8.76 These requirements are incorporated into the proposed conditions.

Other material considerations

8.77 There are no other material considerations.

Non-material considerations

- 8.78 The following issues raised by third parties are not considered to be material to the assessment of this application.
 - 1. Proposals driven by financial gain
 - 2. Lack of developer consultation with recreational users
 - 3. Suggestion that Sutherland is one of the few regions of the country where such development could be achieved
 - 4. Impact on area that could gain National Park status in the future
 - 5. Other forms of renewable energy would provide better return

Matters to be secured by Section 75 Agreement

8.79 None

9. CONCLUSION

- 9.1 The assessment of this application and the other six associated applications for hydro schemes within the Glen is a careful balance between National and local support for renewable energy and protection of important environmental resources. The greatest impacts from the development, both individually and cumulatively, will be from the construction phases. The schemes have been amended to take account of issues raised, appropriate mitigation has been proposed and conditions recommend to secure the best management of the construction process and provide for successful restoration of the disturbed ground.
- 9.2 The application can be supported in the context of the Council's Development Plan and in particular Policy 67 Renewable Energy. All relevant matters have been taken into account when appraising this application. It is considered that the proposal accords with the principles and policies contained within the Development Plan and on balance is acceptable in terms of all other applicable material considerations.

10. IMPLICATIONS

- 10.1 Resource: Not applicable
- 10.2 Legal: Not applicable
- 10.3 Community (Equality, Poverty and Rural): Not applicable
- 10.4 Climate Change/Carbon Clever: Not applicable
- 10.5 Risk: Not applicable
- 10.6 Gaelic: Not applicable

11. RECOMMENDATION

Action required before decision issued N

Notification to Scottish Ministers N

Conclusion of Section 75 Obligation N

Revocation of previous permission N

Subject to the above, it is recommended that planning permission be **Granted,** subject to the following:

Conditions and Reasons

1. No development shall commence on site until a pre-commencement meeting is held on site between the Developer, the Contractor, the Ecological Clerk of Works, the Landscape Clerk of Works, Scottish Natural Heritage and the Scottish Environment Protection Agency where appropriate. In advance of the meeting the developer's representatives shall provide an updated programme of works and ensure the route of the construction corridor has been clearly marked out on site and the necessary pre-commencement surveys have been carried out. The development shall not commence until written agreement has been received from the Planning Authority that the construction corridor route and marking is acceptable and the necessary surveys undertaken and any additional mitigation captured within the Construction Management Plan required under Condition 3.

Reason: To ensure the development is implemented in accordance with the provisions of the application, environmental statement and associated documents.

2. The development shall be undertaken in accordance with the Application and Environmental Impact Assessment Report, except insofar as amended by the terms of this permission or as otherwise approved in writing by the Planning Authority in consultation with other relevant authorities. The development shall be undertaken in accordance with the phasing plan for the other associated hydro scheme proposals in Glen Etive.

This development shall be undertaken in its entirety, in one continuous phase, with no partial implementation. Construction activities shall be completed within a one year period from the commencement of the development unless otherwise approved in writing by the Planning Authority. All reinstatement works shall be undertaken within three months of completion of all construction work and in accordance with the approved Construction Management Plan and associated Construction Method Statement.

Reason: To ensure the development is implemented in accordance with the provisions of the application, environmental statement and associated documents and that it is constructed in one continuous phase and within an

acceptable timescale.

- 3. No development shall commence on site until an updated Construction Management Plan and Construction Method Statement has been submitted to and approved in writing by the Planning Authority. The updated documents shall include the following:
 - a) An updated Schedule of Mitigation (SM) drawing together all approved mitigation in support of the application and other mitigation (including that required by agencies and relevant planning conditions attached to this permission);
 - b) Details of the roles and responsibilities of the appointed Environmental Clerk of Works (ECoW), Landscape Clerk of Works (LCoW), and Arboriculturalist including frequency of monitoring and any specific accountability. These responsibilities shall include the submission of monthly update reports direct to the Planning Authority and notification direct to the Planning Authority of any environmental or mitigation breaches;
 - c) A statement of responsibility to 'stop the job/activity' if a breach or potential breach of mitigation or legislation occurs;
 - d) Methods for monitoring, auditing, reporting and the communication of environmental management on site and with the client, Planning Authority and other relevant parties. This shall include monthly project update reports sent direct to the Planning Authority and notification of Planning Authority included within the emergency notification plan.
 - e) Individual contractor led management plans as set out in the main Construction Management Plan
 - f) Access to site section updated to reflect the construction traffic management plan and the 18 tonne gross weight restriction on vehicles
 - g) Public access section updated to refer to the Access Management Plan.
 - h) Construction Programme to be updated.
 - Update the associated Construction Method Statement to increase the post construction period for restoration monitoring and management from 3 years to 5 years.

Thereafter, the development shall be carried out in accordance with the approved Construction Management Plan and associated Construction Method Statement.

Reason: To protect the environment from the construction and operation of the development and secure final detailed information on the delivery of all mitigation proposed in this application.

4. No development shall commence until the Construction Traffic Management Plan has been updated to reflect the commitments made in the Transport Planning Report (23.11.18), the restriction on vehicles over 18 tonne gross weight and the requirement for all construction vehicles (including workforce vehicles) to use the forestry road from Invercharnan to the jetty, avoiding the lower section of the public road. Thereafter the development shall be undertaken in accordance with the approved Construction Traffic Management Plan unless prior agreement is reached with the Planning Authority on a scheme of road improvements to this section of the public road from the Coileitir access to the end of the public road at the car park.

Reason: In the interest road safety, to minimise disruption on the public road network and recognising that the lower part of the C1094 public road is unsuitable for additional traffic without upgrading works.

5. The access onto the C1094 public road shall be upgraded in accordance with the Council's standard access drawing number SDB2 prior to the commencement of construction of any other elements of the hydro scheme hereby approved, less a suitable proposal for additional passing place is agreed as part of Condition 5 above. In this event the access shall comply with drawing number SBD1.

Reason: In the interests of road safety.

6. No development shall commence until a flood risk assessment has been submitted to, and approved in writing by, the Planning Authority. The flood risk assessment shall be carried out to inform the siting of the powerhouse and identify any mitigation measures required. For the avoidance of doubt mitigation measures should not include the creation of any bunds as this could reduce flood plain storage and conveyance which could increase flood risk elsewhere.

Thereafter the development shall be undertaken in accordance with the approved details.

Reason: In order to minimise risk of flooding to the powerhouse.

7. No development shall commence until final drainage details for all new permanent hardstanding on the site shall be submitted to, and approved in writing by, the Planning Authority. This should demonstrate that all surface water will be managed in accordance with The Highland Council's Supplementary Guidance on Flood Risk and Drainage Impact Assessment.

Reason: In order to ensure surface water drainage from any areas of permanent hardstanding (where not covered by the CAR licence) is sustainably managed.

8. There shall be a 10m buffer between watercourse and built infrastructure/laydown areas, except where the built infrastructure, by nature of its purpose and function, requires to be within or adjacent to a

watercourse, and any track widening shall be away from the water body.

Reason: In the interests of pollution prevention

9. Tracks shall be constructed to ensure they do not result in any elevation of land within the functional floodplain.

Reason: To ensure that land raising does not occur to prevent the loss of functional flood plain.

10. No development shall commence on the construction of the powerhouse hereby approved until the position of the powerhouse and been marked out on site and the position agreed by the Planning Authority. Thereafter the development shall be carried out in accordance with the approved details.

Reason: In the interests of landscape and visual amenity in order to secure appropriate micro-siting of the powerhouse.

11. No development shall commence on the construction of the intakes hereby approved until the final detailed designs have been submitted, to and approved in writing by, the Planning Authority. Such details shall include measures to visually soften their appearance as far as it practicable. Measures such as facing the weirs with carefully placed boulders, cobbles and using textured or coloured concrete or other materials should be considered when finalising the design. Thereafter the development shall be undertaken in accordance with the approved details.

Reason: In the interests of visual amenity to help integrate the intakes into their landscape setting as far as is practicable.

12. No development shall commence on the construction of the power house until a scheme of hard and soft landscaping works for the site of the powerhouse has been submitted to, and approved in writing by, the Planning Authority. The approved landscaping scheme shall be implemented in full prior to the initial operation of the powerhouse. Any trees or plants which within a period of five years from the completion of the development die, or for whatever reason, are removed or damaged shall be replaced in the next planting season with others of the same size and species.

Reason: To ensure a high standard of appropriate landscaping is achieved in order to help integrate the powerhouse into its landscape setting.

13. Prior to any site excavation or groundworks a Tree Protection Plan is to be submitted to and subsequently approved in writing by the planning authority, in accordance with B55837:2012 (Trees in Relation to Design, Demolition and Construction).

Reason: To ensure the protection of retained trees during construction and thereafter.

14. Prior to any site excavation or groundworks, all retained trees are to be protected against construction damage using protective barriers located as per the Tree Protection Plan (in accordance with B55837:2012 Trees in Relation to Design, Demolition & Construction). Barriers are to remain in place throughout the construction period and must not be moved or removed without the prior written approval of the Planning Authority.

Reason: To ensure the protection of retained trees throughout the construction period.

15. No development shall commence until a detailed scheme of Compensatory Planting (including future maintenance) covering no less than 4.14ha of new woodland (not including open ground) has been submitted to, and approved in writing by, the Planning Authority. All planting shall be implemented in full no later than 1st April 2020 or prior to first commissioning of the hydro scheme (which ever is first), or as otherwise agreed with the Planning Authority. The planting shall be maintained thereafter in accordance with the approved scheme, until established to the full satisfaction of the Planning Authority.

Reason: To protect Scotland's woodland resource, in accordance with the Scotlish Government's policy on the Control of Woodland Removal.

16. The development shall be undertaken in accordance with the approved Access Management Plan.

Reason: In order to safeguard public access both during and after the construction phase of the development.

17. The penstock trench will only be open for seven days per 100m, and only 100m of penstock trench open at any one time. Where not overlaid with the temporary construction track the penstock route will be fully reinstated as the trench is closed.

Reason: In order to minimise disturbance to the ground and facilitate quicker restoration of the route in in the interests of landscape and visual amenity.

18. All plant, machinery and equipment associated with the hydro scheme including fans, ducts and external openings shall be installed, maintained and operated such that any associated operating noise does not exceed NR 20 when measured or calculated within any noise-sensitive premises with windows open for ventilation purposes. For the purposes of this condition, "noise-sensitive premises" includes, but is not necessarily limited to, any building, structure or other development the lawful use of which a) falls within Classes 7 (Hotels & Hostels), 8 (Residential Institutions) or 9 (Houses) of the Town and Country Planning (Use Classes) (Scotland) Order 1997 (as amended), or b) is as a flat or static residential caravan.

Reason: In order to safeguard the amenity of neighbouring properties in

accordance with Policy 28 of the Highland wide Local Development Plan.

19. Unless otherwise agreed in writing by the Planning Authority, in the event of the scheme not generating electricity for a continuous period of twelve months with no realistic expectation of resumption in the foreseeable future, the site shall be reinstated within a period of two years in accordance with the scheme to be submitted to, and approved in writing by the Planning Authority, following the expiry of such a period of cessation or within such timescales as agreed in writing by the Planning Authority. Reinstatement shall include the removal of the above ground infrastructures and restoration of the ground and restoration of the natural water regime to normal flows, to the written satisfaction of the Planning Authority in consultation with SEPA and SNH.

Reason: To ensure that the site is reinstated to the satisfaction of the Planning Authority to remove any unnecessary structures from the landscape.

REASON FOR DECISION

The application can be supported in the context of the Council's Development Plan and in particular Policy 67 Renewable Energy. All relevant matters have been taken into account when appraising this application. It is considered that the proposal accords with the principles and policies contained within the Development Plan and on balance is acceptable in terms of all other applicable material considerations.

TIME LIMIT FOR THE IMPLEMENTATION OF THIS PLANNING PERMISSION

In accordance with Section 58 of the Town and Country Planning (Scotland) Act 1997 (as amended), the development to which this planning permission relates must commence within THREE YEARS of the date of this decision notice. If development has not commenced within this period, then this planning permission shall lapse.

FOOTNOTE TO APPLICANT

Initiation and Completion Notices

The Town and Country Planning (Scotland) Act 1997 (as amended) requires all developers to submit notices to the Planning Authority prior to, and upon completion of, development. These are in addition to any other similar requirements (such as Building Warrant completion notices) and failure to comply represents a breach of planning control and may result in formal enforcement action.

1. The developer must submit a Notice of Initiation of Development in accordance with Section 27A of the Act to the Planning Authority prior to work commencing on site.

2. On completion of the development, the developer must submit a Notice of Completion in accordance with Section 27B of the Act to the Planning Authority.

Copies of the notices referred to are attached to this decision notice for your convenience.

Accordance with Approved Plans & Conditions

You are advised that development must progress in accordance with the plans approved under, and any conditions attached to, this permission. You must not deviate from this permission without consent from the Planning Authority (irrespective of any changes that may separately be requested at the Building Warrant stage or by any other Statutory Authority). Any pre-conditions (those requiring certain works, submissions etc. prior to commencement of development) must be fulfilled prior to work starting on site. Failure to adhere to this permission and meet the requirements of all conditions may invalidate your permission or result in formal enforcement action

Flood Risk

It is important to note that the granting of planning permission does not imply there is an unconditional absence of flood risk relating to (or emanating from) the application site. As per Scottish Planning Policy (paragraph 259), planning permission does not remove the liability position of developers or owners in relation to flood risk.

Local Roads Authority Consent

In addition to planning permission, you may require one or more separate consents (such as road construction consent, dropped kerb consent, a road openings permit, occupation of the road permit etc.) from the Area Roads Team prior to work commencing. These consents may require additional work and/or introduce additional specifications and you are therefore advised to contact your local Area Roads office for further guidance at the earliest opportunity.

Failure to comply with access, parking and drainage infrastructure requirements may endanger road users, affect the safety and free-flow of traffic and is likely to result in enforcement action being taken against you under both the Town and Country Planning (Scotland) Act 1997 and the Roads (Scotland) Act 1984.

Further information on the Council's roads standards can be found at: http://www.highland.gov.uk/yourenvironment/roadsandtransport

Application forms and guidance notes for access-related consents can be downloaded from:

http://www.highland.gov.uk/info/20005/roads_and_pavements/101/permits_for_working_on_public_roads/2

Mud & Debris on Road

Please note that it an offence under Section 95 of the Roads (Scotland) Act 1984 to allow mud or any other material to be deposited, and thereafter remain, on a public road from any vehicle or development site. You must, therefore, put in place a

strategy for dealing with any material deposited on the public road network and maintain this until development is complete.

Construction Hours and Noise-Generating Activities

You are advised that construction work associated with the approved development (incl. the loading/unloading of delivery vehicles, plant or other machinery), for which noise is audible at the boundary of the application site, should not normally take place outwith the hours of 08:00 and 19:00 Monday to Friday, 08:00 and 13:00 on Saturdays or at any time on a Sunday or Bank Holiday in Scotland, as prescribed in Schedule 1 of the Banking and Financial Dealings Act 1971 (as amended).

Work falling outwith these hours which gives rise to amenity concerns, or noise at any time which exceeds acceptable levels, may result in the service of a notice under Section 60 of the Control of Pollution Act 1974 (as amended). Breaching a Section 60 notice constitutes an offence and is likely to result in court action.

If you wish formal consent to work at specific times or on specific days, you may apply to the Council's Environmental Health Officer under Section 61 of the 1974 Act. Any such application should be submitted after you have obtained your Building Warrant, if required, and will be considered on its merits. Any decision taken will reflect the nature of the development, the site's location and the proximity of noise sensitive premises. Please contact env.health@highland.gov.uk for more information.

Protected Species – Halting of Work

You are advised that work on site must stop immediately, and Scottish Natural Heritage must be contacted, if evidence of any protected species or nesting/breeding sites, not previously detected during the course of the application and provided for in this permission, are found on site. For the avoidance of doubt, it is an offence to deliberately or recklessly kill, injure or disturb protected species or to damage or destroy the breeding site of a protected species. These sites are protected even if the animal is not there at the time of discovery. Further information regarding protected species and developer responsibilities is available from SNH: www.snh.gov.uk/protecting-scotlands-nature/protected-species

Signature: David Mudie

Designation: Area Planning Manager – South

Author: Susan Macmillan

Background Papers: Documents referred to in report and in case file.

Relevant Plans: Plan 1 - Location Plan (101 Rev 3)

Plan 2 - Location Plan (102 Rev 2)

Plan 3 - Location Plan (103 Rev 3)

Plan 4 - Site Plan (104 Rev 1)

Plan 5 - Site Plan (105 Rev 2)

Plan 6 - Site Plan (106 Rev 1)

- Plan 7 Site Plan (107 Rev 1)
- Plan 8 Site Plan (108 Rev 1)
- Plan 9 Site Plan (109 Rev 1)
- Plan 10 Site Plan (110 Rev 1)
- Plan 11 Site Plan (111 Rev 4)
- Plan 12 Intake details (112 Rev 2)
- Plan 13 Powerhouse Elevations (113 Rev 3)
- Plan 14 Powerhouse Plans (114 Rev 3)
- Plan 15 ZTV Allt nan Gaoirean at 10km

Appendix 2: Appropriate Assessment

Consideration of Proposals Affecting European Sites

The sites status as an SPA under EC Directive 92/43/EEC on the Conservation of Natural Habitats and of Wild Flora and Fauna (the "Habitats Directive") means that the Conservation (Natural Habitats, &c.) Regulations 1994 (as amended), the 'Habitats Regulations,' apply.

This means that where the Planning Authority concludes a development proposal (unconnected with the nature conservation management of a Natura 2000 site) is likely to have a significant effect on that site, it must undertake an appropriate assessment of the implications for the conservation interests for which the area has been designated. The need for appropriate assessment also extends to any plans or projects <u>outwith</u> the boundary of the site in order to determine their implications for the interest protected <u>within</u> the site.

This means that the Council, as competent authority, has a duty to:

- determine whether the proposal is directly connected with or necessary to site management for conservation; and, if not,
- determine whether the proposal is likely to have a significant effect on the site either individually or in combination with other plans or projects; and, if so, then
- make an appropriate assessment of the implications (of the proposal) for the site in view of that site's conservation objectives.

The competent authority can only agree to the proposal after having ascertained that it will not adversely affect the integrity of the site. If this is not the case, and there are no alternative solutions, the proposal can only be allowed to proceed if there are imperative reasons of overriding public interest, which in this case can include those of a social or economic nature.

It is evident that the proposal is not connected with or necessary to site management for conservation, hence further consideration is required.

The proposed development lies outwith but immediately adjacent to the Glen Etive and Glen Fyne Special Protection Area (SPA). This SPA is classified for its golden eagles. This proposal is one of seven applications for hydro schemes within Glen Etive

Taking into account advice from Scottish Natural Heritage, it is considered that the proposal is likely to have a significant effect on golden eagle for this the Glen Etive and Glen Fyne SPA is designated, therefore an appropriate assessment is required in view of the site's conservation objectives for its qualifying interest.

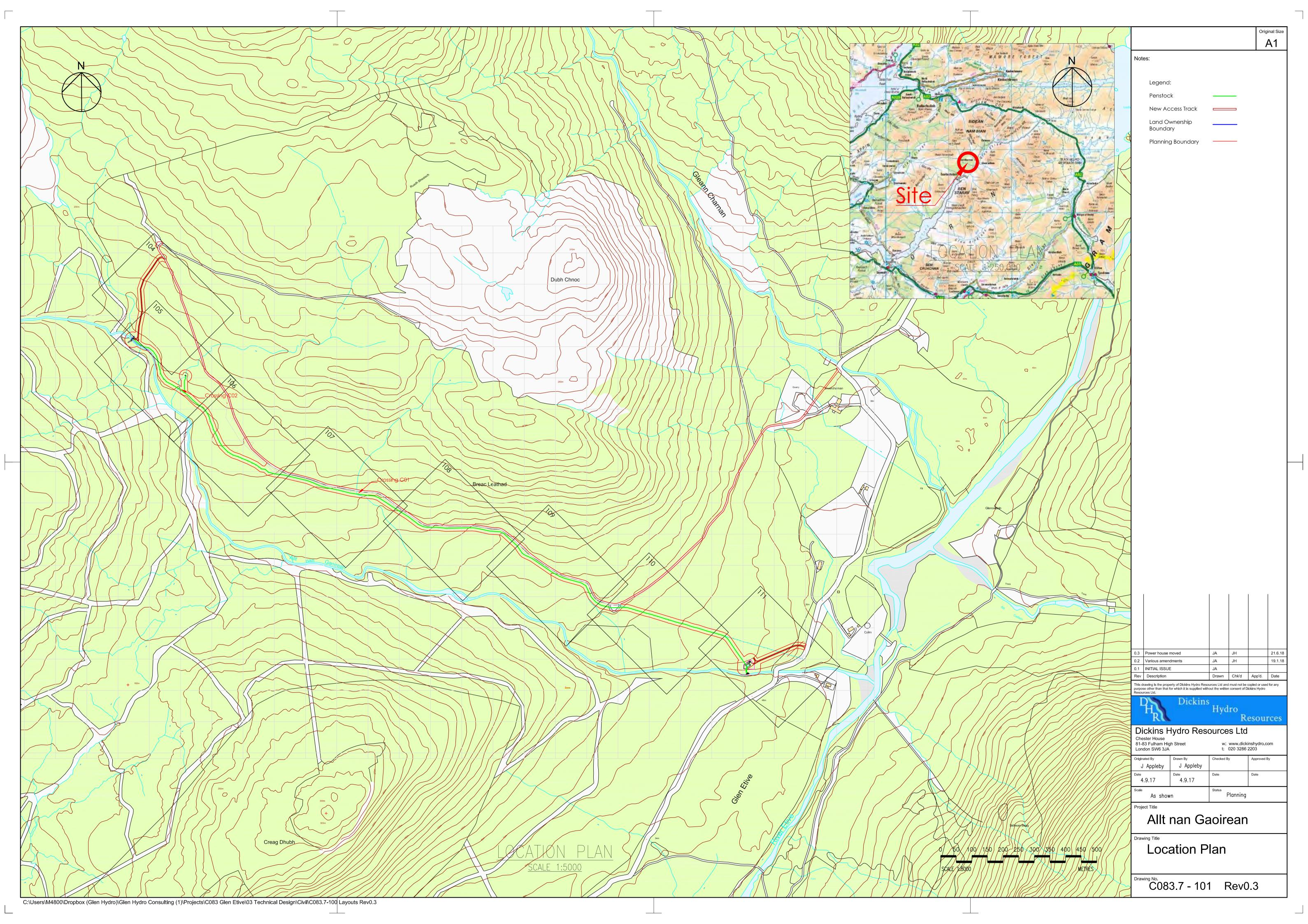
Appropriate Assessment

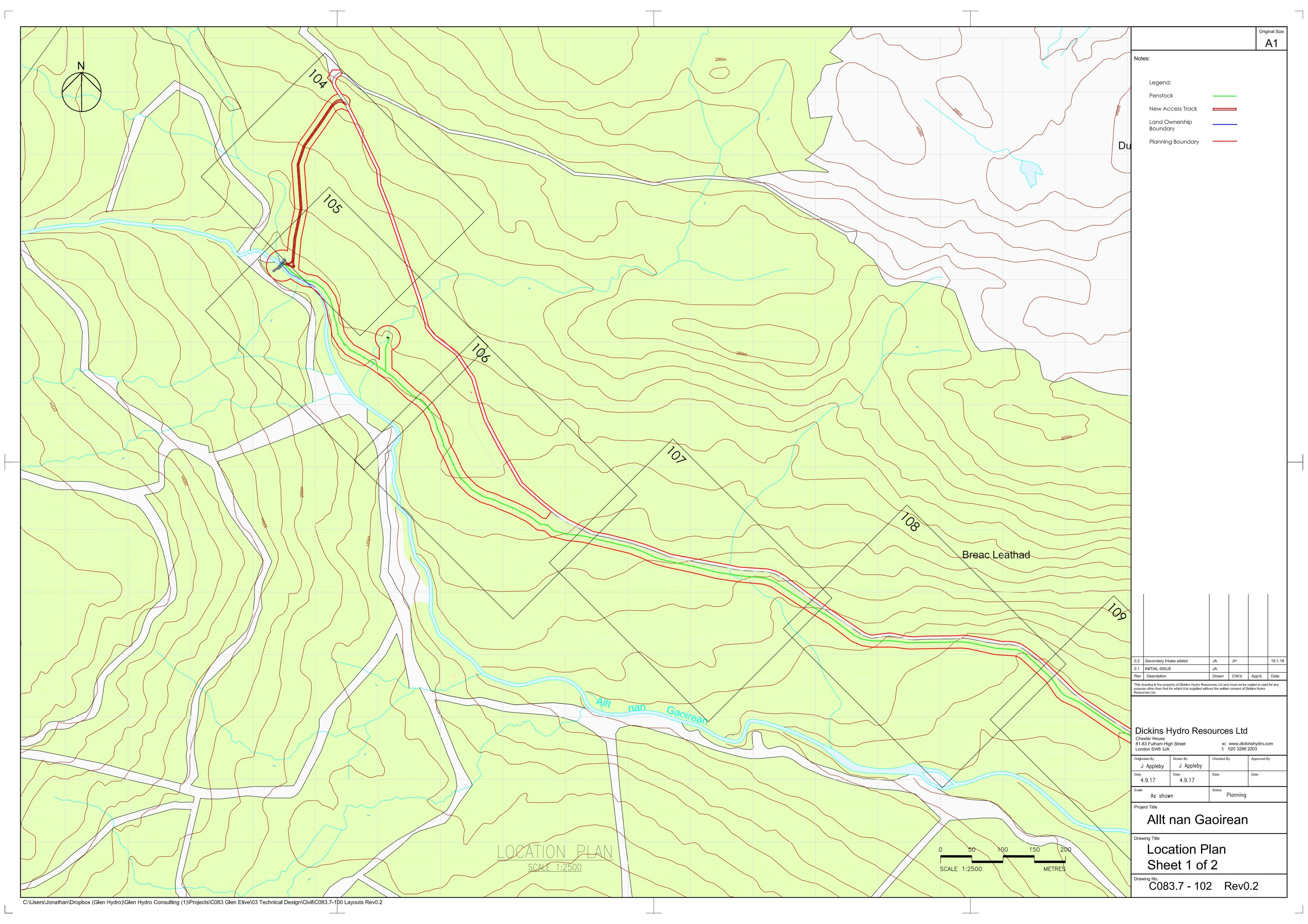
Based on the information provided and advice from Scottish Natural Heritage it is considered that the land take and likely habitat loss is minimal in relation to important eagle foraging habitat. If, worst case, all of the schemes were to be worked on concurrently then

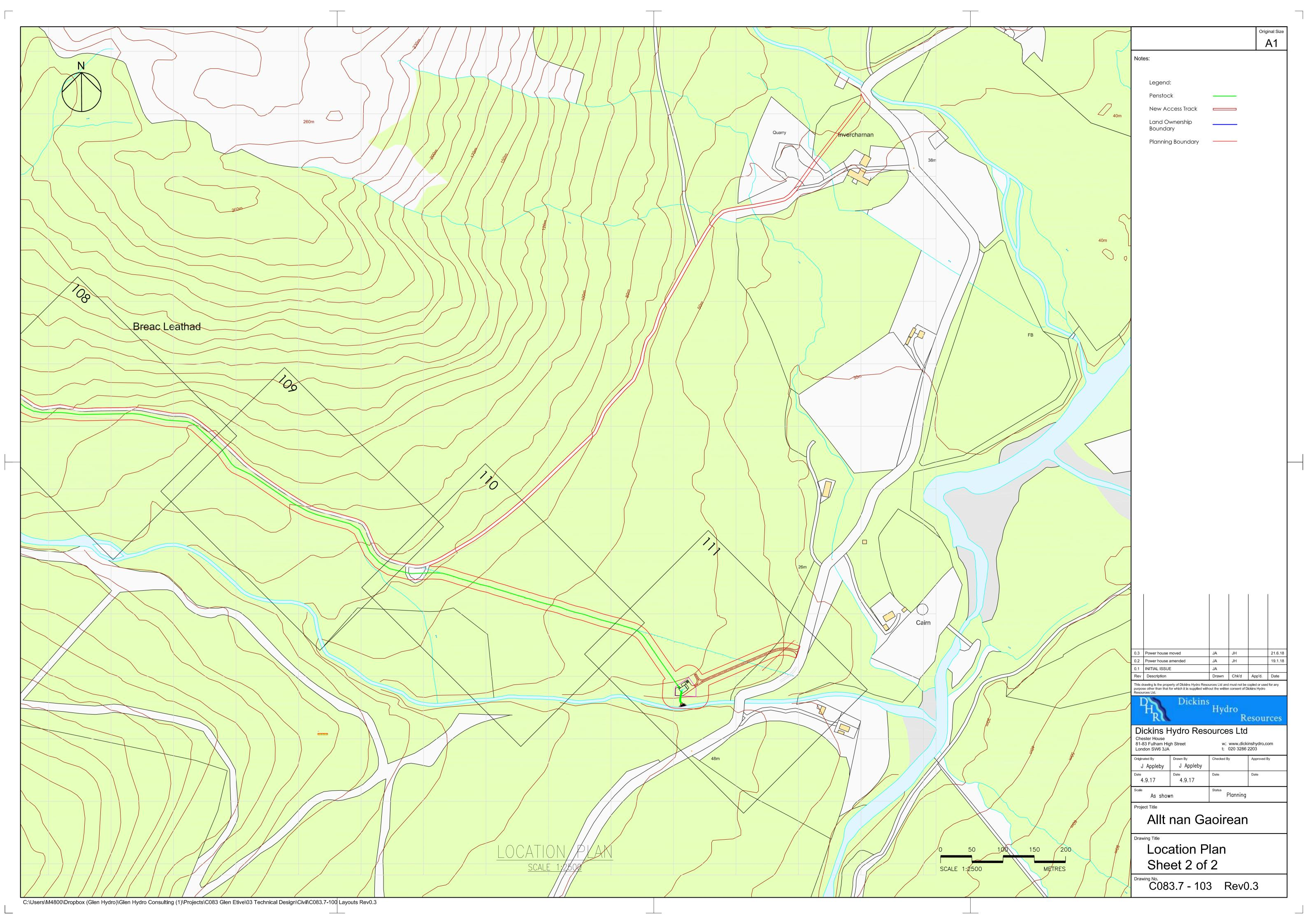
the levels of traffic and human activity in the wider area will be elevated above typical levels. However, recent and ongoing forestry works in the area, which was considered to be within acceptable levels, is considered comparable to activity from hydro construction. The Allt Gaoirean scheme itself is in the lower part of the glen and a reasonable distance from any nest sites in relation to the SPA.

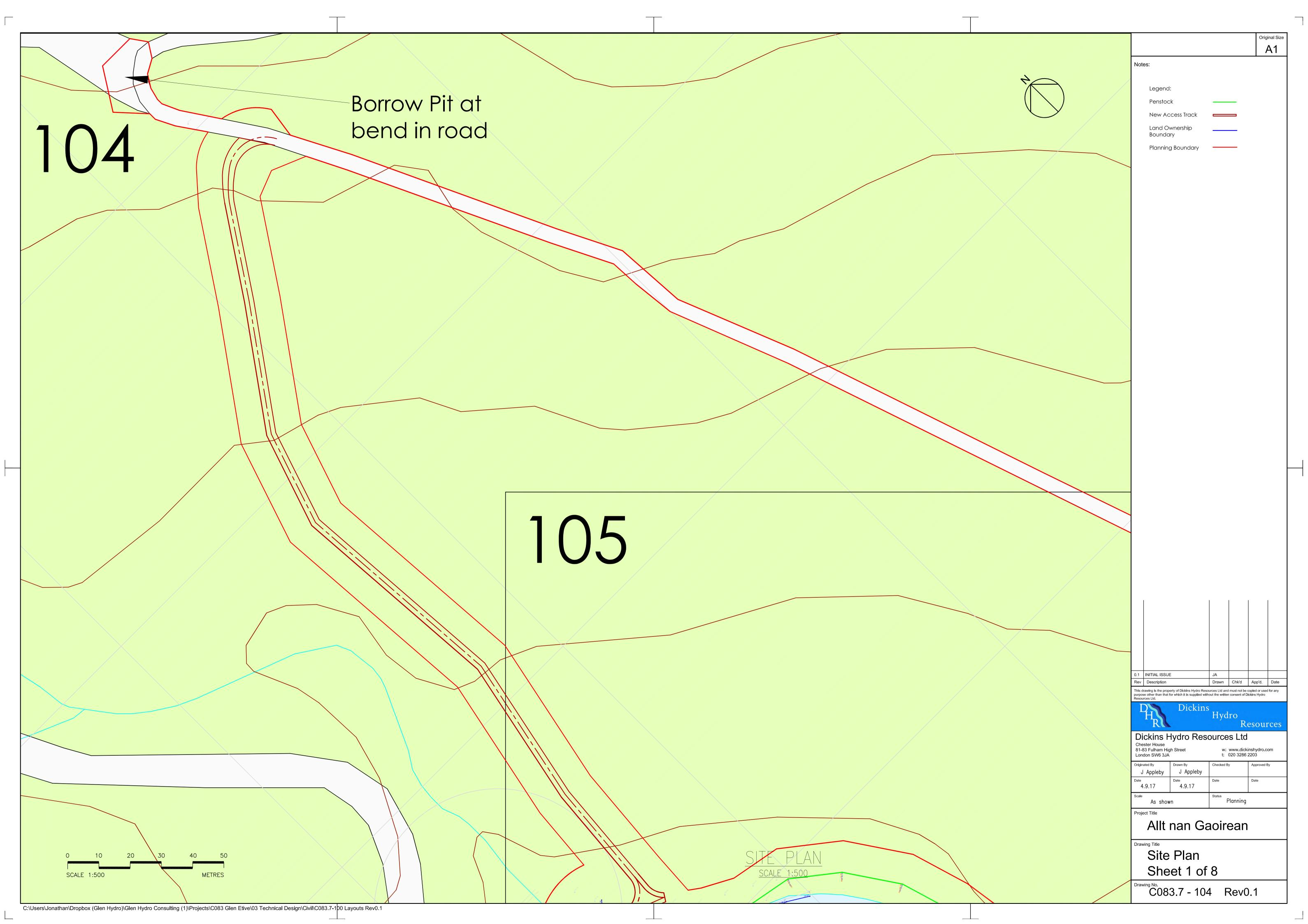
Conclusion

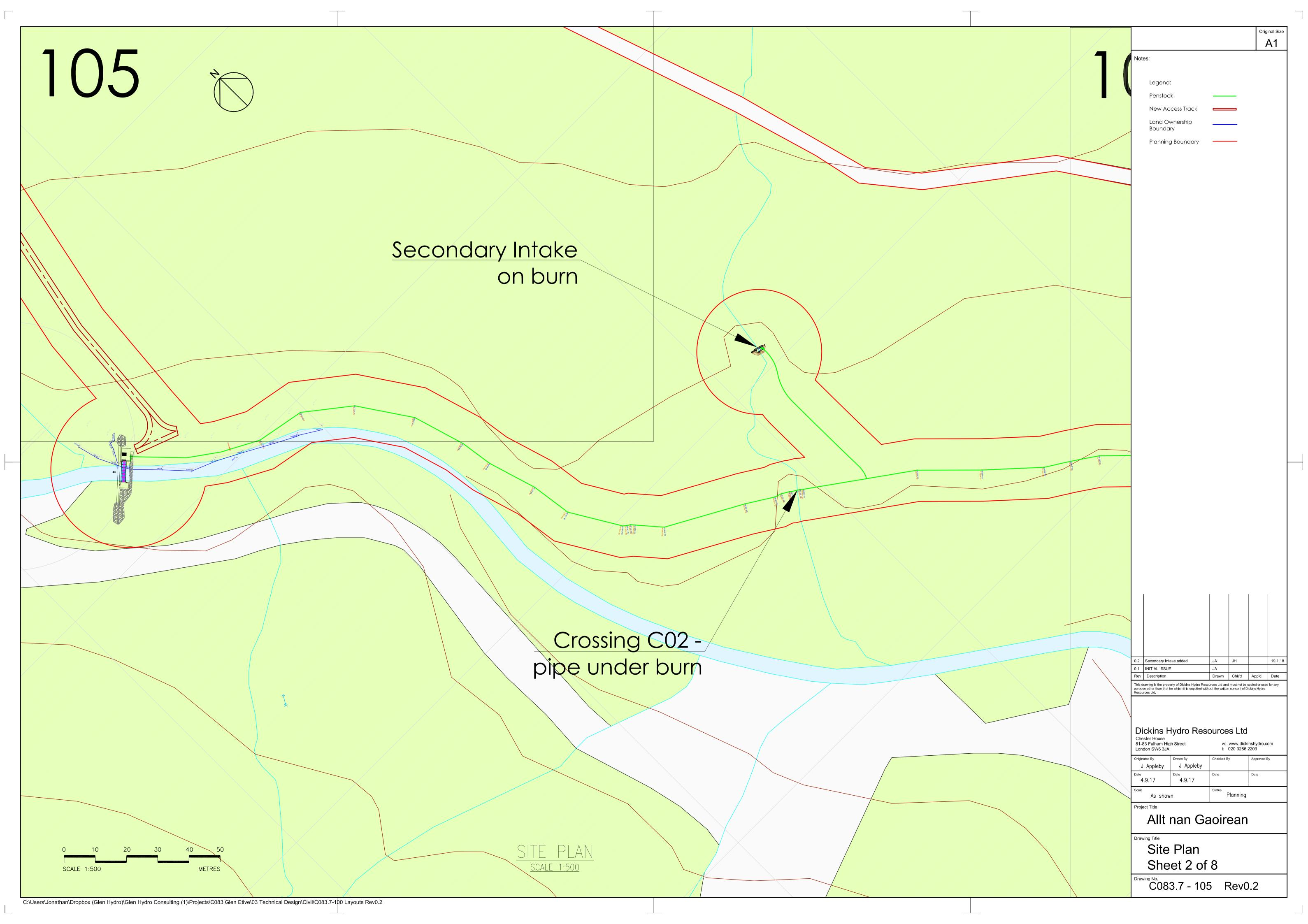
It is concluded that the proposal will not have an adverse effect on the integrity of the Glen Etive and Glen Fyne SPA, individually or cumulatively.

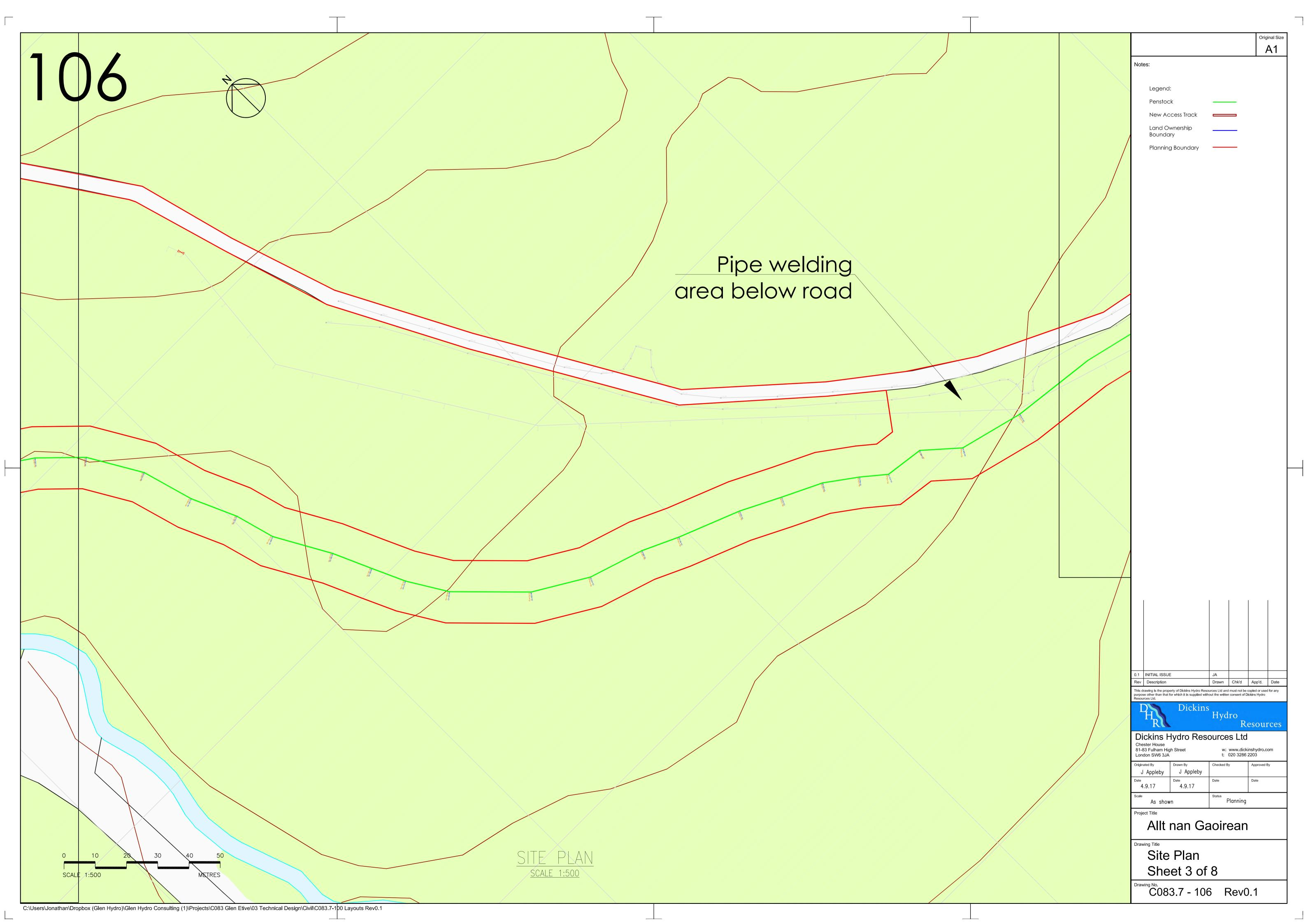


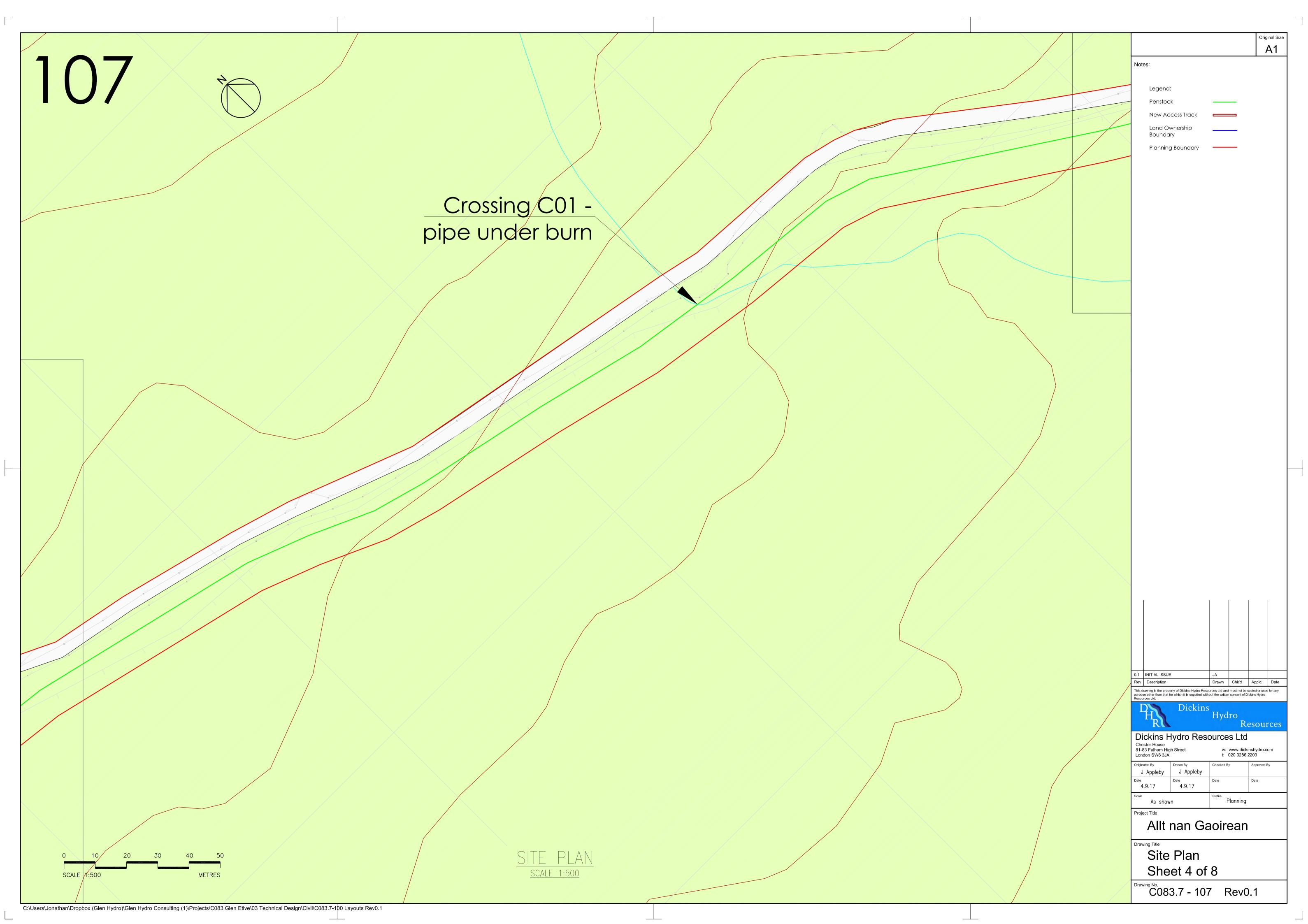


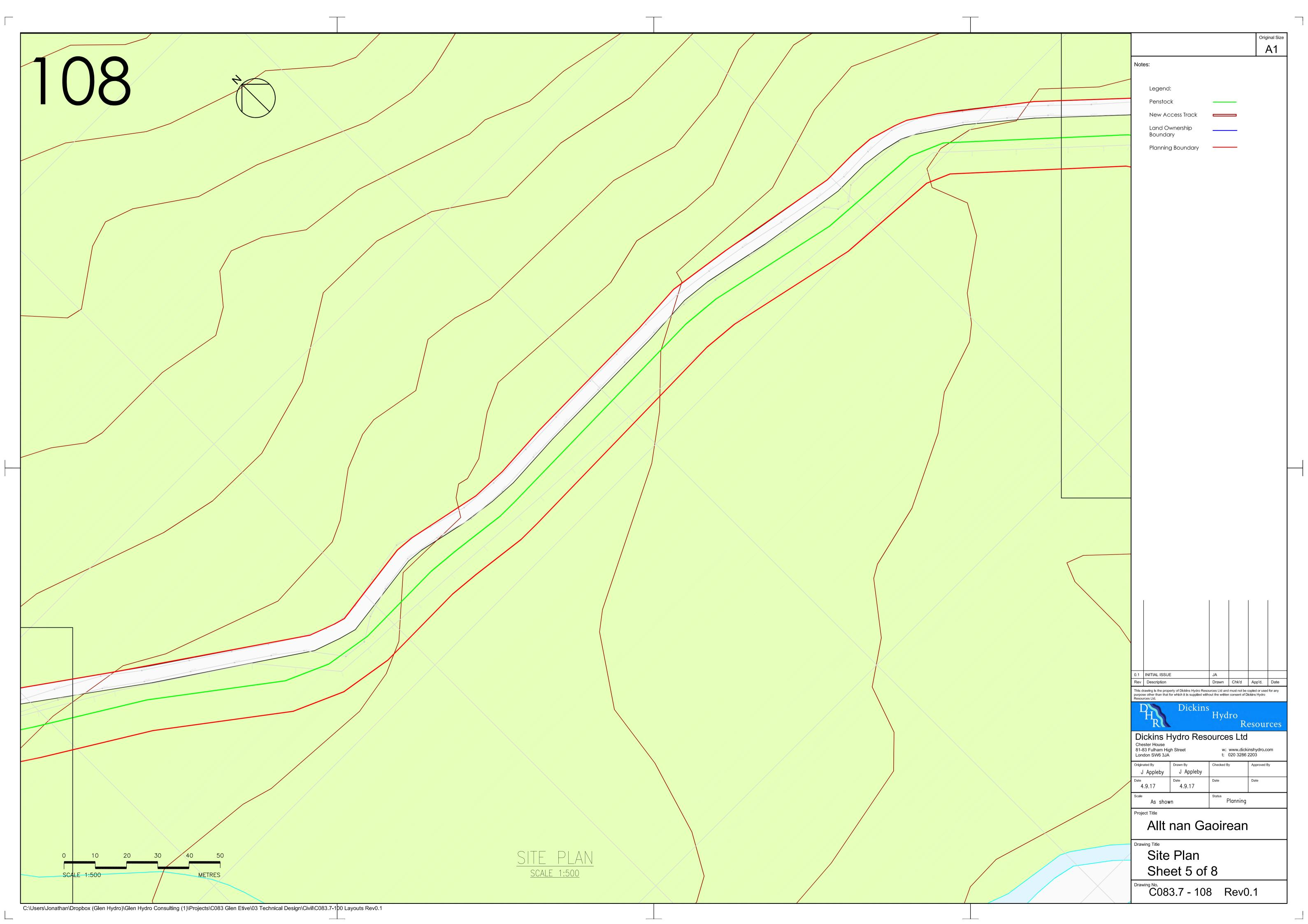


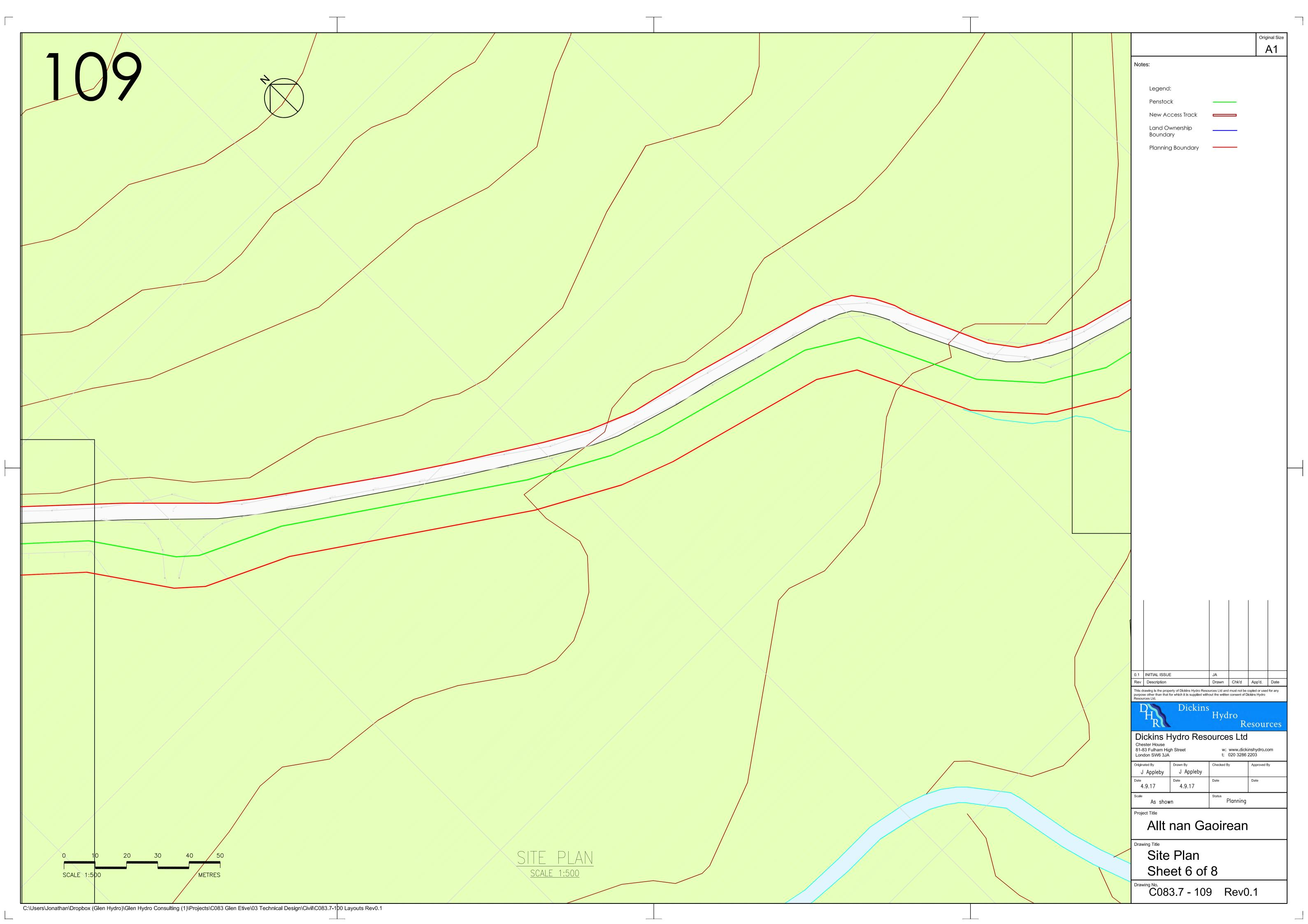


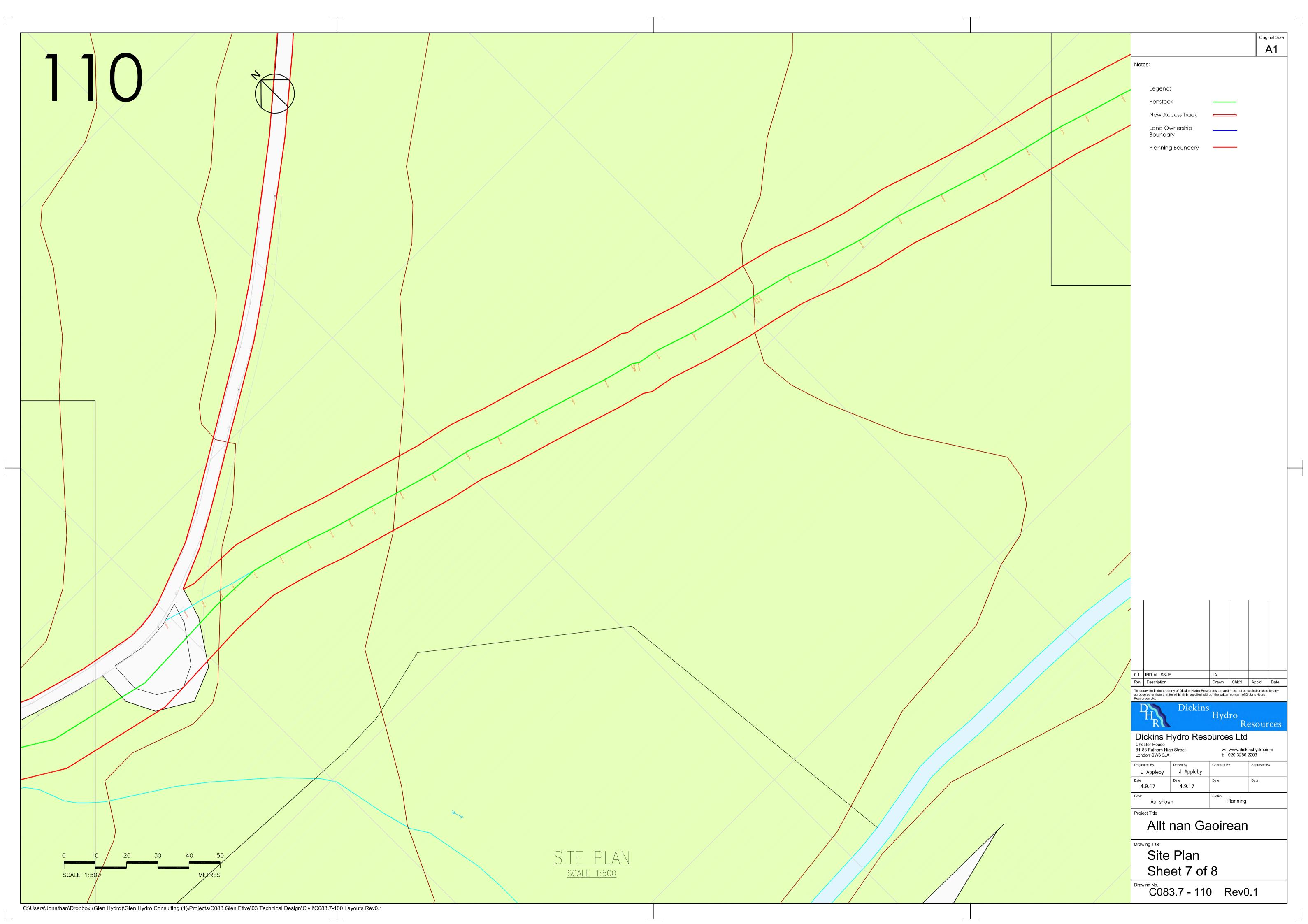


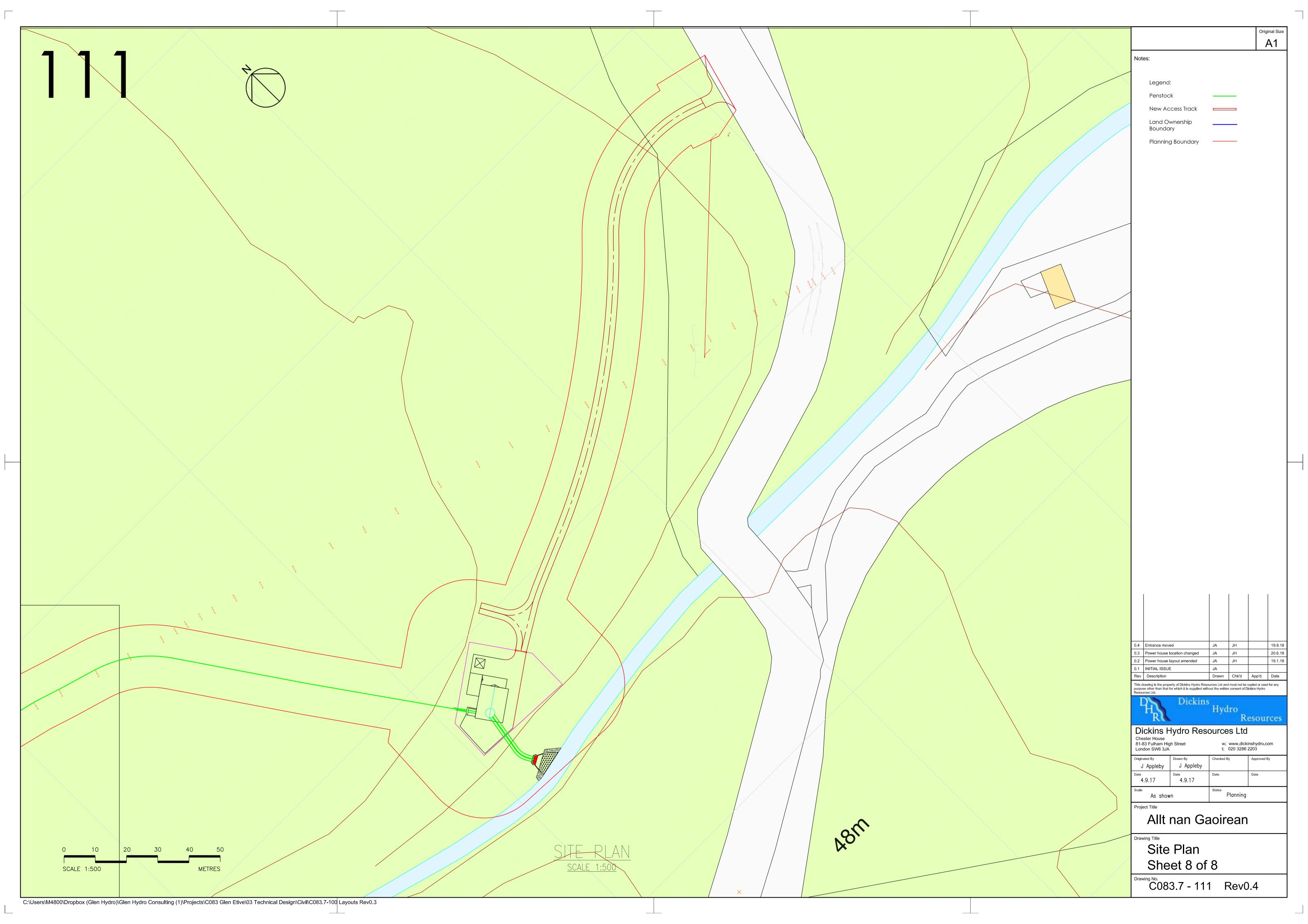


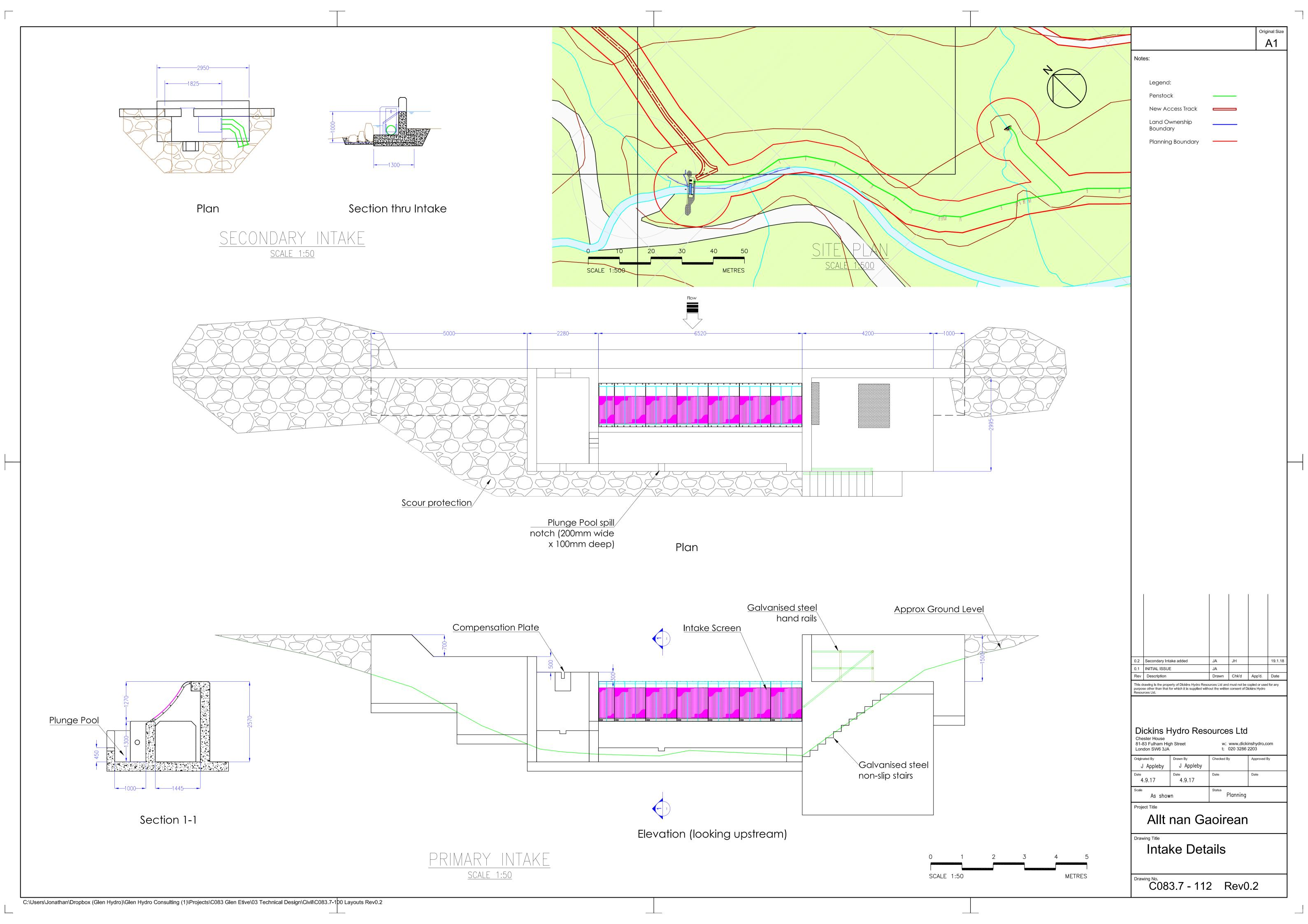


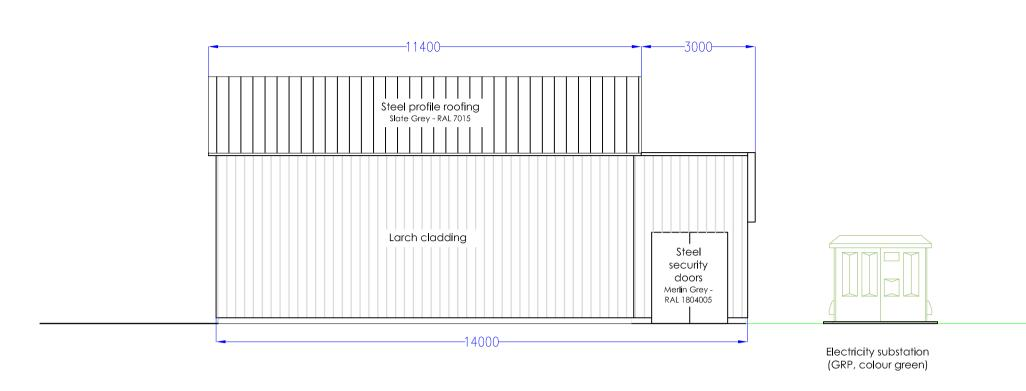




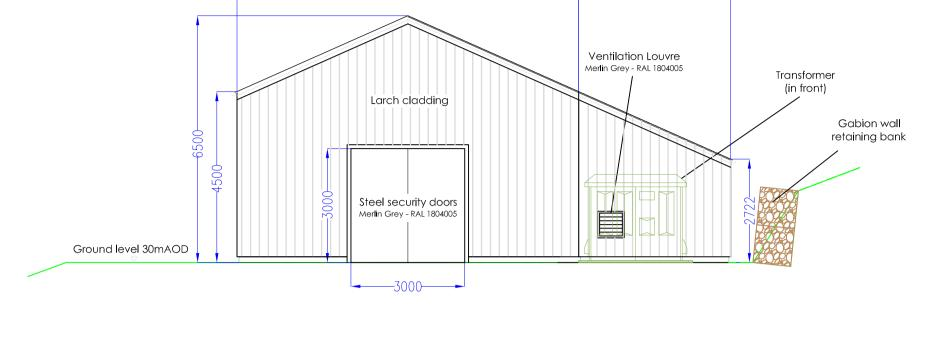




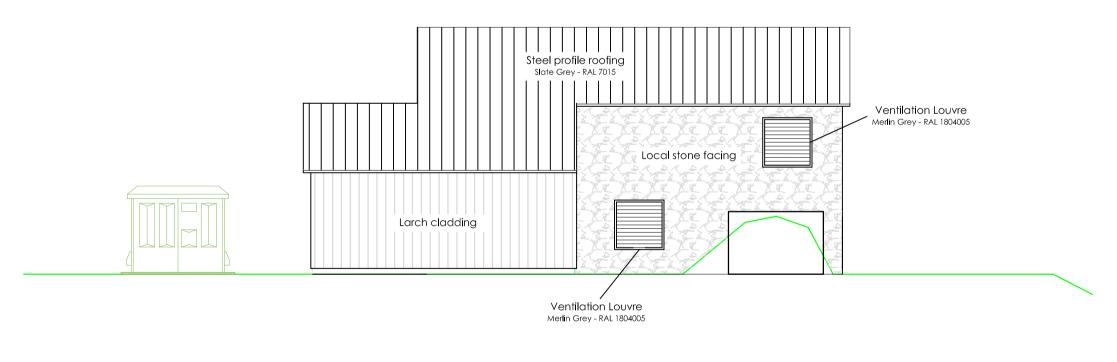




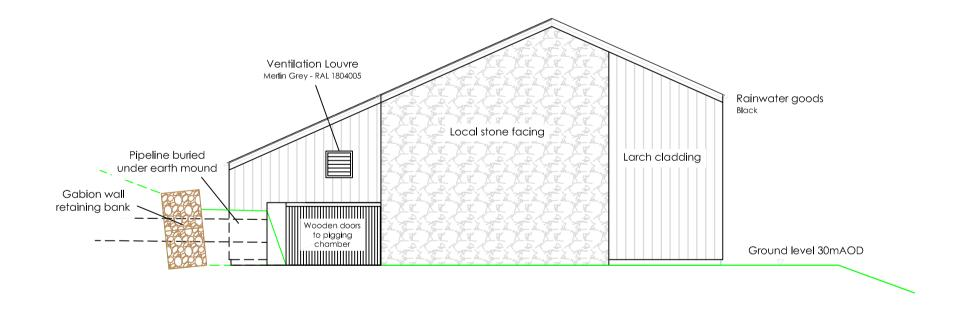
South East Elevation




North East Elevation



North West Elevation

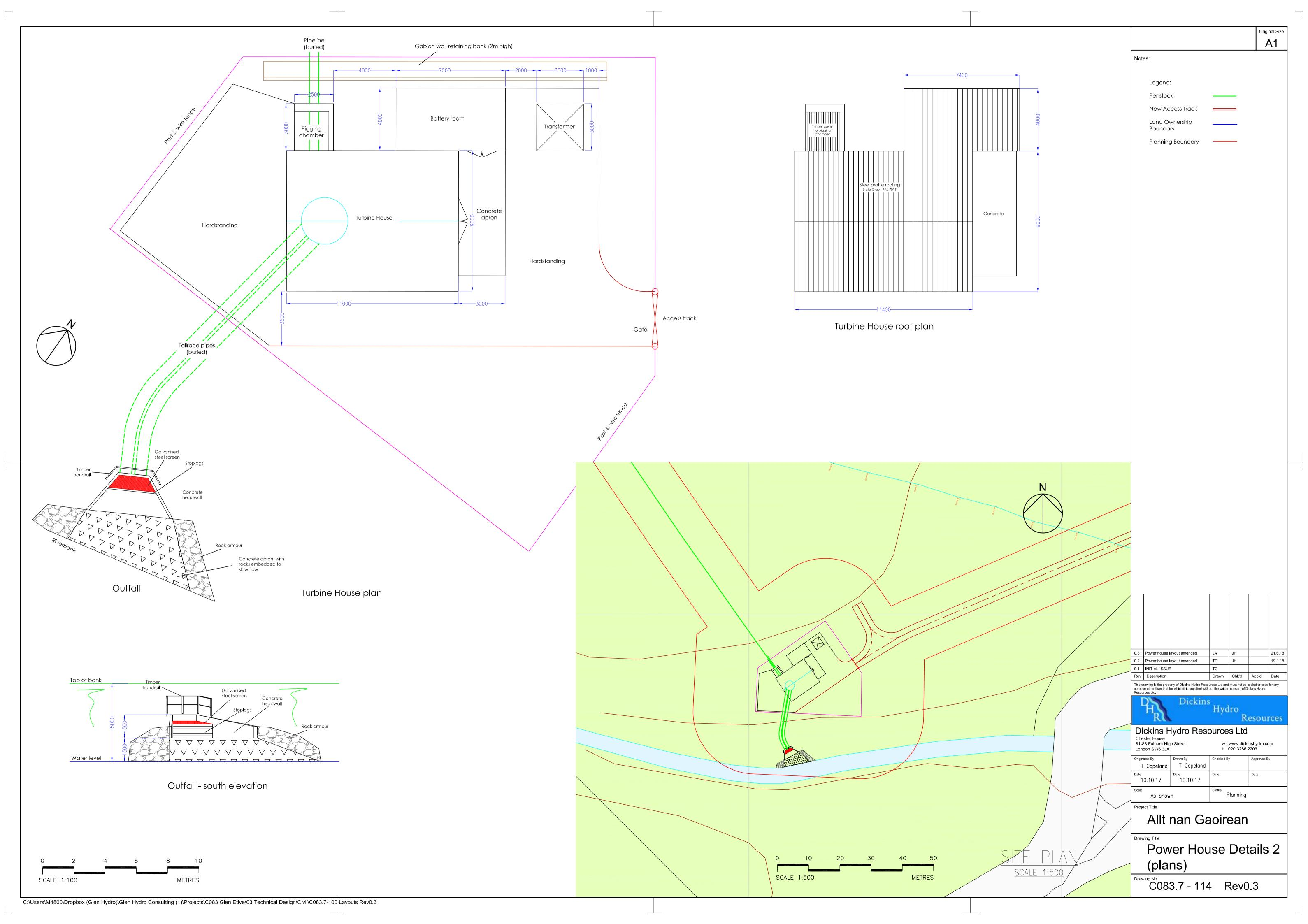


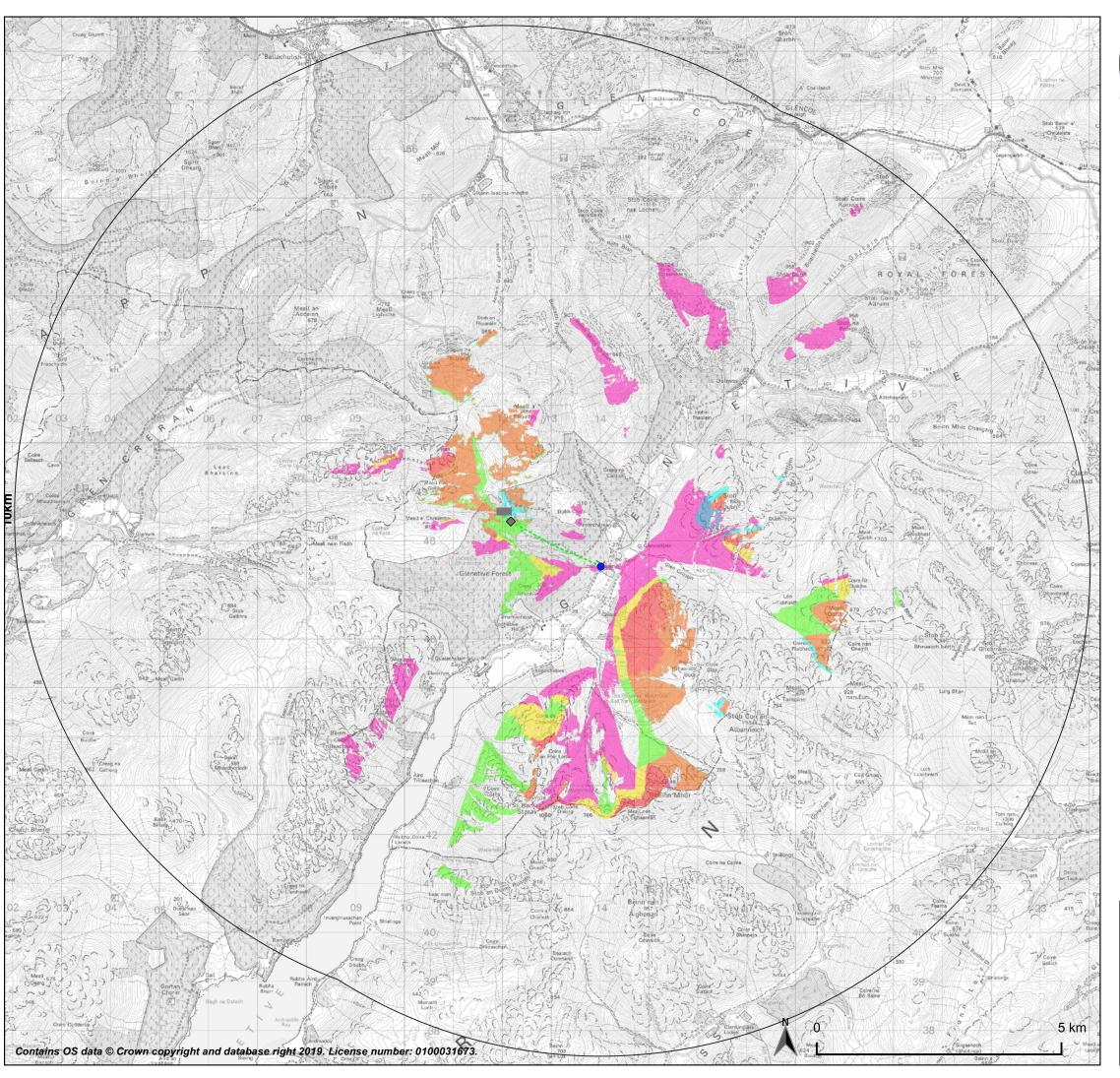
South West Elevation



0 2 4 6 8 10 SCALE 1:100 METRES

C:\Users\M4800\Dropbox (Glen Hydro)\Glen Hydro Consulting (1)\Projects\C083 Glen Etive\03 Technical Design\Civil\C083.7-100 Layouts Rev0.3







LEGEND

10km study area

Intake and powerhouse locations:

- Main intake
- Top-up intake
- Powerhouse

----- Indicative penstock/track route (not included in ZTV)

ZTV shading:

Powerhouse

Main intake

Powerhouse + Main intake

Top-up intake

Powerhouse + Top-up intake

Main intake + Top-up intake

Powerhouse + Main intake + Top-up intake

NOTE

This drawing shows the Zone of Theoretical Visibility ('ZTV') of all intakes and powerhouses.

The calculation assumes a powerhouse height of 5.0m and an intake height of 2.0m. The viewer height is 1.6m.

The calculation uses OS Terrain 5 gridded height data which has a 5.0m post spacing. The ZTV for each intake and powerhouse is restricted to a 10.0km radius of each point.

PROJECT:	GLEN ETIVE HYDRO
DRAWING TITLE: DRAWING NO: DOCUMENT SIZE: SCALE: DATE: DRAWN BY: APPROVED BY:	ZTV (Allt nan Gaoirean) 5.9 A3 1:76000 2019-01-24 MW DH