Agenda Item	6
Report No	BI/009/21

HIGHLAND COUNCIL

Committee: Black Isle

Date: 16 November 2021

Report Title: Inner Moray Firth Proposed Local Development Plan 2

Report By: Executive Chief Officer Infrastructure, Environment & Economy

Purpose/Executive Summary

1.1 This report sets out for approval the key elements of the second Inner Moray Firth Proposed Local Development Plan that relate to the area covered by this Committee. The relevant content, which is outlined in **Appendices 1 and 2** takes account of responses received during a consultation on a Main Issues Report for the plan undertaken from January to April this year. Members are asked to give approval to these elements of the plan to allow officers to create the Proposed Plan which will be published for public consultation in early 2022, with feedback from the consultation to be reported back to this Committee to help finalise the plan for adoption.

2 Recommendations

2.1 Members are asked to:-

1

- i. note the issues raised by respondents to the consultation on Local/City committee-specific matters and agree the recommended responses to these issues both as detailed in Appendix 1;
- ii. note the issues raised by respondents to the consultation on strategic matters and officer recommended responses both as detailed in Appendix 2 and recommend to the Economy and Infrastructure Committee the Local/City committee's view on these strategic matters;
- iii. note that additional supporting documents will accompany the publication of the Proposed Plan, including those outlined in section 3 below;
- iv. note that minor presentational, typographical and other factual updates and changes will be made by officers, with any material changes to be agreed in consultation and agreement with the chair of the relevant committee(s) prior to publication;
- v. in line with government guidance, to agree for the published Inner Moray Firth Proposed Local Development Plan to be treated as a material planning consideration in making planning decisions and providing advice; and
- vi. agree the approach to consultation outlined in section 7 of this report.

3 Implications

- 3.1 **Resource** resources to complete the statutory processes are allowed for within the Service budget.
- 3.2 **Legal** the Plan can be challenged in the courts but only on matters of process not planning judgment emphasising the need for the Council to continue to adhere to all statutory procedures throughout the Plan's progress so that the Council will have a defensible position in the event of any challenge.
- 3.3 **Community (Equality, Poverty and Rural)** An Equalities Impact Assessment (EqIA) screening report has been undertaken and placed on the Council's website and found that a full EqIA is not required. A large part of the Plan area is rural, and the Plan supports proportionate and sustainable development within these areas. It also promotes economic and other regeneration proposals within areas of poverty.
- 3.4 Climate Change / Carbon Clever the development plan has been and will be subject to several rounds of environmental assessment including all aspects of climate change, Habitats Regulations Appraisal (HRA) and Strategic Environmental Assessment (SEA). The SEA's Environmental Report continues to be formulated in close cooperation with the Consultation Authorities and is being updated to reflect that input.
- 3.5 **Risk** as Legal above.
- 3.6 **Gaelic** prior to publication, headings and a Member Foreword will be added in Gaelic.

4 Context

- 4.1 A Local Development Plan provides the land use planning framework for planning advice and decisions, but it also helps the Council, partners and communities to support changes and improvements across Highland and to achieve local and national outcomes. The second Inner Moray Firth Local Development Plan (LDP) (in the rest of this report simply referred to as the 'Plan') will become the principal, local, land use policy document in determining planning applications and other development investment decisions in the Inner Moray Firth area. The Plan area comprises the eastern part of Ross and Cromarty, Inverness-shire, Nairnshire plus a small, mainly unpopulated, part of Badenoch and Strathspey. It stretches from Garve in the west to Tain in the north and from Auldearn in the east to Tomatin and Fort Augustus in the south. At the end of the review process the Plan will replace the existing Inner Moray Firth LDP and will sit alongside the Highland-wide LDP and other planning guidance in providing a comprehensive suite of planning policy for the Plan area.
- 4.2 Any proposed development plan when published must represent a council's collective, 'settled view' on its choice of policies and development sites and the wider strategy for the area. Therefore, this is one of a series of reports to the six Local/City Committees that span the Inner Moray Firth Plan area seeking approval of the issues relevant to these areas. This will be followed by a final overarching report to the strategic committee to seek approval for a number of strategic elements of the Plan such as a vision, spatial strategy, outcomes and wider policy issues for the whole Inner Moray Firth area. These matters will be reported to the strategic committee for consideration and approval although Local/City Committees are asked to contribute any relevant views on these matters.

It should be noted that the Council's Indicative Regional Spatial Strategy approved by Members (as part of our contribution to Scottish Government's emerging National Planning Framework 4) has significantly shaped the preparation strategy and the outcomes to which it needs to contribute for people and communities in the area.

4.3 The Plan is being prepared under current but soon to be superseded planning legislation. For plans being prepared under current legislation Scottish Government has instructed that local authorities must publish their proposed development plans before the Scottish Parliament's approval of National Planning Framework 4, which is scheduled to happen sometime between March and June 2022. Therefore, the Highland Council has a short timeframe within which to confirm its collective position through the seven relevant committees or risk the significant work and consultation to date being deemed abortive.

5 Main Issues Report Comments

- 5.1 Following a consultation on the Main Issues Report (MIR) held between January and April 2021 officers have carefully considered all of the comments received. The full version of all comments received has been available on the Council's website since early June 2021. Members covering the IMF area were alerted to those comments at that time and can access them again in preparation for this Committee via this link. The issues raised in those comments are summarised in **Appendix 1 for settlement specific matters and in Appendix 2 for more strategic issues** together with a recommended response where it is relevant to the Plan's proposed content.
- 5.2 Over 1,400 comments have been received from 432 respondents which is a record total for any version of a Highland development plan, reflecting positively on the publicity undertaken and the online format for making comments. To ensure awareness of the consultation and the process for responding publicity included:-
 - a postcard mailshot to every household in the IMF area;
 - social media publicity;
 - an 'on request' hard copy alternative for reading and commenting on the MIR;
 - online videos to explain the Plan and how to comment; and
 - responses being accepted by email and conventional letter for those unable to access or use the online method.

The comments received are on a wider range of topics than usual which probably reflects that we've reached a more diverse audience than those reached by the traditional methods of paper press notice, public library deposit and village hall exhibitions.

6 The Proposed Plan

6.1 The Proposed Plan's substantive content relevant to this committee area is set out in the appendices to this report. **Appendix 1** details and justifies (taking account of comments received) the recommended development site choices, greenspace safeguards and Placemaking Priorities in the area. **Appendix 2** details and justifies (taking account of comments received) the recommended strategic content including the Plan's Outcomes, General Policies and Spatial Strategy (including the total housing land requirements and Hinterland boundary).

- 6.2 Vision & Outcomes a reordering of the Plan's outcomes is suggested in **Appendix 2** to better emphasise the Plan's lead aims of addressing the climate change and ecological emergencies whilst also enabling post pandemic economic recovery.
- 6.3 Settlement Hierarchy the hierarchy is recommended as tabulated in **Appendix 2** with the suggested reclassification of Cawdor, Contin and Inchmore as 'Growing' rather than 'Main' Settlements. This means a lower level of expected growth within these villages than that envisaged in the approved development plan to reflect their constraints.
- Housing Land Requirements a minimum target of around 8,500 homes over a 10-6.4 year period are proposed with roughly 6,000 of these expected to be built on sites allocated in the Plan. The Plan seeks to increase the proportion of these that will be built in environmentally sustainable and economically viable locations and that will be affordable, self-built and/or adapted for the ageing population. The table in **Appendix 2** breaks this target down by Housing Market Area. These figures are derived from base figures produced within a Highland-wide Housing Need and Demand Assessment (HNDA), which will be a supporting document accompanying the Plan's publication. At the time of writing, the HNDA approval process is moving towards completion with the final figures expected to be reported to the Economy and Infrastructure Committee in December 2021. A few wholly new housing development sites have been suggested in response to the Main Issues Report. These should have been made at the Plan's Call for Sites stage and therefore have not been considered in any detail in this report and its appendices. There is no exceptional justification for the inclusion of any of them particularly since they haven't been subject to public comment and environmental assessment. The site allocations in the Plan are considered to have sufficient flexibility to accommodate the minimum identified Housing Land Requirement based on the current national guidance. The Housing Market Partnership, which is a group of senior planning and housing officers, has overseen the HNDA process and inputted policy-based adjustments to the requirement totals to put forward a comprehensive case that all justifiable housing need and demand is included in those totals, working within this national guidance. Further work is being carried out to assess housing need for economic growth.

In addition, the plan outlines measures that aim to increase and expedite the delivery of affordable housing. However, the Partnership remains concerned that wider circumstances and factors may constrain the delivery of sufficient affordable unit completions because of the challenges of acquiring, reserving, and/or servicing land for affordable housing within defined cost constraints when competing with private sector interest in the same sites and where landowners may have artificially high expectations of land values. The Partnership is looking to make enquiries about how these wider national factors might be addressed in Highland including national policies, wider social infrastructure funding (e.g., forward funding of new schools) and/or legislation. Officials are seeking discussions with the relevant Scottish Government officers and Ministers to progress this issue.

6.5 Spatial Strategy – the Map in **Appendix 2** is a visual expression of the broad spatial priorities, settlement hierarchy and infrastructure projects for the Plan area. This strategy should assist in promoting a more coordinated approach in matching new development to infrastructure and community facility investment both corporately across the Council and with external stakeholders.

- 6.6 Hinterland Boundary no change is recommended except a minor expansion at Belivat Nairnshire. The majority of comments received on the Main Issues Report support the status quo in respect of this issue. Any contraction of the boundary would run contrary to the Council's aspiration to reduce unnecessary and unsustainable travel choices.
- 6.7 General Policies several new or updated (relative to those contained within the Highland wide Local Development Plan (HwLDP)) General Policies are being proposed for the Plan area. These are detailed in Appendix 2 with a brief summary of comments received on these topics and a justification for the proposed approach. These have been influenced by the Council's input to National Planning Framework 4 and its likely content. The policies give new or greater emphasis to climate change, placemaking, greenspace, sustainable travel, increasing affordable/ageing population/self-build housing, biodiversity, and town centre recovery. These new/amended policies will update (not supersede) those in the HwLDP but will be given primacy by the Council in the application of these policies when the Plan is adopted.

6.8 Settlement-Specific Matters

Our proposed approach to these strategic matters has influenced our place-based recommendations; i.e., our Placemaking Priorities and development site choices.

- 6.9 This place-based content within the committee's area is set out in **Appendix 1** and is summarised in the following paragraphs.
- 6.10 In Avoch, only those sites with longstanding, in principle, support for development are retained. The harbour would benefit from improvement to support existing activity and land at Muiralehouse is the least constrained option to support additional local employment, community and other facilities. Other sites are not supported because they have a combination of visual, landscape and road capacity constraints and/or are not required to meet forecast need/demand. This includes land adjoining the existing industrial estate which attracted significant, well justified, negative consultation responses.
- 6.11 In Cromarty, land at Sandilands is the best candidate for expansion because of its centrality and visual containment. However, it has road access limitations an effective solution to which requires the reconfiguration of the Victoria Hall recreational facilities. There is local opposition to such reconfiguration, and it would impose additional development costs. The site should be extended to include the Barn, but this isn't a practicable, principal, vehicular access route. To preserve the prospects of at least one effective housing site, land south of the manse is also proposed. The landowner has shown a willingness to commit to structural landscaping, active travel improvements via the Paye and plots for self-build by local people. The site is peripheral to the community and has landscape sensitivities but is the next best, effective option. Otherwise, only smaller scale infill development below the raised beach is likely to be acceptable including land for visitor management facilities at Bayview Crescent. A more positive description of the town's development prospects will be added as requested by respondents.

- 6.12 In <u>Culbokie</u>, only support for completion of already permitted sites, a brownfield redevelopment opportunity and completion of established infill sites is recommended. Sites CU01 and CU02 benefit from planning permission and provide for a mix of uses in a location as close as possible to the centre of the village. Land adjoining the old primary school is previously developed and underutilised. Land at and south of Fowler's Croft is part developed and part serviced. Additional / amended Placemaking Priorities are proposed to reference other issues raised in the consultation.
- 6.13 Similarly, in <u>Fortrose and Rosemarkie</u>, only previously earmarked and/or permitted development sites are recommended. Land at Ness Gap and Greenside Farm benefits from planning permission and/or allocation in the current approved development plan. The Ness Gap land not already earmarked for housing development could be suitable for either community or relocated retail use. The Council's capital programme makes no current financial commitment to extend the cemetery so the land should not be specifically earmarked for this purpose. Additional / amended Placemaking Priorities are proposed to reference other issues raised in the consultation.
- 6.14 In Munlochy, it is also proposed to constrain future development potential to the completion of existing allocated and permitted sites. The recommended sites benefit from allocation in the approved development plan and/or a planning permission. They are also relatively unconstrained for example 3 of the 4 sites could utilise existing road and foul sewer access/connection points. Redevelopment of the site north of the A832 should lead to a net environmental improvement. Otherwise, there is no quantitative need for the additional suggested sites and their scale would compromise local network and facility capacities. Site ML03 at Station Brae may not be required for a relocated school so it should be reserved for a broader range of community uses.
- 6.15 In North Kessock, officers are recommending a limited development on land to the west of the village. Because it lies at the northern gateway to the City of Inverness, North Kessock could also play a strategic role in managing travel and visitor impacts by accommodating a Park and Ride facility and a campervan servicing site. Land at Bellfield Farm (East) benefits from a previous development allocation and is unlikely to be feasible for business/commercial development in connection with a golf course. It may still support commercial or community use together with limited housing development. Land adjoining the A9 junction is the optimum location for an interceptor park and choose/ride site to encourage changes to more sustainable travel modes. Similarly, the existing A9 northbound car park and adjoining land is underutilised and could better manage the impacts of campervan visitor demand. Further development allocations are not justified in infrastructure, facility and environmental capacity terms. Woodland and other site-specific constraints to the allocated sites can be mitigated by implementation of defined developer requirements for each site.
- 6.16 It is proposed to only promote very limited infill development at <u>Tore</u> because of the Plan's spatial strategy of directing significant development to sustainable and viable locations. Land at Woodneuk benefits from a recent planning permission, would infill a cluster of existing development and is close to the primary school. Tore is a competitive location for industrial and storage uses, and existing enterprises may require to be expanded. Treed land north of the grain mill has potential to absorb expansion of existing operations including larger scale buildings into the local landscape. There is no quantitative requirement for the scale of expansion proposed by Springfield and the necessary upgrading of infrastructure and community facility capacities is very likely to be unviable.

7 **Proposed Consultation Arrangements**

- 7.1 It is suggested that the Proposed Plan be subject to an 8-week consultation period. In order to allow sufficient time to bring together the Plan - including factual updates and amendments, artwork, preparation of supporting documentation, neighbour notification and possible printing - it is proposed to publish in early Spring 2022. The opportunity to contribute to the consultation will be publicised in local and social media and the Council's website. Immediate neighbours of all sites specifically identified within the Plan will also be notified in line with government legislation.
- 7.2 Given the good number of responses to the Main Issues Report it is suggested that similar methods of consultation are used – i.e., targeted use of social media, hard copy mailshots, together with more conventional methods of a paper press notice and telephone assistance for those not online so that they can request hard copy options to read and comment on the documents. We will consider face-to-face meetings if the Scottish Government advice in the Spring of 2022 allows such events.

8 **Next Steps**

8.1 Following the consultation period on the Plan, Members will be briefed on representations received. Any party whose comments do not align with the Council's 'settled view' will have an opportunity to have its opinions heard at Examination (similar to a public local inquiry) by an independent Scottish Government appointed Reporter, who then makes binding recommendations on the Plan's final, adopted content.

Designation: Executive Chief Officer Infrastructure, Environment & Economy

Date: 21 October 2021

Authors: Scott Dalgarno, Development Plans Manager

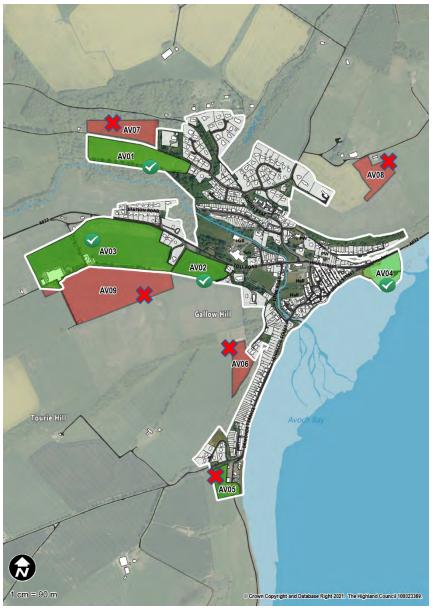
> Tim Stott, Principal Planner Julie-Ann Bain, Planner Douglas Chisholm, Planner Craig Baxter, Planner Matthew Hilton, Planner Lynn MacKay, Planner

- Background Papers: 1. Inner Moray Firth LDP: Main Issues Report: January 2021;
 - 2. Comments Received on Main Issues Report: January to April
 - 3. Inner Moray Firth LDP: Strategic Environmental Assessment: draft Revised Environmental Report: November 2021;
 - 4. Inner Moray Firth LDP: draft Revised Transport Appraisal: November 2021; and
 - 5. Inner Moray Firth LDP: draft Revised Equalities Impact Assessment: November 2021

The above information is available at: www.highland.gov.uk/imfldp

APPENDIX 1: BLACK ISLE COMMITTEE: SETTLEMENTS

AVOCH



Summary of Issues Raised in Comments (30 comments)

- Objections to AV05 because: inadequate road capacity; road safety without pavement; HGV traffic; built heritage impact; visitor impacts; no pavement; will reduce active travel (AT); better connected site at Muiralehouse; adverse impact on Placemaking; Safer Routes to School; poor public transport connectivity for employees; physical impact on weak bridge; physical traffic management measures impracticable; impact on Ormonde Hill walk; and, noise pollution.
- Concern that development at AV04 will have adverse built heritage impact.
- Objections to AV06-AV09 because: loss of greenspace; amenity; adverse visual/landscape impacts; inadequate road capacity across Black Isle; and, will only increase commuting.
- Objections to AV03 because: excessive, sprawling and outwith AT range of village facilities.
- Landowner agent support for AV01, AV05 no reasons stated.
- Avoch should be Tier 4 not 3 and Black Isle kept rural, lack of local jobs, poor road network, lack of school capacity.
- Much stronger reference to Avoch-Munlochy AT link needed including consideration of CPO/Path Order.
- Avoch & Killen Community Council object to AV01 because of road capacity, school capacity, affordability & drainage. AV03 too big, not sustainable and will lead to loss of greenspace.
 Object to AV05 for same reasons as above. Wish to keep and expand school in situ. Developer contributions should be used to upgrade existing play facilities. List greenspaces for protection.
- NatureScot suggest careful mitigation required for any dredging at AV04 to safeguard nature interests.
- Landowner agent support for AV03 deliverable, serviceable and any adverse impacts can be mitigated. Proposal for 130 homes, business and community. Also support AV05 (no reasons stated).

- The proposed allocations are supported because they benefit from longstanding, in principle, support for development. The harbour would benefit from improvement to support existing activity and land at Muiralehouse is the least constrained option to support additional local employment, community and other facilities. Site AV01 benefits from a previous planning permission and a current allocation and application. Site AV02 is under construction.
- Other sites are not supported because they have a combination of visual, landscape and road capacity constraints and/or are not required to meet forecast need/demand.
- Settlement Development Area (SDA) drawn in to exclude allocations that are not confirmed.

- To limit new development to existing planning permissions and land allocations.
- To add extra primary school capacity.
- To improve linkages between new development west of the village and village centre facilities.
- To protect the character of Avoch's central conservation area and its wooded margins.
- To seek developer contributions and other funding towards the provision of a strategic active travel link between Munlochy and Avoch.

Recommended Development Sites

Site Name	Acceptable Use(s)	Indicative 10 Year Housing Capacity
Rosehaugh East Drive	Housing	30
Memorial Field	Housing	46
Muiralehouse	Housing, Business, Community, Industry	80
Harbour	Business / Tourism (harbour related only)	n/a

Greenspaces Map

We propose that the Plan's new Greenspace General Policy (see Appendix 2) applies to the areas indicated on the map below.





Summary of Issues Raised in Comments (18 comments)

- Residents disagree with text's negative outlook for town. Should reference increased population, homeworking, good range of local facilities and tourist attractors, and employment prospects at Nigg.
- Affordable housing needed to retain and attract young people and families. Desire for control on holiday/second homes.
- Landowner and other support for CMO3
 especially for affordable housing (AH) and/or self
 build, other development already breached
 raised beach, close to centre, home working
 means less commuting, adequate sewerage
 capacity, offer of publicly accessible greenspace.
- Support for CM02 but should be bigger to meet known demand, concerns about landfill contaminated use, Business (B) use on balance of site.
- Plan should reference vital role of Nigg ferry as a sustainable tourism resource linking to NC500 for Cromarty & Black Isle.
- Support for CM01 but design crucial. Want less intensive development because road access can't be improved without adverse impact.
- NatureScot seeks safeguarded and enhanced Green Networks (GNs) to connect the parts of the town.
- Cromarty & District Community Council oppose CM03, support CM01 for AH & community use, CM02 should be for campervans and/or AH only. Seek better public transport, facilities, ferry service and infrastructure capacity.
 Suggest redrawing school catchments. Victoria Park & Links should be greenspaces.
- Owner requests CM01 extended to include Sandilands Barn for B and Community use.
- Support for improved ferry, bus, Active Travel (AT), EV charging, growing spaces links/facilities.

- Land at Sandilands is the best candidate for expansion because of its centrality and visual containment. However, it has road access limitations an effective solution to which requires the reconfiguration of the Victoria Hall recreational facilities. There is local opposition to such reconfiguration and it would impose additional development costs. The site should be extended to include the Barn but this isn't a practicable, principal, vehicular access route. To preserve the prospects of at least one effective housing site, land south of the manse is also proposed. The landowner has shown a willingness to commit to structural landscaping, AT improvements via the Paye and plots for self build by local people. The site is peripheral to the community and has landscape sensitivities but in the Council's view, is the next best, effective option. Otherwise, only smaller scale infill development below the raised beach is likely to be acceptable including land for visitor management facilities at Bayview Crescent.
- Amend preamble text to reference Nigg Ferry as sustainable tourism resource and journey to work plus homeworking.
- Enhancement of GNs to improve internal connectivity of town.
- Add contamination assessment for development of CM02.
- Extend Settlement Development Area to enclose CM03 and town-side land.

- To support growth via suitable infill development below the raised beach.
- To control the scale of growth within the limits of sewerage capacity.
- To encourage the sensitively designed development of the central Sandilands site or if it continues to prove ineffective then land south of the manse.
- To protect and enhance the town's heritage assets notably the conservation area, links and wooded margins. These wooded green networks should accommodate active travel routes to enhance the internal connectivity of the town.

Greenspaces Map

We propose that the Plan's new Greenspace General Policy (see Appendix 2) applies to the areas indicated on the map below.



Recommended Development Sites

Site Name	Acceptable Use(s)	Indicative 10 Year Housing Capacity
Sandilands	Housing, Community Business	33
Bayview Crescent	Community Business	n/a
South of Manse	Housing, Community Business	25



Summary of Issues Raised in Comments (13 comments)

- Support for Community use on CU03 toilets, seating different views on Business/Housing.
- Some disagreement that public transport viability be used as a factor in deciding Culbokie's place in the settlement hierarchy.
- Opposition to CU04 inadequate infrastructure capacity, poor public transport connectivity, traffic congestion, too far from village core.
- One objection to more Active Travel (AT) links at the expense of driver journey times.
- Opposition to CU05 loss of green centre of village.
- Support for CU05 but only for Business (B)/Community.
- Concern about misuse of Culbokie Wood greenspace.
- Ferintosh Community Council (CC) and others request a more positive description of village —
 'consolidation', not dormitory, not poor microclimate, more AT and electric vehicle (EV) investment and measures to reduce need to travel, more housing tenure diversity, Local Place Plan.
- Two views that Culbokie is appropriate for significant but central growth to the forest edge because it has good infrastructure capacity, home working & EV are the new norm and could accommodate self-build by local families.
- Ferintosh CC support Culbokie as Tier 4 settlement, support CU01 & CU02, CU03 for Community use only, object to CU04 & draw Settlement Development Area (SDA) in, object to CU05, balance of CU7 for greenspace, seek more (listed) protected greenspaces.
- Support CU03 for B use.
- Neighbour desire to identify land between 13 and 15 Rowan Drive as greenspace.
- NatureScot seek enhancement of local greenspaces and Green Networks (GNs).
- Landowners seek retention of CU04 and its expansion for Housing and B use because housebuilder interest, quantitative need, close to facilities and will help reverse population decline.

- Only support completion of already permitted sites, a brownfield redevelopment opportunity and completion of established infill sites. Sites CU01 and CU02 benefit from planning permission and provide for a mix of uses in a location as close as possible to the centre of the village. Land adjoining the old primary school is previously developed and underutilised. Land at and south of Fowler's Croft is part developed and part serviced.
- Additional / amended
 Placemaking Priorities to:
 reference the need for
 improved AT connections
 through the village, to and
 across the A9 and to local
 greenspaces; to a community
 transport scheme; to support
 enhancements of local GNs &
 greenspaces; and a more
 positive description of the
 village. All to respond to
 comments received.
- Draw in SDA to exclude CU04 site because availability issues, peripheral and better adequate alternatives. Draw in SDA to exclude open field to south of Carn Mor.

- To consolidate the village by completion of infill development sites.
- To promote and seek contributions towards better active travel connectivity within the village and to the A9 and for a community transport scheme.
- To limit the scale of new development in line with the village's limited infrastructure capacity.
- To promote a mix of housing, business and community sites in central locations.
- To retain and enhance the greenspace and green networks in and around the village.

Greenspaces Map

We propose that the Plan's new Greenspace General Policy (see Appendix 2) applies to the areas indicated on the map below.



Recommended Development Sites

Site Name	Acceptable Use(s)	Indicative 10 Year Housing Capacity
North of Cairns	Housing	33
North of Schoolcroft	Housing	20
South of Village Store	Housing, Community, Business	6
East of Former Primary	Community, Business	n/a
School		

FORTROSE & ROSEMARKIE



Summary of Issues Raised in Comments (11 comments)

- Opposition to any further significant development because of a lack of infrastructure capacity (notably road capacity)
- Coalescence of Fortrose & Rosemarkie should be resisted.
- Developer support for new primary school on Ness Road site.
- Request for more traffic management, seasonal overflow parking and enforcement.
- Retail operator and developer agent request for larger store on Ness Road site to provide better local choice, reduce leakage and more local jobs. They argue Ness Gap alternative site unsuitable as less likely to attract passing trade and servicing more problematic.
- Objection to any Plan reference to development potential at Raddery.
- Disagreement with the Plan assumption that improving public transport to the eastern Black Isle is not cost effective.
- Support for Placemaking Priorities (PPs) as written.
- Landowner support for FR02 effective, planning permission, legal agreement and serviceable.
- NatureScot seeks better PPs reference to Green Networks (GNs) as biodiversity/Active Travel (AT) gains.

- Only allocate previously earmarked and/or permitted development sites. Land at Ness Gap and Greenside Farm benefits from planning permission and/or allocation in the current approved development plan. The Ness Gap land not already earmarked for housing development could be suitable for either community or relocated retail use within the identified Settlement Development Area (SDA).
- There is no current financial commitment to extend the cemetery so the land should not be specifically earmarked for this purpose. However it should be retained within the SDA.
- The scale of existing and proposed development on the eastern Black Isle is unlikely to support a commercial public transport service.
- No Plan reference to Raddery is proposed.
- Add PPs to reference the biodiversity and AT advantages of GNs.

- To consolidate rather than further expand the settlements.
- To secure local infrastructure improvements in parallel with this lower growth scenario particularly through developer funded traffic management measures.
- To complete allocated and permitted development sites at Ness Gap and Greenside Farm.
- To safeguard the setting, heritage features and distinct identities of the two principal settlements.
- To safeguard and secure enhancements to local Green Networks to improve active travel and habitat connectivity.

Greenspaces Map

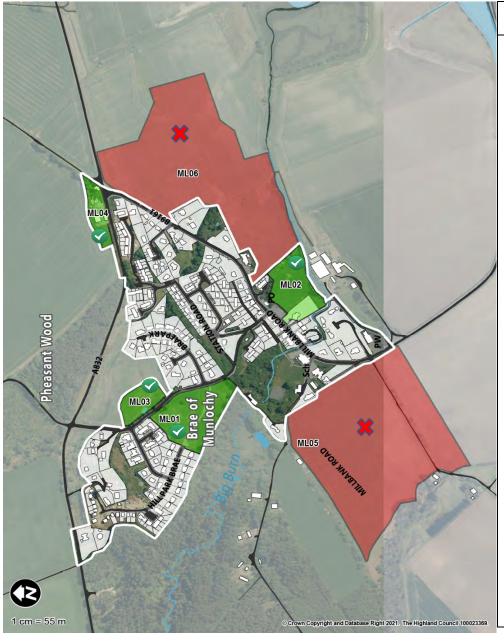
We propose that the Plan's new Greenspace General Policy (see Appendix 2) applies to the areas indicated on the map below.



Recommended Development Sites

Site Name	Acceptable Use(s)	Indicative 10 Year Housing Capacity
Greenside Farm	Housing	50
Ness Gap	Housing	12

MUNLOCHY



Summary of Issues Raised in Comments (16 comments)

- Opposition to ML05 and ML06 because of inadequate road capacity.
- Support for ML01 & ML02 planning permissions issued.
- Support for ML03 no reasons stated.
- Disagreement with public transport viability as a criterion for settlement expansion decisions; support for smaller scale, infill growth because better matched to limited infrastructure capacity.
- NatureScot supports Active Travel (AT) link between Avoch
 Munlochy as Green Network (GN).
- Landowner supports development of sites ML01-06 because 30 units on ML06 effective, impacts can be mitigated and offer of AT network. Content with school on ML03 but if not then self build housing preferred.
- Knockbain Community
 Council object to any more housing development because of inadequate road and other network capacities but support community uses, small shop, greenspaces, car parking, and better public transport.
- Support for ML03 to be left for primary school use only.
- Support for AT link between Church and Bay through ML02.

- Constrain future development potential to the completion of existing allocated and permitted sites. The recommended sites benefit from allocation in the approved development plan and/or a planning permission. They are also relatively unconstrained for example 3 of the 4 sites could utilise existing road and foul sewer access/connection points. Redevelopment of the site north of the A832 should lead to a net environmental improvement.
- Add references to safeguard and enhance GN and AT connectivity.
- There is no quantitative need for the additional suggested sites and their scale would compromise local network and facility capacities.
- ML03 may not be required for a relocated school so it should be reserved for a broader range of community uses.

- To consolidate not expand the village.
- To avoid the need to invest in new infrastructure such as the primary school by limiting growth to a level that can be accommodated by existing facilities.
- To support the completion of development at already earmarked and permitted sites.
- To seek developer contributions and other funding towards the provision of an active travel link between Munlochy and Avoch.
- To safeguard and enhance local green networks in particular the wooded watercourses that add character to the village.

Greenspaces Map

We propose that the Plan's new Greenspace General Policy (see Appendix 2) applies to the areas indicated on the map below.



Recommended Development Sites

Site Name	Acceptable Use(s)	Indicative 10 Year Housing Capacity
Hillpark Brae	Housing	32
Land South of the Post Office	Housing, Community, Business, Retail	15
Station Brae	Community	n/a
Land North of the A832	Business	n/a

NORTH KESSOCK



Summary of Issues Raised in Comments (30 comments)

- Objections to NK01 because of adverse impact on greenspace, trees (trees secured by permission), core path views, natural heritage, prime farmland, lack of need/demand, no local employment, road safety, of village character, legal agreement prevents other development until golf course developed, road capacity, privacy / amenity, property prices, construction disturbance, gas pipeline proximity, drainage/flooding, sewerage capacity, pond.
- Objections to NK02 because ugly, loss of village character, unneeded because of lower commuting, better alternative sites (Tore, Inverness, existing A9 service areas), additional traffic and pollution, litter, anti-social behaviour, road safety, blocks cycle route, gas pipeline, land north of A9 impracticable because of gradient and poor visibility, too small for meaningful modal shift, offer of bigger, developer funded site at Tore which will intercept more journeys.
- Objections to NK05 because loss of prime farmland, core path views, natural heritage, infrastructure capacity, lack of need/demand and local jobs, road safety, legal agreement prevents other development until golf course developed, loss of privacy / amenity, property depreciation, construction phase impacts, impact on pond, drainage/flooding, sewerage capacity.
- Objections to NK04 because loss of farmland, core path views, natural heritage.
- Lack of local public consultation on proposals
- Support for NK02 (esp for electric vehicles with charging or retail units), NK03 (but not for caravans and incorporate path) & generally for retail & sheltered housing.
- Any new housing should be low carbon.
- Extend 50mph limit to North Kessock A9 junction.
- NatureScot wants enhanced Green Networks (GNs) reference, woodland issue with NK02
- Landowner wants 150 houses and other mixed uses on bigger NK01 because site effective, and legal agreement can be modified.

- A limited development would be acceptable on land to the west of the village. Because it lies at the northern gateway to the City of Inverness, North Kessock could also play a strategic role in managing travel and visitor impacts by accommodating a Park and Ride facility and a campervan servicing site. Land at Bellfield Farm (East) benefits from a previous development allocation and is unlikely to be feasible for business/commercial development in connection with a golf course. It may still support commercial or community use together with limited housing development. Land adjoining the A9 junction is the optimum location for an interceptor park and choose/ride site to encourage changes to more sustainable travel modes. Similarly, the existing A9 northbound car park and adjoining land is underutilised and could better manage the impacts of campervan visitor demand.
- Further development allocations are not justified in infrastructure, facility and environmental capacity terms.
- Woodland and other site-specific constraints to the allocated sites can be mitigated by implementation of defined developer requirements for each site.
- Add reference to safeguard and enhance green network and active travel connectivity.

- Landowner wants petrol filling station, retail and business on NK02 because it believes there are better Park & Ride sites.
- Landowner wants 100 houses and other mixed uses on NK05 because it is effective, there is a quantitative need and constraints can be mitigated.
- Knockbain Community Council supports NK01 for specialist/affordable housing, business and retail if infrastructure capacity improved. Opposes NK02 because of resident objections. Objection to NK03 unless amenity, pollution, management and boundary issues addressed. Objection to NK05 for reasons expressed by residents. Desire outdoor leisure facilities for tourists/locals.
- One view that North Kessock should be dropped 2 places in the Settlement Hierarchy because reached it has reached its physical limits and has no natural infill sites

- To support limited, mixed use expansion to the west of the settlement.
- To secure infrastructure improvements that play a strategic role in managing travel and visitor impacts.
- To presume against infill development on greenspaces within the village where they offer amenity, recreational and/or nature conservation value.
- To safeguard and enhance green network and active travel connectivity.

Recommended Development Sites

Site Name	Acceptable Use(s)	Indicative 10 Year Housing Capacity
Bellfield Farm	Housing, Community, Business	80
Land Adjoining A9 Junction	Community (Park & Ride/Choose), Retail	n/a
A9 Northbound Car Park	Business	n/a

Greenspaces Map

We propose that the Plan's new Greenspace General Policy (see Appendix 2) applies to the areas indicated on the map below.





Summary of Issues Raised in Comments (8 comments)

- Landowner support for retention and development of TR01.
- Support for Park & Ride (P&R) site at Tore not at North Kessock because former will capture more people and decrease car miles.
- NatureScot seek reference to need to protect and enhance local blue and green networks. Also woodland retention and setback requirements for TR01 and TR02.
- Developer seeks development of TR04 for 200 bay P&R site, new primary school, retail, community uses, business development, and industry, new trunk road junction plus 1,000 homes because it will provide local employment opportunities and therefore allow sustainable economic growth, new infrastructure capacity can be created by the developer, P&R safer and more effective at Tore, marketable and strategic location, adopted plan allocation at Tore, Active Travel (AT) including footbridge improvements will be developer funded, all other constraints can be mitigated, development effective and viable.

- Only promote very limited infill
 development at Tore because of the Plan's
 proposed spatial strategy of directing
 significant development to sustainable and
 viable locations. Land at Woodneuk
 benefits from a recent planning
 permission, would infill a cluster of existing
 development and is close to the primary
 school. Tore is a competitive location for
 industrial and storage uses and existing
 enterprises may require to be expanded.
 Treed land north of the grain mill has
 potential to absorb expansion of existing
 operations including larger scale buildings
 into the local landscape.
- There is no quantitative requirement for the scale of expansion proposed and the necessary upgrading of infrastructure and community facility capacities is very likely to be unviable.
- Add reference to need to safeguard and enhance local green network and active travel connectivity.
- Other comments can be addressed by sitespecific developer requirements.

- To only support limited infill development at Tore.
- To control that expansion to the limited capacity of local primary school and sewerage facilities.
- To define a development envelope that supports the infilling of the clusters of buildings that make up the settlement of Tore.
- To safeguard and enhance local green network and active travel connectivity particularly across the major roads that currently inhibit movement.

Greenspaces Map

There are no greenspaces proposed for the Tore settlement.

Recommended Development Sites

Site Name	Acceptable Use(s)	Indicative 10 Year Housing Capacity
By Woodneuk	Housing	14
Land North of the Grain Mill	Industry, Business	n/a

APPENDIX 2: STRATEGIC ISSUES: SUMMARY OF COMMENTS ON STRATEGIC ISSUES, RECOMMENDATIONS & PLAN CONTENT

Plan Section	MIR Comments Summary	Recommendations & Reasons
Plan General	Query whether Council make decisions in line with its own	No additional Plan content other than greater references to
11 comments	Plan and enforce it. Criticism of consultation's timetable,	the positive effects of natural heritage. Some of the
	complexity, and ease of use of Portal. Criticism regarding	criticisms of the consultation software were well founded
	lack of detailed general policies for respondents to react to.	but we introduced several workarounds before and during
	Objection to use of permitted development rights for road	the consultation proposal and continue to work with the
	accesses. Desire for Plan to control negative impacts of	relevant external company to improve the customer's
	forestry. Praise for a logical and well laid out document.	experience. The other comments raise matters outwith the
	Desire for greater community control via Local Place Plan.	Plan's scope or control.
	Request for Plan to take account of independence and likely	
	impact on public finances. Request for greater references to	
	role of natural heritage in placemaking and health.	
==	A few wholly new, mainly housing, development sites have	These should have been made at the Plan's Call for Sites
	been suggested in response to the Main Issues Report.	stage and therefore have not been considered in any detail
		in this report and its appendices. There is no exceptional
		justification for the inclusion of any of them particularly
		since they haven't been subject to public comment and
		environmental assessment. Proponents will have the option
		to test their suitability via an objection to this Plan, a
Vision & Outcomes	Request for reference to national coastal policy. General	planning application and/or wait for the next plan review. Additional Plan content: on importance of natural heritage
	support for Plan approach on greenspace, travel and	as an asset that should be enhanced; to cross reference
	climate change but desire for stronger policies and	national coastal policy; to make an explicit link between
	enforcement. Query whether Inverness road schemes run	habitat enhancement and the ecological emergency; and,
	contrary to Outcomes. One suggestion that Outcomes	between climate change and built heritage. Most
	should be changed to support car based, rural development	respondents support the principle of the Council's Vision
	with relaxed approach to housing design. Request for more	and Outcomes. The changes requested by the other,
	overt link between habitat enhancement and climate	minority, polarised opinions are not recommended for
	emergency. Request for all communities to be allowed to	inclusion as they would run contrary to established Scottish
	grow without control. Request for better recognition of	Government and Council policy.
	Environment as an asset that should be enhanced. Request	, ,
	on reference to link between climate change and built	
	heritage. Request for reference to local setting of outcomes.	
	The majority of the general comments about the Climate	The positive response to the proposed approach to the
Climate Change General	and Ecological Emergency were supportive. A range of	Emergency is welcomed, the range of suggestions for how
		to tackle the Emergency have been considered in the
	comments and considerations were suggested, including:	to tackle the Emergency have been considered in the
	more awareness raising of the Emergency; tackling carbon	preparation of the Proposed Plan, several of which are

Plan Section	MIR Comments Summary	Recommendations & Reasons
	development on greenfield sites; recognising the positive	It is recognised that there is a suite of national policy,
	role of allotments and growing space in tackling the	legislation and regulation that relates to the Emergency so it
	Emergency; making more efficient use of space in new	is not repeated in the Plan, but rather forms part of the
	development, incorporating more green and blue	range of Material Considerations that are used in the
	infrastructure and biodiversity enhancements. Other	determination of planning applications.
	comments included concerns about Sea level rise, including	
	in Nairn, and the impacts increased warming will have on	
	built up areas. An assertion that windfarms will adversely	
	impact the tourist economy and should be located closer to	
	the central belt where the greatest demand for energy is	
	and, the suggestion to factor in embedded carbon into the	
	climate impacts of development. It was suggested by two	
	respondents that the ecological component of the	
	emergency be further developed, and that the Plan should	
	work to deliver carbon neutrality by 2045, in line with the	
	Climate Change (Scotland) Act. The role of crofting as a	
	sustainable land use was also suggested to be recognised in	
	relation to the Emergency.	
Addressing the Climate and Ecological Emergency Efficient Use of Heat 7 comments	Virtually all respondents who expressed a view supported the principle of addressing climate change and moving towards more energy efficient development. However, several respondents, including some large housebuilders, stated that the best way to tackle the issue is through building regulations and not planning policy. Two respondents highlight the need for a better evidence base for such a policy. Several respondents who supported the policy requested that it be more prescriptive with certain features, e.g. PV panels, being mandatory. One respondent highlighted that the need to improve the efficiency of the existing building stock is of greater priority than new development. Several respondents highlight that transitioning to hydrogen may offer the most energy efficient source.	The Scottish Government are expected to introduce a national policy framework to improve the sustainability of development and set minimum standards. They are also currently consulting on expanding energy efficiency building regulations. However, we will not know the outcome of either of these by the time we finalise the Proposed Plan. To ensure that the Council fulfils its contribution to reaching national net zero targets we need to ensure that appropriate measures are introduced. Taking account of comments and further research, rather than the policy exclusively seeking to deliver sustainable heating systems (as indicated in the MIR), the policy included in the Proposed Plan (see below) now focuses on the development as a whole. The policy introduces a standard reduction which new build development will be required to meet, i.e. reduction in carbon emissions based on current levels. This represents a significant change from the current position and means the developers will need to address several aspects of energy usage and generation as part of development proposals.

Plan Section	MIR Comments Summary	Recommendations & Reasons
Addressing the Climate and Ecological Emergency Biodiversity Enhancement 16 comments	Housing developers object to the proposed policy and instead argue that on-site biodiversity enhancement is more appropriate, without the need for developer financial contributions. Private contributors (including Glenurquhart Community	See detailed Nature protection, preserving and enhancement policy wording below. This is a new policy direction across Highland LDP's and has been developed to address the Council Climate & Ecological Emergency declaration and the international issue of biodiversity loss.
	Council) support the policy approach, whilst a number comment that they are disappointed with the ecological element and biodiversity sections policies and hope these issues are further developed in order to ensure a positive effect for biodiversity is delivered.	The proposed policy has been designed to ensure biodiversity loss is considered and addressed for all forms of development, but on larger sites seek a financial developer contribution to achieve a net-biodiversity improvement.
Supporting a strong, diverse and sustainable economy Employment land and sites 6 comments	Overall, respondents agree with the suggested approach set out in the MIR to support the economy to recover, progress and transition, including continuing to allocate larger, strategic employment development sites and the new emphasis on smaller scale industrial / enterprise space within residential / urban fringe development as a means of	Additional Plan content proposed including a new feature added to the Spatial Strategy map to highlight the strategic role which the Inner Moray Firth area can play, particularly the key ports, in supporting the regional and national transition to a green economy and the deployment of renewable and low carbon energy generation.
	promoting mixed communities. One community council raised compatibility concerns with the town centre first policy. One industrial business owner highlighted the Council's failure to protect noise generating businesses from residential development. Several respondents, including two community councils, emphasised the importance of prioritising brownfield land over greenfield. Landowner of Fearn Aerodrome EDA objects to its deallocation. Comments were received in support and against the Freeport bid, particular concerns related to a perceived relaxation of environmental regulations.	A revamped Industrial Land Policy (see detail below) requiring employment land to feature within large residential developments (as outlined the MIR) and that will also safeguard existing industrial sites and allocations from other uses and encourage residential developers to bring forward small scale employment components where appropriate. This policy will also refer to the 'agent of change' principle to safeguard existing noise generating businesses.
		Our site selection process has focused on brownfield land, with allocation of greenfield land only supported where no reasonable alternative is available.
Supporting a strong, diverse and sustainable economy Growing Sustainable Tourism 28 comments	There was widespread support for growing the tourism industry and most respondents agree that it must be done sustainably. This includes appropriate levels of infrastructure delivery (e.g. sufficient investment in active travel and public transport and toilets / waste management facilities) and only where the environment and natural assets are not undermined by development. The impacts and benefits also need to be considered in relation to the effect on local communities.	The approach set out in the MIR aligns with many of the comments - particularly the need for the tourism industry to grow sustainability (in terms of infrastructure delivery and providing more sustainable transport options). We propose to continue this position within the Plan. On the Spatial Strategy Map we propose to include Sustainable Tourism Potential Growth Areas which highlight where upgraded infrastructure is in place or being actively planned to support wider tourism development. This includes the Loch Ness area shown in the MIR, together with the area

Plan Section	MIR Comments Summary	Recommendations & Reasons
	Several respondents raised concerns about Loch Ness being	covering the north east of the Black Isle and part of the Nigg
	the only area identified on the map. Some suggested that	Peninsula in Easter Ross, and Nairn.
	the Black Isle, Strathdearn, Easter Ross and Nairn form	
	equally important tourism areas. Two respondents	The reference to the Agent of Change principle included
	questioned the appropriateness of North Sutor (viability and	within the Industrial Land Policy will ensure that sites such
	adjoining 'bad neighbour') for tourism development.	as Port of Nigg are not affected by more noise sensitive uses
		proposed nearby.
Growing the most sustainable places	Objectors to further development claim figures too high and	See below for detailed table of Housing Requirements. This
Housing Requirements	development industry claim figures too low. Some support	recommends that the Plan's Housing Requirements be
25 comments	for stated figures. Some wish a greater proportion of total	based on a new HNDA but with this base number adjusted
	to be safeguarded for a particular sector, e.g. young, locals,	upwards to reflect future ineffective stock, an allowance for
	crofters, affordable, self-build and/or elderly. Some	flexibility/choice, currently unaccounted for housing need,
	developers dispute whether capacity of preferred sites will	and an economic recovery aspiration within the Mid and
	meet all requirements and claim some of these sites are not	East Ross Housing Market Areas where Opportunity
	effective. Several point out Housing Need and Demand	Cromarty Firth will hopefully lead to a new jobs-led growth
	Assessment (HNDA) is out of date and should be done first.	in housing need/demand. Unfortunately, the Council cannot
	Developers claim figures should include aspirational,	specify in its Plan that certain sites are reserved for certain
	economic recovery, high in-migration requirements. Some	sectors or types of people. This may be desirable but would
	developers suggest additional sites to meet housing	require a change in national legislation. We must identify a
	requirements. One suggestion that requirements should be	total housing land supply based on all assessed need and
	based on infrastructure capacity not need/demand.	demand not other factors such as infrastructure capacity.
Growing the most sustainable places	Some believe the hierarchy should be based solely on	Reaffirm hierarchy trailed in Main Issues Report – i.e. the
Settlement Hierarchy	infrastructure capacity. One respondent disagrees that the	only changes are Cawdor, Contin and Inchmore changing
44 comments	hierarchy should be based on where it's economic to add	from Main to Growing Settlements (detailed table below).
	infrastructure capacity. Several respondents believe the	Objectors seek reclassifications to reduce growth and the
	hierarchy is too prescriptive and that each community or	development industry to increase it in particular locations.
	the development industry should decide how much growth	However, the majority of respondents agree the viability /
	it wants. Most support the hierarchy as listed and want it	sustainability basis for classifying settlements and directing
	enforced. Some respondents want Drumnadrochit, Nairn,	growth. Infrastructure capacity is one criterion in shaping
	North Kessock, Avoch and Fortrose/Rosemarkie to be in a	the hierarchy but shouldn't be the primary one if climate
	lower tier as they are not currently sustainable locations for	change and other environmental issues are to be addressed
	growth. One respondent disagrees that rural areas should	within Highland. The wider Plan content requires / supports
	have less growth. One respondent wants Culbokie to be a	improved active travel links within and between identified
	higher tier settlement because it has spare infrastructure	settlements. Evanton and Tomatin's classification is not
	capacity. Landowners at Inchmore, Fort George, Ardross,	based solely on their potential rail halt connections.
	Whiteness, Portmahomack, Borlum, Bunoit, Tore want their	Table 1 and posterior and the confidence of the
	locations classified as higher tier settlement. Request that	
	lower tier settlements have good active travel links to	
	higher order centres. Network Rail don't support Evanton	
	and Tomatin being in a higher tier because no commitment	
	to investment in rail halts at these locations.	
	to investinent in rail haits at these locations.	

Plan Section	MIR Comments Summary	Recommendations & Reasons
Growing the most sustainable places	Most comments are supportive of the proposed policy. One	See detailed <i>Growing Settlements</i> policy wording below.
Growing Settlements General Policy	suggests that net positive impact should be the sole	This wording is very similar to that used in other adopted
16 comments	criterion in deciding whether to support a rural	Highland development plans to ensure a consistent
	development. Some respondents believe development	approach. The individual topics highlighted by respondents
	should only be supported if there's: a full Sustainability	are addressed by the list of criteria however we don't agree
	Assessment undertaken; adequate transport capacity;	that an overriding positive or negative presumption in
	adequate heritage safeguards/enhancement; improved	favour or against development should apply based on any
	active travel connectivity; home working; demonstrable	single criterion or factor.
	benefit to and support from the local community; and/or,	
	low carbon impact.	
Growing the most sustainable places	The majority of respondents (including Lochardil	See detailed Self & Custom Building Housing policy wording
Self Build Housing General Policy	Drummond Community Council & Dores and Essich	below. This is a new policy direction across Highland LDP's
25 comments	Community Council) agree with the Council's ambition to	and has been developed to promote and support urban self-
	increase self-build housing, but all the major housebuilders	build plots, as such it is understandable that some adverse
	disagree with the proposed policy, as they believe it could	comments have been received.
	affect the viability of delivering housing, have implications	
	on site health and safety and the ability timely to deliver	However, both the Scottish Government and Council wishes
	site services.	to support this sector. We propose adjustments to the MIR
	A number of respondents highlighted that this appears to	approach, the main one is pushing the threshold when the
	be a fast-growing sector and more should be done to	policy is enacted up to 100 (it was 20 in the MIR). Doing so
	promote it because it; delivers a variety of types, styles and	reduces the number of plots being delivered by the policy,
	sizes of houses; and could support co-operatives and	which allows the policy to be tested and avoids the
	community-led housing schemes.	provision of a lot of single self build plots in smaller
	Conversely, a number of responses question the need for a	developments.
	policy on self build, arguing that it is untested within urban	
	areas and that anecdotal evidence is that most self-builders	An alternative approach of allocating sites for self build
	wish to reside in the countryside.	within urban areas was fully considered but has been ruled
	A landowner and a respondent support the allocation of	out as the proposed policy offers greater flexibility and
	sites for Self-build rather than the proposed policy	avoids making allocations undeliverable.
	approach.	
	One respondent suggested that the threshold at which the	
	policy is proposed to be applied is too high and should be	
	lowered to 10 or 15 units.	
Growing the most sustainable places	The vast majority (almost 90%) of respondents support the	We propose to take forward the Town Centre First Policy
Town Centre First General Policy	proposed Town Centre First Policy. This included Lochardil	(see below) in a similar fashion as shown in the MIR but
28 comments	Drummond Community Council and Dores and Essich	with several amendments, including: clarifying the
	Community Council and organisations such as the owners	requirement that footfall generating uses <i>must</i> be located in
	of the Eastgate Shopping Centre. Respondents also	town centres and the highlight the expectations of any
	highlighted: the uncertainty which the pandemic will have	sequential assessment; and, providing greater certainty and
	on town centres; greater effort required to make town	flexibility for change of use proposals. Other amendments
	centres sustainable, high quality, welcoming and attractive	include: highlighting within the policy the potential for a

Plan Section	MIR Comments Summary	Recommendations & Reasons
	places; and, greater mixture of housing options and not a concentration of bedsits etc. Requests were made to: allow greater flexibility and provide certainty for redevelopment proposals to other uses; tighten up on preventing footfall generating uses out of town centres; and, allow the wide range of uses supported in the policy to be reflected in the town centre allocations.	reduction/removal of the standard 25% affordable housing contribution policy as a means of encouraging a greater mix of housing types/tenures; and, the inclusion of reference to the Agent of Change principle to help protect existing noise generating businesses.
	One respondent highlighted that the planning policy is not effective to deal with the issue.	
Delivering Affordable Housing General Policy 27 comments	Some respondents seek a stronger policy to achieve more houses, lower prices and lower rents. Some agree with the proposed approach. Developers disagree with any further intervention in the private housing market as it will undermine viability. Developers claim best way to increase affordable units is to increase total requirement – i.e. 25% of a bigger number. One comment that smaller units will be more affordable. One comment suggests preventing loss of stock to holiday homes. One comment suggests policy should apply to less than 4 units another that it should be increased to 12. One comment that 35% target should apply to whole Plan area. One comment seeks closer geographic ring fencing for commuted payments. One respondent seeks a quota based on bedrooms not units to allow a developer to provide fewer but larger affordable units. One respondent seeks an affordable housing use class and affordable housing only allocations.	See detailed <i>Increasing Affordable Housing</i> policy wording below. This wording reaffirms that we will seek 35% affordable housing within Inverness City but now excepting proposals within the City Centre boundary. It also encourages the earlier phasing of affordable units within larger sites and accepts higher densities for affordable housing developments if placemaking is not compromised. See above regarding the legitimate scope to increase overall housing requirements. The threshold of 4 units is embodied within the current Highland wide Local Development Plan and needs to await that Plan's review. Increasing to 35% requires a local, specific justification which we believe is only reasonable for Inverness City. The geographic ring fencing of commuted payments should be reviewed but will need to await the review of the relevant detailed guidance. The suggestions regarding a use class, allocations and occupancy control to ensure more affordable units are sensible but would require national legislative change. The suggestion for a quota based on bedrooms not units may not address the housing type breakdown of need in a particular community but will be discussed with providers to see whether the detailed guidance on affordable housing should be amended to allow this as an option for developers.
Matching development with infrastructure capacity 26 comments	Many respondents believe infrastructure and community facility capacity should be in place before or at the same time as new development. Comments that facilities should include healthcare, greenspace and active travel network capacity. Developers believe it will be unviable for them to provide infrastructure first. One suggestion for	See detailed <i>Delivering Development and Infrastructure</i> policy wording below. This wording adds health facility, rail and active travel network capacity and an onus on the developer and the Council to better check and assess the impact of individual developments on the capacity of listed community facility and infrastructure network capacities. It

Plan Section	MIR Comments Summary	Recommendations & Reasons
	development moratorium until public finances can catch up	introduces a presumption against proposals that don't
	and provide capacity. Suggestion for more public money to	demonstrate that adequate capacity exists or can be
	resolve deficiencies. Network Rail seek developer	created. The Council's detailed guidance on developer
	contributions to offset impacts on rail capacity.	contributions already allows developers to produce
		evidence that Council requirements make a site unviable.
		The other respondent suggestions are interesting but would
		require central government financial intervention which is a
		matter outwith the Plan's control.
Creating a more healthy, sustainable transport network	Most respondents support the proposed approach to	The Proposed Plan sets out the key interventions required
Sustainable Transport Policy &	creating a more healthy, sustainable transport network. The	to deliver transport improvements across the region,
Sustainable Transport Interventions	broad range of benefits, in terms of environment, public	including active travel network improvements; public
80 comments	health and alleviating congestion are recognised. Support	transport development, and road network improvements.
	for community involvement in delivery of active travel	Details of these interventions are high-level and will require
	infrastructure, with a range of place-specific improvements	further feasibility and design development, which will bring
	suggested. Suggestion to place emphasis on public transport	with it a full opportunity for public consultation and
	(bus and rail) to reduce car-dependence. Support for	Member scrutiny. Electric vehicles and public transport are
	delivery of improved Electric Vehicle infrastructure and	explicitly recognised as key components of the transport
	network planning, but some respondents highlighting that	strategy for the Plan area, particularly in supporting those
	there is still pollution associated with this mode of	living in rural areas, or where longer journeys are involved.
	transport, along with prohibitive costs for those on lower	Coupled with active travel improvements in more urban
	incomes. Suggestion for parking charges to be raised by the	areas, public transport and electric vehicle improvements
	Council; for a blanket implementation of 20 mph in	will deliver the vision for a more mixed, less carbon-
	settlements, and some disagreement about the assertion	intensive transport network. The <i>Transport Policy</i> set out in
	that building more roads increases congestion. Suggestion	the Proposed Plan (see below) provides the opportunity for
	for the preparation of an action plan to deliver the strategy	flexibility and measurement of transport impacts relative to
	proposed, with a focus on a green recovery from Covid-19.	the place and journeys where a development proposal is
	Some concerns from developers and landowners about the	located.
	role of a new transport policy, and if it will be too onerous	
	for development sites outwith Inverness.	
	Tor development sites outwith inverness.	

Plan Section	MIR Comments Summary	Recommendations & Reasons	
Identifying and safeguarding valued, local green space	Most respondents support the proposed approach to	Suggestions received for new greenspaces were	
Greenspace Audit and Policy	safeguarding greenspace and green networks. A range of	incorporated into the audit of greenspace that has informed	
46 comments	suggestions were made to improve the approach, including:	the Proposed Plan. Suggestions for changes to the	
and Green Networks Policy	an audit of existing greenspace; specific requirements for	methodology, the policies and the requirements placed	
17 comments	areas of greenspace such as for food growing to be defined; using greenspace designations to inform the Woodland Strategy; using developer contributions to purchase amenity land; involving communities in deciding what greenspace to safeguard; mapping of greenspace to be protected; design and stock new greenspace with native species to improve biodiversity; focus of safeguarding as well as enhancement, including outlining opportunities for these spaces in the Plan; recognise croft land as greenspace, and better define green infrastructure. Several comments were received suggesting greenspaces to be considered and changes to the proposed audit methodology. One respondent considered there was insufficient information and provision for new greenspaces to be suggested for inclusion. One respondent disagreed with the Greenspace policy, arguing it did not provide adequate protection, compared to an area being within the Hinterland, and that greenspace should be safeguarded outwith Settlement Development Area boundaries.	upon developers have all been taken into account in undertaking the audit and in preparing the Proposed Plan. The work undertaken has resulted in greenspace and green networks being safeguarded through policy and mapping in the Proposed Plan, it is therefore considered that this provides the correct level of protection for these areas. It is considered that safeguarding greenspace and green networks within Settlement Development Areas is the appropriate approach, and that outwith these areas Highland-wide Local Development Plan policies be applied. See Appendix 1 for proposed greenspaces for each main settlement.	
Placemaking	Most respondents (including Dores and Essich Community	See detailed <i>Placemaking</i> policy wording below and	
29 comments	Council, Glenurquhart Community Council & Nairn River Community Council), most multiple housebuilders support the proposed policy, providing if offers sufficient flexibility; the audit is not overly prescriptive; considers the broader impacts of a development; and respects Community Action Plans and Local Place Plans. A number of respondents suggest minor amendments to the criteria outlined within the Placemaking Audit. One respondent believes the Planning System needs to be streamlined, not making it more complex / demanding and it is not clear how these new tools are to be used, and on	detailed Placemaking Audit. It is pleasing to note that most contributors support the policy & the Placemaking Audit. As per the suggestions, the Audit has been updated to respect the comments and it (and the policy) has been developed to provide sufficient flexibility in its use.	
	what size of development.		
Meeting the needs of an ageing population	Most housebuilders and a small number of respondents	See detailed Accessible and Adaptable Homes policy	
30 comments	object to the proposed policy as: Definitive quotas are an	wording below. This is a new policy direction across	
	inappropriate instrument; policy coupled with other	Highland LDP's and has been developed to address	

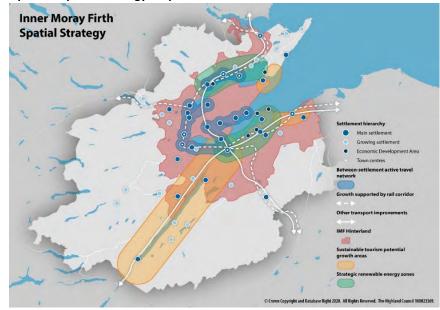
Plan Section	MIR Comments Summary	Recommendations & Reasons
	percentage policies (AH & SBP) will be too restrictive on the housing mix; The policy could have a negative effect on affordability of housing; The benefits of this need to be carefully weighed against the effect on housing affordability and increase in unviable zonings; No data on need has been presented, so unable to confirm if Highland is currently experiencing issues with a lack of supply of this tenure; If there was a demand the development industry would deliver the required type and mix and therefore it should be market led rather than planning policy; and Policy is not required as Housing for Varying Needs requires adaptable homes and building standards are expected to be reviewed in 2021which will both cover this need. Conversely, one housebuilder, one private developer, Dores and Essich Community Council, Ferintosh Community Council, and a number of private comments support the proposed policy, with one stating that as Highland population is aging the percentage as proposed is too low. However, it was also suggested that the policy favours the elderly, when priority should be in retaining the youth and educated, skilled individuals. A number of respondents suggested changes to the policy, including; relating to ground floors of properties and on level plots only; Housing quality should be the same as other properties within the development; The form of housing tenure to be sited in consideration with accessibility to local services; Include the provision of 'smarthousing' to combat pressures of social care and isolation (FIT Housing / nextdoor software); and Policy should include refurbished and converted properties.	Highland's rapidly aging population, evidence of which is included in the policy supporting text. Following consideration of the MIR feedback, the policy has been restricted to cover the ground-floor and access to the properties only. Whilst this policy is primarily developed to support Highland's ageing population, the properties it will deliver, can be occupied by any wheelchair disabled occupant and therefore will support all Highland residents regardless of age.
Spatial Strategy Map & General	Respondents expressed general support for the Spatial	The amended Spatial Strategy Map is shown below.
5 comments	Strategy (although see Settlement Hierarchy comments	Strategic active travel routes have been added. Green
	above). Some wished for more emphasis on green assets	networks and spaces are only depicted at the main
	and strategic active travel routes.	settlement scale where they have been audited and where they can most appropriately be safeguarded / enhanced.
Housing in the Countryside Hinterland Boundary	Most respondents want the Hinterland Boundary retained	The proposed Hinterland boundary is shown on the Spatial
27 comments	as existing as better for the environment and public purse.	Strategy Map below. This reaffirms a largely unchanged
	One comment seeks its expansion. One comment wants its	boundary save the minor expansion at Belivat, Nairnshire.
	related Hinterland policy changed to prevent holiday home	The majority of respondents support this approach. Those
	exceptions. One landowner seeks a more positive policy	wishing to change the related policy and list of permissible
	around Tomatin. One respondent seeks a weaker related	exceptions to the negative presumption will need to await

Plan Section	MIR Comments Summary	Recommendations & Reasons	
	policy that allows self build for locals. Two respondents seek	the review of that policy in the Highland wide Local	
	an exception for related family need. One seeks a tighter	Development Plan. The boundary contraction suggestions	
	policy at Blackpark and one at Kirkhill / Bunchrew. One	would not be good for the environment or the public purse	
	developer seeks the removal from the Hinterland of	and are therefore not recommended.	
	Rhicullen / Newmore.		

Updated Plan Outcomes

٧ı	Juateu Flaii Outcomes	
	Environment	The Inner Moray Firth's built, cultural and natural assets will be safeguarded and appropriately managed. Water, waste, heat, land and buildings will be used, re-used, located and designed in a carbon clever way. The environmental quality of all places will be safeguarded and where possible enhanced.
	Employment	The Inner Moray Firth economy will be growing, greener, circular and diverse. Local enterprises will be national leaders in the life sciences, sustainable tourism and renewable energy sectors. More traditional sectors such as construction, food and drink and smaller scale general industry will have continued to thrive and provide jobs close to where people live reducing the need to travel.
	Growing Communities	Our communities will be sustainable, well-designed places with homes which meet people's needs. More people will want to live in Inverness and the larger towns and villages as they are attractive, safe, socially inclusive and healthy, with thriving centres and better access to services and facilities. Inner Moray Firth communities will function as networks of locally resilient and self-supporting places with equality of access to local resources.
	Connectivity	It will be easy to move around and between settlements in the Inner Moray Firth area. Walking and cycling will be the logical choice for most day to day trips, with longer journeys made using an efficient, reliable public transport system and, in rural areas, shared transport and electric vehicles. Sustainable regional, national and global connections will be available from modern bus and rail stations, harbours and Inverness Airport. Improved digital connectivity throughout the Plan area will enable home working for most people, helping to reduce the need to travel.

Updated Spatial Strategy Map



Updated Settlement Hierarchy

Scale of Growth	Sustainability	Hierarchy	Tier	Settlements/Locations
Strategic	Most sustainable		1	Alness, Beauly, Dingwall, Invergordon, Inverness City, Muir of Ord, Nairn, Tain, Tornagrain.
Modest	Sustainable	Main Settlements	2	Ardersier, Conon Bridge, Drumnadrochit, Evanton, Fort Augustus, North Kessock.
Local	Partially sustainable		3	Auldearn, Avoch, Croy, Fortrose and Rosemarkie, Kiltarlity, Maryburgh, Seaboard Villages, Strathpeffer, Tomatin.
Limited	Least sustainable		4	Cromarty, Culbokie, Dores, Kirkhill, Munlochy, Tore.
"Infill" only	Bolstering the smallest established rural communities	Growing Settlements	5	Abriachan, Balnain, Barbaraville, Cannich, Cawdor, Contin, Farr/Inverarnie, Foyers, Garve, Gorthleck, Inchmore, Hill of Fearn, Inver, Milton of Kildary, Marybank, Portmahomack, Rhicullen/Newmore, Tomich, Whitebridge.
Typically single unit development	Generally poor sustainability unless connection with rural land use / business	Countryside	6	All housing groups not otherwise classified as part of a settlement. Wider open countryside (no general restriction). "Hinterland" open countryside (general restriction on housing).

Housing Requirements

10 Year (2020-2029) Inner Moray Firth Plan Area Minimum Housing Requirement (MHLR) Based on 2020 HNDA

Housing Market Area (HMA)(1) Housing Sector (2)	Inverness	East Ross	Mid Ross	Nairn	West Ross (part)	Plan Area Totals (3)
Affordable	4,292	513	830	363	99	6,097
Open Market	1,435	239	526	151	39	2,390
Totals (3)	5,726	752	1,356	513	137	8,484

⁽¹⁾ Assumes a zero requirement for that portion of the Badenoch & Strathspey HMA that lies within the IMFLDP area because the housing numbers are negligible. 26% of West Ross HMA based on geographic area proportion.

⁽²⁾ The Market sector is defined as owner occupier and private rent homes. The Affordable sector is social rent and other below market rent properties.

⁽³⁾ Some column and row totals don't sum exactly due to rounding.

Policy 1: Low Carbon Development

Each new build development proposal must demonstrate that it meets or exceeds the target of a 75% reduction in carbon emissions, compared to buildings delivered in line with minimum requirements of current Building Standards.

A Low Carbon Development Section must be included within the Supporting Statement submitted as part of an application which clearly outlines how this target will be achieved. The Council's Low Carbon Development Guidance document should be used to inform the statement and it is expected that the following components will need to be addressed:

- 1. 'Fabric first' approach to maximise the thermal efficiency of the building
- 2. Siting and design to maximise and manage solar gain
- 3. On-site renewable energy generation
- 4. On-site energy storage
- 5. Zero direct emissions at source heating / cooling low carbon heat source
- 6. Future proofed electricity load capacity
- 7. Other methods and innovations to decarbonise development

For proposals with space heating needs which are located within areas identified by the Council as a Heat Network Zone (included within the Low Carbon Development Guidance):

- All developments will be required to connect to an existing heat network where available. Where one does not already exist, Major Developments will be required to create a new heat network.
- Where applications can demonstrate that connection to or creation of a heat network is not viable as part of the
 development, the proposal will need to be future proofed to allow connections to heat networks when one
 becomes available. In such cases an agreed network design will be required.
- Where the applicant can demonstrate that connection to a heat network is neither viable nor the most appropriate heating solution, both as part of the development and likely in the future, alternative low carbon emitting heat arrangements will be required

Outwith Heat Network Zones, developers are encouraged to consider the creation of or connection to existing heat networks as a means of heating system.

Whilst the development proposals listed below are exempt from this policy, the Council would encourage developers to consider the broad issues and opportunities to deliver low carbon development:

- Buildings which will not be heated or cooled other than by heating provided solely for the purpose of frost protection;
- Buildings which have an intended life of less than two years;
- Any other buildings exempt from Building Standards.

Policy 2: Nature Protection, Preservation and Enhancement

All Developments:

Developments must not result in a negative impact on biodiversity either directly or indirectly and in compliance with the Council Climate Change and Ecological Emergency declaration and the provisions of the Planning (Scotland) Act 2019, all developments must demonstrate that the mitigation hierarchy has been considered and applied within the Supporting Statement submitted as part of an application.

All developments must protect, preserve and improve on-site native biodiversity assets, and this must include the consideration and provision of the following:

- Safeguarding Statutory designated sites
- Invasive non-native species (INNS) removal;
- Wetlands habitats and watercourses improvements and creation, including around SUDs systems;
- Food growing spaces;
- Hedgerow and wildflower meadows;
- Provision of nesting opportunities;
- Safeguarding of carbon rich soils;
- Protecting existing trees and woodland areas (excluding commercially grown woodland);
- Provision and protection of Greenspaces;
- Provision, protection and extension of onsite and adjacent Green Networks;
- Retention of marshy grounds
- Provision of green/living roofs
- Protection and provision of wildlife corridors.

Larger Scale Developments:

The protection and provision of the above, is not considered enough to mitigate and compensate for the loss of biodiversity on larger developments. Therefore, to achieve a positive biodiversity enhancement across the whole Inner Moray Firth area, all developments of 4 or more residential units and all commercial, business and retail developments over 1hectare must provide a financial developer contribution based on the total area of the site.

The proposed contribution is set at a flat rate of £2,480 per hectare of sealed surfaces. This figure is based on the average Forestry and Land Scotland grant rate for planting native broadleaf and conifer species (not productive woodland) in standard rather than the more expensive priority areas.

Should the developer contribution section of this policy, render any site unviable, the developer can submit an open book viability assessment as part of the planning application submission. Where the viability assessment following independent review by the Council (the cost of which is to be borne by the applicant), confirms the payment of the developer contribution in compliance with this policy is not viable, the financial amount can be reduced accordingly. Where exemptions are justified on viability grounds, the minimum reduction in financial contribution will be levied.

Policy 3: Greenspace

Greenspace identified in the maps within this document is safeguarded from development. For sport sites only, there may be circumstances where development may be acceptable, only if:

- It can be demonstrated that development on a minor part of a greenspace safeguarded for formal sports use would not affect its use for this purpose; or
- It can be demonstrated that development on a sports greenspace would result in the provision of an
 equivalent or improved replacement facility that is at least as convenient to access and maintains or
 increases overall playing capacity of the particular activity in the settlement.

Policy 4: Green Networks

Development proposals within or close to an identified Green Network will be assessed the extent to which it:

- affects the physical, visual and habitat connectivity (The continuity and accessibility of that Network for
 people and wildlife whether those users wish to enter, pass through, travel along or derive public amenity
 value from that Network because of its visual continuity and accessibility) (either adversely or positively) of
 that Network; and
- offers any mitigation of these effects.

Policy 5: Industrial Land

All sites allocated for Industry in this Plan are safeguarded for Classes 4, 5 and 6 uses only.

All **existing industrial sites** will be safeguarded for such uses and proposals to redevelop them to uses other than class 4, 5 and 6 will not be supported.

Proposals for new industrial development on **land not allocated** in this plan, including land outwith settlement development areas, will be supported if it can be demonstrated that it is a sustainable location, including whether the site:

- has good levels of accessibility for staff and/or customers;
- does not adversely impact the amenity of neighbouring properties; and
- does not adversely impact the environment (see general policies in HwLDP)

Small scale industrial units (Class 4, 5 and 6) between 40 to 100m² will be encouraged as part of large residential developments (30 units or more) as a means of providing mixed communities with local employment/enterprise opportunities. Council support is dependent on the applicant demonstrating that there is no adverse impact on the proposed or existing residents of the area and the transport network and suitable waste management arrangements can be established. Siting and design and landscaping will likely be important mitigation measures for addressing potential amenity impacts. In areas of high industrial demand and where a public body has the resources to take forward the development, a gifted transfer of serviced land with suitable road access would be welcomed.

Proposals which seek to change the use of an industrial site will only be allowed in exceptional cases. Applications must be supported by an Industrial Land Impact Statement which provides a clear justification for the change of use. Where an applicant is seeking to demonstrate that the retention of a site is not economically viable, the Council will require the applicant to provide detailed development appraisals. Consideration should be given to the viability of retaining the site:

- In its current format;
- Following selective demolition;
- Following clearance and complete redevelopment for new employment uses; and
- Following clearance and redevelopment for mixed-use development incorporating an element of employment uses within it.

Change of use will only be permitted where there is no alternative site in the local area which can accommodate the proposed development. Applicants will be expected to clearly demonstrate that the site has been actively marketed at a reasonable price that reflects the employment use for a minimum of 12 months. This policy does not apply to any of the designated town centres listed in Policy XX. Proposals to redevelop industrial sites to other uses will be supported in town centres. All development proposals must be considered against the Agent of Change principle and ensure that established noise and other nuisance-generating uses (including industrial sites) remain viable and can continue or grow without unreasonable restrictions being placed on them.

Policy 6: Town Centre First

Only in exceptional circumstances will development which generates significant footfall be acceptable outside of town centres. Developments outwith the designated town centres must provide a sequential assessment which clearly demonstrates that there are no suitable sites available in the nearby town centre(s) and that the proposal will not have an adverse impact on the vibrancy or viability of that town centre(s). This must consider all opportunities for regeneration through reuse or redevelopment of existing sites or buildings. Should the scale, type and viability of the proposal be shown not to be suitable for that town centre, then edge of town centre locations are favoured second. Other locations will only be considered where they are easily accessible by a choice of sustainable transport modes and there is an overriding economic or community benefit deriving from the development.

Developers need to consider how appropriate the nature of their proposal is to the scale and function of the centre within which it is proposed. Exceptions may be made for any ancillary uses that support existing and proposed developments.

The sequential approach set out above does not apply to proposals which meet the specified uses and developer requirements of site allocations located within designated town centres.

Significant footfall developments include:

- retail;
- restaurants;
- commercial;
- leisure uses;
- offices;
- hotels;
- community and cultural heritage facilities; and
- public buildings including libraries, education and heathcare facilities.

If the Council considers that a proposal may result in an adverse impact on the vitality and viability of any listed town centre, the developer will be required to produce a retail or town centre impact assessment tailored to reflect the scale and function of the town centre in question. The Council will only support proposals accompanied by competent assessments that clearly demonstrate no significant adverse impacts on the vibrancy and vitality of the town centre.

To encourage a mix of housing types and tenures within town centres, the Council will consider a reduction/removal of the standard affordable housing contribution rate of 25% for developments of four or more housing units. This would only apply to developments within designated town centres. A clear justification must be provided and early engagement with the Council is necessary to agree any renegotiated affordable housing contribution rate.

Proposals for conversion of buildings to other footfall generating uses, including to residential use, in town centres will be supported, providing there is no loss of existing or potential viable footfall generating use(s). Proposals for conversion to residential use must demonstrate that the development will not adversely affect the town centre's prime retail area and that the property has been marketed for its existing use at a reasonable market price/rent without success for a minimum period of 6 months. For upper floor conversions (excluding hotels) support will be given without the requirement for marketing where it can be demonstrated that the proposals would contribute towards a balanced mix of uses.

Development must be considered against the Agent of Change principle and ensure that established noise and other nuisance-generating uses (such as live music venues) remain viable and can continue or grow without unreasonable restrictions being placed on them.

Policy 7: Placemaking

The Council ambition is for all future developments to create high quality successful places to live, work and relax which are energy, infrastructure and land-take efficient, whilst protecting and enhancing the built and natural environment.

Therefore all proposals must follow a site design-led approach, which must be demonstrated by outlining which Design Tool(s) have been utilised and why; how the scheme has evolved and the changes adopted as a result of using the Design Tool and feedback from the public consultation and/or consultees (if appropriate) within the Supporting Statement submitted as part of an application.

Developments proposals of 4 or more dwellings and major non housing applications must submit a completed Placemaking Audit based on the criteria outlined in the Placemaking Audit. Conformity with all the "Essential" criteria must be demonstrated as part of the application submission and adequate demonstration of also meeting the Audit's "Desirable" criteria will classify the proposal as having a net positive effect, and thus conformity with this policy.

Policy 8: Delivering Development and Infrastructure

The Council will assess each development proposal in terms of its impact on each relevant infrastructure network* capacity. Developers will be required to demonstrate that adequate capacity to serve each proposal exists or can be created via a programmed improvement and/or by direct developer provision or funding. In doing so, developers should take account of the following.

- the Council's Delivery Programme (insert hyperlink) which sets out further detail of current programmed capacity improvements and requirements.
- the Council's Developer Contributions Supplementary Guidance (insert hyperlink) which specifies required financial contributions and standards in terms of network and facility improvements.
- settlement-specific Placemaking Priorities set out in this Plan.
- the site-specific Developer Requirements listed in this Plan for each main settlement allocation.

Developments on allocated sites and larger (4 or more homes or non residential equivalent) windfall proposals must be appropriately masterplanned. Proposals should comply with Placemaking and Placemaking Audit in this regard. Timely provision of adequate infrastructure network and community facility capacity must be demonstrated through the developer's masterplan and be secured by condition and/or legal agreement. Proposals that don't demonstrate that adequate capacity exists or can be created will not comply with this policy.

* Infrastructure network includes digital, water, green, sewerage, active travel, bus, road, rail, surface water drainage, electric vehicle charging and waste management networks. and community facilityCommunity facility include education, public sports, public greenspace, allotments/community growing, community meeting space, and health facilities.

Policy 9: Increasing Affordable Housing

In accordance with Highland wide Local Development Plan Policy 32, Affordable Housing and its related Developer Contributions Supplementary Guidance, the Council will expect developers to contribute towards the delivery of affordable housing within the Inner Moray Firth area.

For all proposals that create 4 or more additional residential units, the Council will expect either to negotiate a Section 75 Agreement with the landowner(s) and other interested parties, or utilise other mechanisms to provide for a contribution towards affordable housing (as defined in Chapter 4 of the Guidance), such contribution being generally no less than 25% and within the City of Inverness Settlement Development Area (excepting land within the defined City Centre) no less than 35%. Negotiations will be subject to market and site conditions, and the final percentage contribution will reflect this, taking into account the financial viability of the proposal and other financial obligations.

For allocated sites with a total capacity of 50 or more homes and where public subsidy is available, the Council will expect an application to include details of servicing and phasing arrangements that prioritise the delivery of affordable units ahead of or if necessary then in parallel with market units. The Council will consider the early gifted transfer of a later phase landholding as one way of achieving this aim provided it can be serviced at a reasonable cost and in a timeous manner. Exceptions will only be permitted where the developer can demonstrate that giving priority to affordable units will unduly affect the overall viability of the site or compromise the aim of tenure diversity within a large part of it.

Subject to this Plan's Placemaking Policy and within its Main Settlements, the Council will support affordable housing development at a higher net housing density than that existing on or adjoining a proposal site.

Policy 10: Self and Custom Build Housing

To accommodate demand and grow support for self and custom build home, whilst offering flexibility in the housing market within the urban area, the provision of at least 5% of the total residential units must be made available, for sale as serviced plots on all sites delivering 100 or more housing units.

To offer flexibility in the delivery of this policy, the site developer can market all or some of the serviced plots as "custom build sites" requiring the purchaser to use the main developer for the design and build phase. Alternatively, all serviced plots can be sold as a single entity to a formally enacted co-housing or community-led housing scheme (with the agreement of the Council, as planning authority) or sold off individually to self-builders.

The delivery of serviced plots will be controlled by the following means:

- 1. The site owner/developer can attach appropriate conditions regarding the finish and layout of individual plots or establish a Design Codes to cover all the serviced plots, in agreement with the Planning Authority. Any conditions or Design Codes should not render the plots unfeasible or cost prohibitive to develop and prevent innovative and environmentally friendly designs or MMC being utilised.
- 2. All plots should be marketed through recognised channels for a period of 12 consecutive calendar months and at the prevailing market value. If open market plot(s) remain unsold after the initial 12 months, they will revert to the site developer for their own build out. A marketing and pricing strategy should be submitted as part of the planning application submission for approval.
- 3. The site planning approval will include conditions requiring the serviced plots to be completed within 3 years of a self-builder purchasing a plot and prevent the self-builder residing on the site in temporary accommodation during the build.
- 4. Where the number of serviced plots exceeds 5 units, the location and phasing of the plots should be broken up into smaller groups and offered for sale at differing times, prior agreed with the Council, in accordance with the development overall phasing strategy.
- 5. The maximum number of serviced plots to be provided on any site required by this policy, is restricted to 10 plots to avoid over-supply within any development or area.

This policy is not applicable in the redevelopment of upper-floor accommodation within urban areas.

Should this policy render any site unviable, the developer can submit an open book viability assessment as part of the planning application submission. Where the viability assessment following independent review by the Council (the cost of which is to be borne by the applicant), confirms the provision of serviced plots in compliance with this policy is not viable, the number of plots required can be varied accordingly. Where exemptions are justified on viability grounds, the minimum number of plots necessary will be exempted from the requirements.

Policy 11: Growing Settlements

A development proposal that is contained within, rounds off or consolidates a Growing Settlement listed in Tier 5 of Settlement Hierarchy will be assessed against the extent to which it:

- takes account of the Placemaking Priorities identified for the individual Growing Settlement;
- is likely to help sustain, enhance or add to facilities with proposals being located within active travel distance of any facility present;
- is compatible in terms of use, spacing, character and density with development within that settlement and demonstrate high quality design;
- can utilise spare capacity in the infrastructure network (education, roads, other transport, water, sewerage etc.) or new/improved infrastructure can be provided in a cost efficient manner, taking into account the Council's requirement for connection to the public sewer other than in exceptional circumstances;
- avoid a net loss of amenity or recreational areas significant to the local community; and,
- would not result in adverse impact on any other locally important natural or cultural heritage feature, important public viewpoint/vista or open space.

Proposals which demonstrate overall conformity with the above criteria will be in accordance with this policy.

Policy 12: Accessible and Adaptable Homes

In order to provide resource efficiencies and allow for residents to adapt and live in their homes all their life, new housing must be designed and constructed in a way that enables them to be adapted to meet the changing needs of their occupants over their lifetime.

The Council therefore requires, 5% of dwellings to have a "wheelchair liveable" ground floor on sites of 50 or more residential units. If evidence at the time of a planning application indicates a low level of need then this element of the policy will be applied flexibly.

The Council will only consider exemptions to these requirements where the applicant can provide evidence to robustly demonstrate that any of the following specific circumstances apply:

- 1. It is not practically achievable given the physical characteristics of the site;
- 2. It would significantly harm the financial viability of the scheme;
- 3. Site specific factors mean that step-free access to the dwelling cannot be achieved;
- 4. The dwellings are located on the first floor or above of a non-lift serviced multi-storey Development.

In terms of the requirements for "wheelchair liveable" ground floors the following criteria from the <u>Housing for</u> Varying Needs Guidance

https://webarchive.nationalarchives.gov.uk/20131205120926uo_/http://www.archive2.official-documents.co.uk/document/deps/cs/HousingOutput/content/index.html will apply:

- 1. Access ramps should have a minimum width of 1200mm and the entrance must be step free with a level platform of at least 1500 x 1500mm at the accessible entrance door, clear of any door swing. (7.5.6 and 7.5.7).
- 2. A secure storage space of at least 1200 x 800mm for electrically powered scooters or outdoor chairs storage, equipped with a power socket. This may be external as part of a garage, carport or extended porch, or it may be internal as part of a utility area or store (7.14).
- 3. Ground floor hallways to be at least 1200mm wide, but a width of 1000mm is adequate for lengths of up to 900mm, provided there is no door opening at a right angle to the direction of the passage (10.2.3).
- 4. Ground floor doors to the principle rooms to have a clear opening width of 870mm, with door ironmongery at a height between 750mm and 1050mm from the floor. 10.5.7 and 10.5.9).
- 5. A ground floor bedroom with built-in clothes hanging space and shelved clothes storage. The space should have a minimum clear depth of 600mm and a hanging rail that can be set at a height of 1400-1500mm from the floor (11.4.8).
- 6. Ground floor bathroom provided which permits for someone in a wheelchair to turn through 180degrees, i.e. a circular area of 1500mm diameter (see diagram at 2.5.1), without being impeded by the door (14.9.2). The position of the WC should allow frontal or side transfer with a clear space of at least 750mm on one side (14.11.1) and wash basin should be positioned with its centre line at least 500mm from any wall (14.12.1).
- 7. Living room windows, and bedroom windows where privacy is not affected, should have a sill height no greater than 600mm from the floor, which allows a seated person to see the view outside. Glazing bars or transoms should not be positioned between 600mm and 1500mm from floor level to give an unobstructed view (16.2.1).

Should this policy render any site unviable, the developer can submit an open book viability assessment as part of the planning application submission. Where the viability assessment following independent review by the Council (the cost of which is to be borne by the applicant), confirms the provision of serviced plots in compliance with this policy is not viable, the number of plots required can be varied accordingly. Where exemptions are justified on viability or practicality grounds, the minimum number of units necessary will be exempted from the requirements.

Policy 13: Transport

To receive planning permission, development proposals must be able to demonstrate that walking, wheeling, cycling and public transport are at least as, or more, competitive travel options for people using the development, than travelling by private car. The methodology that applicants must follow to demonstrate compliance with this policy requirement is set out in Appendix X.

Travel Plans must support any development proposal of 10 or more homes or more than 500 m² retail, office, business or industrial development. This must demonstrate how the proposal will support a transition to sustainable transport. Any other development that the Council considers likely to have significant trip-generating impacts will also require to be supported by a Travel Plan. The Travel Plan must include the following information to comply with this policy:

- a. Clear and measurable targets and objectives to deliver sustainable transport for that development.
- b. What range of measures will be implemented to mitigate the impacts of development that will deliver sustainable transport.
- c. What monitoring and reporting framework will be used to quantify the effectiveness of measures implemented, and when this will take place and be reported to the Council.
- d. How the existing transport context has determined the measures considered most effective to deliver sustainable transport.
- e. What mitigation will be implemented if such measures are found to be ineffective through monitoring, and how these measures will be monitored and reported to the Council.

Developer contributions will be secured to mitigate the impacts of development to support the transition to sustainable transport. These contributions are set out in the Council's Delivery Programme, and are referred to in the Developer Requirements for sites and in the Placemaking Priorities for settlements:

- f. Where an active travel or public transport priority scheme is identified in the Plan, financial contributions towards their delivery will be sought from development proposals within the settlement, or defined catchment, on a per home or floorspace equivalent basis.
- g. Where no specific intervention is required, a standard contribution per house or floorspace equivalent will be sought towards improving active travel and public transport infrastructure in the settlement or catchment area.